#### HARYANA DISTRICT GAZETTEEERS

-----

### REPRINT OF AMBALA DISTRICT GAZETTEER, 1923-24



# GAZETTEERS ORGANISATION REVENUE DEPARTMENT HARYANA CHANDIGARH (INDIA)

1998

The Gazetteer was published in 1925 during British regime.

1st Reprint: December, 1998

#### © GOVERNMENT OF HARYANA

Price Rs.

Available from:

The Controller, Printing and Stationery, Haryana, Chandigarh (India).

**Printed By**:

Controller of Printing and Stationery, Government of Haryana, Chandigarh.

#### PREFACE TO REPRINTED EDITION

The District Gazetteer is a miniature encyclopaedia and a good guide. It describes all important aspects and features of the district; historical, physical, social, economic and cultural. Officials and other persons desirous of acquainting themselves with the salient features of the district would find a study of the Gazetteer rewarding. It is of immense use for research scholars.

The old gazetteers of the State published in the British regime contained very valuable information, which was not wholly reproduced in the revised volume. These gazetteers have gone out of stock and are not easily available. There is a demand for these volumes by research scholars and educationists. As such, the scheme of reprinting of old gazetteers was taken on the initiative of the Hon'ble Chief Minister of Haryana.

The Ambala District Gazetteer of 1923-24 was compiled and published under the authority of Punjab Govt. The author mainly based its drafting on the assessment and final reports of the Settlement Officers.

The Volume is the reprinted edition of the Ambala District Gazetteer of 1923-24. This is the ninth in the series of reprinted gazetteers of Haryana. Every care has been taken in maintaining the complete originality of the old gazetteer while reprinting. I extend my appreciation to Sh. A.K. Jain, Editor, Gazetteers and Sh. J.S. Nayyar, Assistant, who have handled the work with efficiency and care in the reprinting of this volume.

I am very thankful to the Controller, Printing and Stationery, Haryana and his staff in the press for expeditiously completing the work of reprinting.

December, 1998

Jeet Ram Ranga Joint State Editor (Gazetteers)

#### PUNJAB DISTRICT GAZETTEERS

#### **VOLUME VII**

#### **PART A**

### AMBALA DISTRICT

1923-24

WITH MAPS

COMPILED AND PUBLISHED UNDER THE AUTHORITY OF THE PUNJAB GOVERNMENT



# Lahore Printed by the Superintendent Government Printing, Punjab 1925

#### Revised list of Agents for the sale of Punjab Government Publications.

#### IN THE UNITED KINGDOM

CONSTABLE & CO. 10, Orange Street, Leicester Square, London, W.C.

KEGAN PAUL, TRENCH, TRUBNER & CO., Limited 68-74, Carter lane, E. C., and 39, New Oxford Street, London, W.C.

BENARD QUARITCH, 11 Grafton Street, New Bond Street, London, W.

T. FISHER UNWIS, Limited, no. 1, Adelphi Terrace, London, W.C.

P.S. KING & SON, 2 & 4 Great Smith Street, Westminster, London, S.W.

H.S KING & Co., 65 Corahill, and 9, Pal Mall, London.

GEINDLAY & CO., 54, Parliamentary Street, London, S.W.

W. THACKER & CO., 2 Creed Lane, London, E.C.

LUSAG & CO., Great Russell Street, London, W.C.

B.H. BLACKWELL, 50 and 51, Broad Street, Oxford.

DRIGHTON, BELL & CO., Limited, Cambridge.

OLIVER & BOID, Tweeddale Court, Edinburgh.

Messers, AHELDON & WHESLEY, Limited, 2,3 & 4 Arthur Street, New Oxford Street, London, W.C.2.

Messers EAST AND WEST, Limited, 3, Victoria Street, London, S. W. 1

#### ON THE CONTINENT

RENEST LEROUX, 28 Rue Bonaparte Paris, France.

MARTINUS NIJHOFF, The Hague, Holland

OTTO HARRASSOWITE, LEIPAIG.

FRIEDLANDER & SOHAN, BERLIN.

#### IN INDIA

MANAGER, Civil and Military Gazette Press, Lahore.

RAI SAHIB M. GULAB SINGH & SONS Mufid-i-Am Press, Lahore

RAMA KRISHNA & SONS, Booksellers and News Agents, Anarkali

Street, Lahore.

MANAGER, Punjab Religious Book Society, Anarkali Street, Lahore.

SECRETARY, Punjab Religious Book Society, Anarkali Street Lahore.

MANAGER, Rose Bazar Steam Press, Amritsar.

THE MANAGER, Imperial Book Depot Delhi

THACKER SPINK & Co. SPINK & Co. Simla

THACKER, SPINK & Co. Calcutta.

W. NEWMAN & Co. Ltd., Calcutta.

D.B. TARAPOREVALA, SONS & Co., Bombay

HIGHGINBOTHAMS, Limited, Madras

#### PREFACE.

THE first edition of the Ambala District Gazetteer, published in 1885, was prepared mainly from a draft Gazetteer compiled between 1870 and 1874 by Mr.,F.Cunningham, Barrister-at-Law, which again was largely based upon the Settlement Reports of the district by Messrs. Wynyard and Melvill, written about 1855.

A revised settlement of the district was begun in 1882 and 1883 and finished in 1889. The Assessment and Final Reports of the Settlement Officers, Messrs. Kensington and Douie, supplied the chief material from which a revised edition of the Gazetteer was prepared in 1892-93, Information on the subjects noticed in Chapter III, Section B (Social and Religious Life), Section C (Tribes and Castes), and Chapter IV, Section A (Agriculture), was very incomplete. The 1892-93 Gazetteer was supplemented by the **1912** volume of Statistical Tables which contained the results of the 1911 census.

Territorial changes that have taken place since **1893** have been the transfer of Pipli Tahsil to the Karnal District (incorporated with Tahsil Thanesar in October 1897), and the addition from Simla of Kalka-cum-Kurari (1899), Kasauli (1899) and Sanawar (in July **1916).** 

The railway from Ambala to Kalka was opened in **1891** (now East Indian main line) and the Kalka- Simla Line in **1903**.

The Editor.

### TABLE OF CONTENTS.

			PAGE.	
CHAPTER I.—THE DISTRICT			1	
SECTION A.—Descriptive	•••		ib.	
SECTION B.—History			19	
SECTION C—- The People			33	
CHAPTER II.—ECONOMIC			78	
SECTION A.—Agriculture, A. Live Stock.	rboricultur	e and	ib.	
SECTION B.—Rents, Tenants a	nd Wages	•••	94	
SECHON CCommerce, Ma Industries,	nufacture	and	97	
SECTION D.—Communications			100	
CHAPTER 111.—ADMINISTRATION	ON		103	
SECTION A.—Administration a	nd Division	ns	ib.	
SECTION B.—Criminal and Civil Justice				
SECTION C.—Revenue Administration				
SECTION D.—Miscellaneous Revenue				
SECTION E.—Local and Munici	ipal Govern	nment	ib.	
SECTION F.—Public Works			115	
SECTION G.—Police and Jails			116	
SECTION H.—Army			118	
SECTION I.—Education			119	
SUCTION J.—Medical			125	
SECTION K.—Miscellaneous	•••		127	
CHAPTER IV DI ACES OF INTE	DECT		130	

#### **CHAPTER I.**

#### THE DISTRICT.

#### SECTION A. —DESCRIPTIVE.

The Ambala district is the most northerly of the five District in the plains which, with the small district of descriptive Simla Descriptive. in the hills, make up the Ambala division. Ambala was till 1886 the headquarters of a separate division containing the Ludhiana, Ambala and Simla districts. In 1886 the Ambala Division was abolished, and the district was then incorporated With the Delhi division. By the Royal Proclamation at the 1911 Coronation Darbar, Delhi was made the capital of India, And Ambala once more became the headquarters of a division

The present Ambala district has an area of 1,867 square miles and extends along the Siwalik range from the River Jamna to the River Sutlej, with the Ambala tahsil farther away from the hills. There are two divisions almost entirely separated from each other, large block east of the Ghaggar River which possesses affinities with Hindustan and a smaller block west of the Ghaggar which is more akin to the Punjab proper. The first tract is composed of the Ambala, Naraingarh and Jagadhri tahsils and the second of the Rupar and Kharar tahsils forming the Rupar sub-division of Ambala district.

The district boundary on the east is the Jamna, separating the Jagadhri tahsil from the Saharanpur district of the united Provinces. On the south the Ambala and Jagadhri tahsils adjoin the Thanesar tahsil of Karnal. On the west the border is throughout Native State territory, principally belonging to Patiala, except in the extreme north-west where the district touches Ludhiana. Erom that point the Sutlej divides the Rupar tahsil along a frontage of 26 miles from the Garh-shankar and Una tahsils of Hoshiarpur, and the remaining north-eastern border line of 80 miles from the Sutlej to the Jamna is again all native state territory owned by Nalagarh, Patiala, kalsia, and Nahan. In addition there are small scattered blocks of Patiala or Kalsia villages within the limits of the 'Ambala and Jagadhri tahsils, while in many places Native territory cuts in between sections of the district in a very inconvenient way. For a Punjab district it is not well arranged purposes, having taken its present form more from the administrative force of circumstances than from any attempt to construct a district suitable in itself. Its greatest length from north-west to south-east is eighty miles, and its

#### CHAPTER I, A.

Boundaries and dimensions

2

#### CHAPTER,1 A.

breadth at the widest part forty-eight miles, and being intersected or bounded by Native States in all directions it can never be an easily administered charge.

#### **Descriptive**

Boundaries and dimensions

As originally constituted in 1847 Ambala contained five tahsils. A sixth. (Pipli) was added in 1862 on the breaking up of the old Thanesar district, but was retransferred to the present Karnal district in October 1897. The tahsils are subdivided into *parganas* as follows: — Ambala, into Ambala and Mulana; Jagadhri, into Jagadhri, Mustafabad, and Khiz-rabad; Rupar, into Rupar and Morinda; Kharar, into Kharar and Mubarikpur; Naraingarh, into Naraingarh, Sadhaura and Kotaha.

Leading statistics regarding the district and the several tahsil into which it is divided are given in the separate statistical volume. The district contains three towns of more than 10,000 souls as follows: —Ambala City, 25,908; Ambala Cantonment, 54,223; Jagadhri, 12,045. The administrative headquarters are situated at Ambala City on the North-Western and East Indian Railways, and at about the centre of the district as regards accessibility.

Tahsil.	Total area In square Miles	Area culti vated in square miles.	Number Of Villages.	Remarks.
Rupar Kharar Ambala Naraingarh Jagadhri	 288 371 369 435 404	187 237 262 210 253	386 396 306 326 386	
Total	1,867	1,149	1,801	*Including Kalesar Forest.

Physical feature

The district is usually described as submontane, and the Description is correct, enough as regards the Rupar, Kharar, Naraingarh and Jagadhri tahsils; these all adjoin the Siwalik range and parts include a considerable area of hilly country. The soil in these tahsils is generally speaking good alluvial loam, similar in character to, though not so rich as, the soil in the corresponding tahsils of the Hoshiarpur district across the Sutlej on the north, while as in Hoshiarpur much damage

is done to these richer tracts by the sand torrents which pour down from the hills at frequent intervals throughout the 80 Miles course of the Siwalik range from the Sutlej to the Jamna. A large part of Ambala, and some scattered blocks of villages in Naraingarh, and Jagadhri are much poorer in quality. The hilly tracts are generally devoid of vegetation other than; rough scrub, and the low bleak hills are little used except as grazing grounds for the Gujar population by whom they There are, however, comparatively valuable tracts of mountainous and forest country at Kalesar and Morni. The Kalesar area of 19 square miles In the eastern corner of the Jagadhri tahsil is separately demarcated as Government land under the Forest Department, growing sal timber well, and a fuller description of this small forest is given in Chapter 11. The Morni ilaka of the Kotaha. Pargan in the Naraingarh tahsil covers931.square miles, in which forest rights were granted to the jagirdar, known as the Mir of Kotaha, by a sanad issued from the Governor-General in -1816 on the conclusion of the Gurkha War. This Morni tract includes about 25 square miles of low hills in the Siwalik formation, and forming the connec-ting link between the Himalayas and the plainsThe remaining area is made up of two ridges of much higher hills, running throughout the tract from northwest to south-east, with numerous spurs branching out in all directions. These higher hills are known as the. Morni (average elevation about 3,500 feet) and Tipra (average elevation about 4,500 feet) ranges, and in" conformation and character they belong to the outer, ranges of the true Himalayas. They are separated—by-.the valley -of the -river. Ghaggar. The highest point in the tract 'is the Karoh peak of 4,919 feet on Nahan border, and the whole ilaka differs .completely—from the. Rest of the district both' in its physical features, its history and the races of-its Inhabitants.

Immediately below the hills there is a strip of undulating or broken ground varying greatly in extent in different tahsils, and the rest of the district is an almost level plain sloping very slightly to the south-west, broken at short intervals by the beds of the mountain torrents, which form the most characteristic feature in the physical aspect of the country. Broadly speaking there is no well-recognised distinction of the plains portions otherwise than in accordance with the greater or less proportion of good alluvial soil and hard unworkable clay land. In the richer parts covering the north and centre of the district the aspect of the country is pleasing, for a highly cultivated district it is well-wooded with fine mango groves in all the large villages, while in clear weather the Himalayan background makes a refreshing break in the monotony of the scene. Towards the south, however, there are comparatively desolate looking tracts of much poorer country, mostly hard clay. The depth to water below the, surface of the soil is very -great.

CHAPTER 1,A.

Descriptive
Physical features

CHAPTER 1,A.
Descriptive
Physical features

Often 100 feet or more, just the hills. Elsewhere it, varies generally from 30 to 60 feet but the water supply is usually very capricious and inadequate. As a whole the. District is essentially dependent on rain for its crops, and the total area irrigated from all sources is insignificant. In. Jagadhri 4 percent, of the cultivated area is classed as irrigated, in Ambala 1, in Kharar 8, in Rupar 16 and in Naraingarh 2. Good wells are common only in the Dhaia tract of the Rupar tahsil and in a small! Corresponding tract in Kharar known as the Charsa circle. Elsewhere the well irrigation, Such as it is, is mostly from very, small masonry or temporary kacha wells and is used for the small plots of garden cultivation in the hands of Malis or Sainis, usually occupancy tenants, The remaining irrigation includes a little from the "Western Jamna Canal in Jagadhri, some occasional irrigation from kacha tanks, 7,400 acres irrigated by kuls or ducts from the Ghaggar in the Neli circle of the Kharar tahsil, with about 1,800 acres similarly irrigated by kuls in the plains portion and 615 acres in the Morni hill portion of the Naraingarh tahsil... Opium is prohibited, tobacco has greatly decreased since 1887 and the profits now to be made from ordinary barani cultivation have resulted in a contraction of irrigated husbandry on homestead lands; in general the country is not adapted for irrigating wells owing to thegreat uncertainty of the sub- soil water-supply. The kul irrigation of Kharar and Naraingarh is valuable, especially for rice and sugarcane crops, but the effect of the irrigation is almost always to make the villages of the tract very unhealthy. This is more particularly the case where the water supply is taken from the Ghaggar, whether in the plains as in Kharar or in the. hills as in Naraingarh.

The general character of the hill streams, which have already been alluded to as a prominent feature of the district, is that of broad sandy courses, scarcely below the surface of the country, and varying in breadth from a hundred yards to up- wards of a mile, dry during the great part of the year, but pouring down a formidable body of water in rainy\* weather. This character they 'maintain for a distance of some twenty miles below the hills. They then gradually tame down into sluggish docile streams, with well-defined clay banks, and a volume, which is much diminished by absorption in the sand. Eventually all, or almost all, the streams that leave the hills between the Sutlej and the Jamna unite in the Ghaggar. This from the commencement is the most important of them all, and is the only one, which contains a flow of water throughout the year. - Passing the confines of the district, it flows on through Patiala and Sirsa, and finally loses itself in the sands of Rajputana. The other streams are generally dry for the greater part of the year, and are difficult to cross only for a short time after heavy rain in the hills. The tendency of all these torrents is gradually to silt up the centre of the bed, causing the flood

water to spill on one side or the other till the stream widens its course by cutting away the banks, or carves for itself an entirely new channel through alluvial land. The construction of the railway embankment across the drainage line of the country increased the risk of serious floods in the rainy season, but this has been alleviated by the provision of wider culverts.

In the early nineties, under the direction of Mr. C. E. Gladstone, Deputy Commissioner, much good was done by getting the villagers to plant out the sandy wastes along the present or former beds of the streams with trees and grass, with the double object of reclaiming waste land and protecting cultivated areas from erosion. Sarkdna grass (Saccharum sara or ciriale) and kdhi (Saccharum spnntaneum) are invaluable for this purpose, and many thousands of acres were reclaimed in •this way. The grasses are valuable in themselves for thatch- ing, rope-making and other numerous village purposes, but their principal use is that they bind the soil and prevent the extension of damage by sand, while they require little to encour-age their growth beyond combined efforts on the part of the villagers and simple measures for protection from the inroads of cattle. Omitting minor streams, the most important of the torrents are the Sirsa, Budki and Sugh in Rupar; the Siswan, Jainta Devi, Patiala naddi, Sukhna and Ghaggar in Kharar, the Tangri, Run, Begna and Markanda in Ambala and Naraingarh; and the Chautang, Sarusti, Som and Boli in. Jagadhri

The hill torrents in years gone by used to bring down, and deposit fertilising silt, but owing to the progressive denudation of the Siwalik hills, which is now almost complete, they are at the present day nothing but an unmitigated pest. as far as Ambala is concerned. They unload vast cargoes of sand and stones over the countryside and spread destruction far and wide. I append brief descriptions of the principal streams and torrents.

The Ghaggar rises in the territory of Nahan and, passing .through Morni, leaves the hills by the Chandigarh gorge. Thence it passes on into Patiala territory, but again touches—the border of the district a short distance to the west of the—city of Ambala. Near Mani Majra it is largely used to irrigate the Kharar Neli circle, the water being drawn off by—means of artificial cuts or huh. The bed is covered with—large boulders for a few miles below the hills, but soon becomes a wide tract of sand. The upper portion of the course contains. water throughout the year a foot deep in summer, but reaching six feet or more in the rains, and when in flood, the current—is very dangerous to cross. The Ambala and Simla road crosses it by a ford about halfway between Kalka and Ambala, and the mails were,—during the rains, carried over on elephants,

#### CHAPTER, 1.A

#### **Descriptive**

Hill Streams

The Ghaggar.

6

till a fine railway bridge was constructed for the Delhi-Kalka Railway. CHAPTER I. A. Near Descriptive Ambala again large bridges have been constructed for the Grand

> Trunk Road and the North-Western Railway, and shortly below these the stream branches The Ghaggar off into Patiala territory on the west.

The Markanda The Markanda, rising in the Siwaliks near Nahan, is the second largest streamin the district. In the first twenty miles of its course in the plains it is joined by two other torrents. The first, which rises in the hills to the north of Sadhaura, bears the significant name of "Sadadeni" or " the constant plague." The second, which unites with the Markanda In this locality near Mulana the lower down, is called the Begna. stream has changed its course since 1887. In the rainy season floods come down the Markanda with extraordinary suddenness and violence, and men and cattle are sometimes caught and carried away when crossing the bed. The waters spread over the face of the country leaving, where the flow is slow, silt, and, where it is swift, sand. The fortunes of villages, especially; of those along the lower part of the river, are fluctuating. Much sand is often deposited and the strong west winds of March blow it over the land which has escaped.

The Tangri

The Tangri. is a large and very destructive stream rising In the Morni hills. It runs close to Ambala Cantonment, and has at different times caused much trouble from its tendency to spill over into new channels. The whole trouble is due to its catchment area Being in such a. shocking state of denudation. Expensive protection works have been constructed at Khera in Naraingarli and again a few miles north of Cantonments. A large branch used to flow between the City and Cantonments, but the drainage is now confined to the eastern channel., and the water-supply for Cantonments is derived from a series of wells constructed on its banks. Below 'Ambala it is crossed by a large railway bridge, and then joins a fresh channel, known as the Umla. A road bridge at Shah-pur is just being constructed (1920).

The Sarusti

The Sarusti, the ancient Saraswati, is famous in the annals of early Brahminical history as the most sacred, river in India, after the Ganges. It does not rise in the hills, but begins in a large depression at Kalawar in the north of the Mustafabad pargana of Jagadhri. For the first 20 miles of its course it is utterly insignificant, its channel being frequently only marked by a shallow depression on the surface of the ground, and being often lost entirely. It is only after the Chautang joins it at Bhaini that it acquires a continuous channel and is worthy of being called a stream.

Must has been written as to the desiccation of the Sarsuti, which is represented in ancient times to have been an important river. The phenomenon, however, seems amply explained by the supposition that anciently the Ghaggar was considered an affluent of the Sarusti, instead of the Sarusti of

the Ghaggar, and that when ancient writers speak of the Sarusti, they include under that name the united Ghaggar and Sarusti. If the possibility of this be granted, the failure in the water-supply is easily accounted for by the greater volume of water of now drawn off for irrigation, and by the silting up of the river beds caused by the dams employed south of Ambaia to divert the water over the fields. It is impossible to suppose that the supply of water in the sources has permanently decreased/ this varies from year to year with the rainfall, and there is no reason for supposing that the rainfall is less now than it used to be. There is no mystery about the matter. The Ghaggar, it must be remembered, would, if it and its tributaries were left to themselves, receive the whole drainage of the lower Himalayas between the Jamna and the Sutlej, and this is quite sufficient to provide water during the rains for a considerable river. At the present time, in parts of the courses of the various streams, every village has dams, which, however small individually, carry off in the aggregate an enormous volume of water, quite sufficient to affect the lower parts of the stream. Nor is this the only result of the system of damming back the water for purposes of irrigation. Not only is water drawn off, but the flow of the water, which escapes is impeded. This leads to increased absorption in the soil, and increased deposit of silt. And thus, year-by-year, the power of the sweep away obstacles becomes less, while the obstacles themselves become more formidable. In the Ambaia 'district the bed of the Sarusti is for the most part well defined, but expands, here and there, into a broad belt of sand. It never contains more than two feet of water, and is dry for eight months in the year, water remaining only in occasional parts or in spots where it is dammed up to provide bathing places for pilgrims. General Cunningham, in his Archaeological Report for 1863-64, gives the following account of the river.

The Sarasuti, in Sanskrit Soraswati, is too well known to require more than a mere notice. Its name is derived from Saras, a 'lake or pool,' and, vati, like,' meaning the 'river of lakes or pools,' a character which it still bears, as it partially dries up early in the year, and becomes a mere succession of pools without any visible stream. The Brahmans have cleverly taken advantage of these pools, to each of which they have attached a legend with its accompanying shrine. Thus, along the bank of the Sarasuti to the north of Thanesar, from Ratan 'Jaksh on the east to Aujas Ghat on the west, ' a distance of only five miles, there are no less than 34 shrines, or seven shrines in one mile, or a shrine at every 250 yards. Of these the most celebrated is the Kula Prdchin, or Gangatirath in which the Ganges herself is saia to have bathed to get rid of the load of sin with which the people had defiled her waters. Another famous place is the Sthanutirath where Vena Raja dedicated a shrine to Siva, under the name of Sthanu. According to the legend, the leprous Baja Ben, whose name I have found as widely diffused as those of the Pandus themselves, while traveling in a doli was set down by a the" bearers on the bank of the Saraswati. A dog crossed the river and stopped near the doli to shake himself when some water was

CHAPTER 1, **Descriptive.** The Sarusti

#### **PUNJAB GAZETTEER,**

#### **CHAP.1—THE DISTRICT**

CHAPTER 1, A.

Descriptive.

The Sarusti

The Sutlei

The Sirhind Canal

sprinkled on the Raja, who was astonished on seeing that each spot thus wetted immediately became whole. He at once plunged into the stream and came out entirely cleansed from his leprosy. These two legends are alone sufficient to account for the deeply-rooted belief of the people in the purifying quality of the waters of the Saraswati. -Some places refer to the destruction of the Kshatriyas by Parasu Rama, and other spots are dedicated to the story of the Pandus, such as *Kshirihi—vdsa* and *Asthipur*. In the first of these places the water of the river was changed to milk (*kshira*) for the use of the wearied *Pdndus*, and in the other their bones (*asthi*) were collected together in a heap. In A.D. 634 these bones were shown to the Chinese pilgrim, Hwen Thsang, who records that they were of very large size. All my enquiries for them were fruitless, but the site of *Asthipur* is still pointed out in the plain to the west of the city towards Aujas Ghat."

The Hindu tradition attached to the disappearance of the river in the sand is as follows: —Sarassuti was the daughter of Mahadeo; but her father one day, in a fit of drunkenness, approached her with intent to violate her modesty. She fled, and in her flight, whenever she saw her pursuer gaining, she dived under ground, re-emerging a few miles further on. The river sprang up in her track, and where she disappeared in order to commemorate her exploit there the river also to this day dives under ground.

The two great rivers of the district, the Sutlei on the north- west and the Jamna on the east, are utilized for the Sirhind Western Jamna Canal systems, the head works of the for-mer being at Rupar and of the latter at Tajawala in the Jaga-dhri tahsil. The Sutlej is the border of the district for 26 miles, starting from near Kiratpur, where it leaves the Una valley of the Hoshiarpur district. From Kiratpur to Rupar, some 14 miles, it is a broad strong stream from 8 to 10 feet deep in the winter.: At Rupar the water is entirely diverted during the cold season into the Sirhind Canal channel. With the melting of the snows in the hills the water rises in May and 'June, and during the rains the river is in flood. Its action is capricious, the deep stream running sometimes on the east, sometimes on the west of a huge, dreary waste-of sand and jungle land. At Rupar the deodar logs floated from the pass into the canal and are taken out at the Rampur depot near Doraha Railway Station (North-Western Railway).

The Sirhind Canal system commands an area of over 8,000 square miles in British and State territory. There is no irrigation from the Canal in the Ambala district, but the large works involved in the construction of so much of the Canal as runs through the Rupar tahsil require some notice. The head works are about a mile from Rupar where the Sutlej passes through' the Siwalik Hills, and consist of a weir 2,400 feet long with a crest 6 feet above the normal bed of the river and an arrangement of movable shutters which when erect command the whole mass of water in the river. Over the last 330 feet of the weir on the Rupar side a large masonry bridge has been constructed with under-sluices consisting of 12 openings, each 20 feet

AMBALA DISTRICT.]

#### CHAP. I. —THE DISTRICT.

machinery. Width. fitted up-to-date The with the most draw caused by these openings and the provision of a divide wall the deep channel being in front of the canal regulator. 'Adjoining and at right angles to the under-sluices is the regu- lating bridge. Its function is by the opening or closing of its gates so to regulate the amount of water that the quantity actually required and no more shall at any moment be passed into the canal. A lock channel is placed 550 feet upstream of the regulator, forming the navigation entrance from the river. After leaving the river the next work of importance is the Budki super-passage, which carries the combined streams of the Sugh and Budki torrents across the canal. The aggregate catchment area of these two torrents is 8G square miles, and, their combined maximum discharge, when in flood, 65,000 •cubic feet a second. The super-passage is 395 feet wide between the parapets, which are 14 feet high. The water in flood is about 12-1 feet deep on the floor of the aqueduct, the cost of which was. nearly Rs. 7 lakhs excluding cost of torrent training works. A long diversion cut leads the Sugh into the Budki above the super-passage, and there are training works for about three miles both above and below the super-passage.

In the 7th mile another super-passage carries the Siswan torrent over the canal. It is a similar but smaller work than that above described; its cost (with training works) was nine lakhs. It is designed to pass 20,000 cubic feet per second, and is 250 feet wide between parapets, which are 10 feet high. Unusual difficulties were met with in laying the foundations of this work, and its construction was laborious and expensive. In the 11th mile a large syphon passes drainage under the canal, and in the 12th mile near Chamkaur there is a regulating bridge and escape head. Any water in the canal which is in excess of requirements can here be returned to the Sutlej but owing to the recession of the river the Chamkaur Escape has become inefficient and is now very little used. Shortly after passing the 13th milestone, the last of the cross drainages is met with, and the waters of a comparatively small nallah are passed under the canal by a syphon. The remaining drainages from the high land are ponded by the canal spoil, and arrangements have been made by which surplus water from these reservoirs can be passed into the canal. From this point onwards, the works presented no particular difficulties in construction as the bed of the canal is above the spring level.

The Works on the main line are constructed of sandstone obtained from a quarry near Nalagarh, and the mortar was manufactured of bricks from the ruins of Sirhind and lime from kankar quarries at Patarheri, a village a few miles from Rupar. A railway line 54 miles long was constructed from Doraha to the Nalagarh quarries to carry material, but the line was taken up shortly after completion of the canal in 1884-85.

#### CHAPTER 1, A.

9

#### Descriptive

The Sirhind Canal.

## CHAPTER 1. A. Descriptive

The Sirhind Canal.

For the repairs of the engines and machinery in use on the Canal, a workshop and foundary were erected near the regulator at Rupar. The whole of the original lock and regulator gates, with their fittings and gear were built in these shops, and work was also done for other canals in the Punjab. The workshop and foundry no longer exist.

At Rupar, too, the experiment of employing convict labour on public works was made on a large scale. Three jails were built capable of holding in all 2,500 men. The prisoners rarely, reached this number, but there were usually from 1,400 1,800 on the works. Their services were of great value their presence ensured the placing of a large body of men on and it also tended to steady the rates of free any urgent work, labour. The jails indeed proved a most valuable asset and tribute materially to the completion of the canal the whole cost of the canal up to its opening in November 1882 was about 407 lakhs of rupees. The canal was opened with great ceremony by the Viceroy (Lord Ripon) in the presence of the Chiefs who had largely contributed to the cost of the undertaking.

The works are built mainly with stone obtained from Nalagarh about 14 miles from Rupar. The weir is divided by cross groynes and piers into The piers carry standards supporting a wife ropeway by which access to the piers and right bank of the river is possible at all times. During the cold weather all the river water is passed down the canal and it is then possible to walk across the river bed below the weir. The under-sluices on the left flank of the weir have a total width of about 300 feet. original sluice gates were replaced in 1916-17 by modern counterbalanced These were designed by Messrs. Ransome and Rapier of Ipswich, gates. They can be raised or lowered in a very short time and give England. adequate control of the river during floods. The canal head regulator by which the supply of water entering the canal is controlled has thirteen gate openings, each 21 feet in width. The left bank of the river is trained for four upstream of the headworks to prevent any deviation from its present Training works on the right bank are unnecessary as the low hills of the Siwalik range form a natural defence. Projects for extension of irrigation with Sutlej river water are now under consideration. These projects will involve the construction of a great storage dam across the river in the gorge at Bhakra, about 40 miles upstream of Rupar. The water so stored during the summer will be available for use during the winter when the ordinary river supply is barely sufficient even for the area irrigated from the present Sirhind Part of the extra available supply will be passed down the present canal for extension of the irrigated area and part will be passed below Rupar weir for canals, which will be taken out from the river some distance below Phillaur. The head-works at Rupar will probably only require some slight

modifications to meet the new conditions the first fourteen miles only of the canal are within the boundary of the Ambala district and no irrigation from it is done in the district.

# CHAPTER 1, .A Descriptive

What is locally known as the Budha Nala begins near Slrhind Canal, the Chamkaur Escape. The Budha Nala is probably one of the old beds of the River Sutlej. It is now a drainage which, beginning near Chamkaur, joins the Sutlej some distance below Phillaur. It crosses under the North-Western Railway near Ludhiana Station. There is generally a small amount of water flowing down it, but its course is much blocked by rushes and weeds which prevent drainage water passing away freely and consequently at times of heavy rainfall large areas of country adjacent to the Nala get badly flooded. In many places no well defined channel but its alignment is indicated by swamps the extent of which vary greatly according to rainfall. There is only a comparatively small area of such swamps within the limits of the Ambala district and these are opposite the 12th, 13th and 14th miles of the canal. It has at times been contended that these swamps have been caused by the canal. but this is not correct, and on plans of the country made before the canal was constructed, the swamps are shown very much as they exist to day. A certain amount of seepage from the canal undoubtedly takes place and the Canal Department has constructed some small seepage drains, which carry some of the water from the swamped areas away to lower parts of the Budha Nala. These drains cannot completely drain the swamps but they give considerable relief in draining water away from large areas, which become flooded after heavy rainfall.

The Sirhind Canal.

The following is a list of ferries and crossings within the limits of the Ambala district: —

		Miles.	Feet.
(1)	Head Regulator at Rupar R. D	0	0
(2)	Rupar Bridge	1	3,500
(3)	Budki super-passage with foo	ot	
	Bridge	4	1,450
(4)	Siswan super-passage with foo	t	
	Bridge	7	1,500
(5)	Bhoji Majra ferry	. 9	1,000
(6)	Chamkaur Regulating bridge	11	3,558
	- ^		

The Jamna emerges from the hills at Kalesar, where the

channel is covered with boulders and the current is swift and strong. But the headworks of the Eastern and Western Jamna Canals at Khara and Tajawala soon divert all the water. In the rains the local drainages are often more than enough to fill the canal, and it sometimes becomes necessary to shut off the river entirely. To the south of Tajawala the main stream.

The Jamna

#### CHAP. I. —THE DISTRICT.

#### CHAPTER 1, A.

Descriptive The Jamna

runs on the border of the Saharanpur and Ambala districts as far as Nawazpur below which and just above the junction of the Som and the Jamna there are two or three Saharanpur villages on this side of the river. at Kanalsi. The Khadir to the north of the The Som joins the Jamna Som is cut up by, several old river-beds. One of these, the Tufanan, has been much enlarged and has done a great deal of mischief. Fortunately all these channels are caught in the Som, and prevented from injuring the southern Khadir. Below the point where the Som joins it the Jamna has a sandy bed. Just above the railway bridge at Lapra, the river is joined by the Buddhi Jamna, and a few miles lower down it leaves the tahsil at Naharpur. Its floods often do serious damage, and the dry lands of the Khadir are river overflows. The drainage channels much superior to those which the of the southern Khadir are petty, and form a striking contrast to the wide sandy boulder-strewn river-beds to the north of the Som.

The Western Jamna Canal.

The head works of the Western Jamna Canal are situated at Tajawala, where a very strong masonry dam has been built across the Between Tajawala and Dadupur the canal follows for the most part an old river-bed, the slope is great, and the current very strong. Dadupur there is a level crossing over the combined Pathrala and Som From Dadupur the canal flows south in an artificial channel to Buria, below which a remarkable spur of the Bangar highlands forces it to make a great curve to the east. During the rest of its course in Jagadhri it hugs the Bangar bank (the old high bank of the Jamna) pretty closely, and flowing south-west passes below the railway bridge at Abdullapur and finally leaves the tahsil at Daurang. The channel below Buria is an old The Jamna flowed below Buria as late as 1760 A.D.. river- bed Ahmad Shah forced the passage of the stream at this point in the teeth' of a Mahratta army. The banks are very | low and some damage is done by water-logging which has increased since 1892, when the Sirsa Branch was opened because I the canal now carries a greater head of water. But the neighbourhood of the canal does more good than harm, for below Buria a strip of land on both banks is kept always moist, and yields valuable crops without artificial irrigation. The use of canal water is practically confined to ten estates of the Khizrabad pargana situated to the north of Dadupur.

The following is a list of the ferries and crossings excluding railway bridges within the limits of the Ambala district: —

- (1) Regulator at Tajawala.
- (2) Ferry boat at Bahadurpur.
- (3) Suspension bridge at Jaidhari.

CHAP. I. —THE DISTRICT.

13

- (4) Regulator at Dadupur.
- (5) Bridge at Buria

CHAPTER I, A

Descriptive.

The Western Jamna Canal.

- (6) Pontoon bridge at Amadalpur.
- (7) Pontoon ferry at Nayagaon.
- (8) Bridge near Fatehgarh on Jagadhri-Saharanpur kacha road.
- (9) Bridge just below railway at Abdullapur on Jagadhri- Saharanpur metalled road.
- (10) Pontoon ferry near Munredi village.
- (11) Pontoon ferry near Damla village.

The normal rainfall may be taken at 32 inches for the year in Ambala, 30 in Kharar, 32½ in Rupar, 43 in Naraingarh, and 37½ in Jagadhri. The district is in this respect well situated and there are comparatively few years in which, the rains fail altogether. The rainfall is however irregular and the variations from year to year are considerable, the crops in the south of the district especially being liable to almost as much damage from moisture and floods as from drought but this is really due to excessive flatness and lack of drainage facilities. The amount of rain required for the spring crops, when once the ground has been saturated sufficiently to admit of sowing, is comparatively small, but the outturn depends largely on the timely fall of the winter rains. Unfortunately, these rains are very capricious, and the rabi crop is in consequence often light. In the district, as a whole, the kharff harvest equals the rabi harvest in importance.

Rainfall.

The climate of Ambala is fairly good, but the changes of temperature are severe. From the middle of April to the end of June hot winds blow strongly from the west but heavy dust storms are rare. During the rains occasional fever is common everywhere, the mortality from, this cause in years of excessive flood being very high indeed. The cold weather comes on suddenly in November or December before the people have recovered their strength after an epidemic of fever, and the result is much further loss of life from pneumonia; the two northern tahsils of Kharar and Rupar are the only parts of the district in which the people are of really robust physique. Mainly owing to the ravages of plague the population of the district declined by nearly one-quarter between 1891 and 1911. About eight per cent, of the total population perished in the terrible influenza epidemic of 1918. Unfortunately years of excessive rainfall generally follow close after years of drought and find the people already weakened by more or less widely spread failure of crops when they are ill prepared to withstand the effects of disease.

Climate

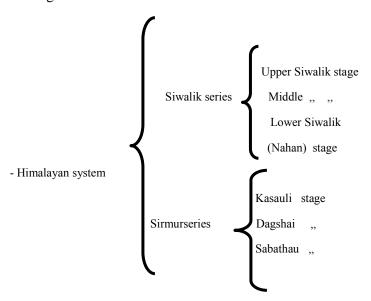
CHAPTER 1, A

14

DISCRIPTIVE.
Geography of the district

The Ambala district passes up from the alluvial plains through the Siwalik system to the Himalayan foot-hills, and Sabathu, Dagshai, and Sirmur (Nahan) are all quite close to the district boundary.

The band of conglomerates, sandstones, and clays, which runs from end to end of the Himalaya along their outer margin is known to geologists as the Sub-Himalayan zone, and rocks of this zone fall into two well-marked sub-divisions, known as the Sirmur and Siwaliks series, respectively: these are again sub-divided as follows: —



The upper and middle Siwalik stages are well exposed in this district in the chain of low hills which runs from the river Jamna to the river Sutlej. The uppermost stage consists of loosely aggregated conglomerates and soft earthy beds which! are underlain by a barely coherent sand rock lying upon a harder but otherwise very similar sandstone. These Siwalik beds yield the bones and teeth of such animals as the elephant, rhinoceros and tiger, but these fossils are of very rare occurrence in this district.

The uppermost stage of the Sirmur series is exposed at Kasauli and consists chiefly of sandstone of a grey or green colour with subordinate beds of clay. The underlying Dagshai stage consists chiefly of grey or purple sandstone with beds of bright red or purple clay. These beds are well exposed and readily recognizable in the road and railway cuttings. The Sabathu stage consists chiefly of shales with bands of impure limestone and sandstone".

Both Siwalik and Sirmur series belong to the tertiary stage. The upper Siwaliks corresponds with the Pliocene of Europe, while, the evidence afforded by fossils enables us to correlate the Sabathu stage with the Eocene and the Kasauli stage with the lower Miocene.

Gold is found in minute quantities among the sand washed down by many of the hill streams, especially those of the Kharar tahsil. There are *kankar* quarries at Patharheri and Patharmajra villages near Rupar, and limestone in the Morni hills. The block *kankar* quarries are a peculiar formation and in one small cluster of villages only. The houses and

Minrals

wells in these villages are built from the large blocks dug up a little below the surface of the soil, and the quarries were largely resorted to while the Sirhind Canal was under construction, though they have not been much used in later years. The limestone of Morni is found in considerable quantities in the beds of hill streams. The only other mineral industry of the district is in and about Mani Majra and Kalka of the Kharar tahsil, where a few stone-masons earn a petty livelihood by the manufacture of millstones for small hand or water mills and of pestles and mortars.

Most of the favourite spots for game have been so much shot over that a good bag can no longer be easily made anywhere within the limits of the district. An occasional tiger and panther are shot in the Kalesar Government forest reserve, and are occasionally to be had in the Morni hills by those who can afford the time and money to beat through a large area of hill jungle. There are a few bears in and about Morni, and a number of hyasenas and wolves in the hills or broken ground just below the Siwaliks. Wild pigs do much damage to crops under the hills and in the riverain tracts but the nature of the ground is against hunting them on horse-back. Of the deer tribe the district contains no fewer than seven different kinds. Sambar, chital and kakar are fairly plentiful in the wilder hilly tracts, especially in Morni. Chikara or ravine deer are occasionally shot in Rupar, and nilgai and parha: are sometimes found along the rivers: herds of the Indian antelope (black buck) are plentiful in parts of the district, especially along the Patiala State border. The small game shooting is generally poor but grey partridges and hares may be picked up in any of the wilder parts of the district. Duck and snipe can be got in the inundated lands along the canals and rivers. There are scarcely any jhils in the district. Lastly, some mention may be made of the pheasant and Jungle fowl shooting to be had in Morni by those who where to go for it and are not too much tied down to time.

There is excellent mahasir fishing at the proper season at Dadupur and Tajawala in Jagadhri and in the Sutlej at Ruper. A great variety of fish are caught with nets both in the rivers—and hill streams, and are brought to market in Ambala Cantonment. The best for eating are the rohu, sewal and chilwa, the last being a tiny little fish caught in great quantities with small meshed nets after a freshet in the Ghaggar. They are very good eating when about the size of white bait or only—a little larger, but like nearly all the common fish of the rivers—they have a strong muddy flavour when full grown.

I append a note on the birds of the district by the well-known ornithologist, Mr. Hugh "Whistler, F.Z.S., of the Indian Police:

# CHAPTER ,1. A. Descriptive Minerals

Wild animals sport.

Fish.

Bird.

<sup>&</sup>quot; It is not often that the authors of a district Gazetteer have so interesting an area to deal with. Ornithologically considered, Ambala district is situated on the boundary line, ill defined as it must

### CHAPTER, 1 .A. Descriptive Birds

necessarily be, between the typical Punjab avifauna (abounding in-desert Palsearctic forms), and the less interesting but more typically Indian avifauna of the United Provinces.

The district is so irregularly shaped that it is difficult to describe in general terms; it may be said however that the country round' Ambala and the portions lying westward of Rupar agree in the main very closely with the typical Central Punjab areas; while on the other hand the Jagadhri tahsil and to a less extent the parts round Chandigarh and Naraingarh betray the nearness of the United Provinces and the last outcrops of the Siwalik Hill confused and blurred by the influence of the Himalayan foot-hills, Add to this the fact that the inclusion of Kasauli within the civil boundaries of Ambala means the inclusion of an area with representatives of the Himalayan zoological sub-region, and it will be seen that the ornithologist attached to the district cadre has a peculiarly interesting area to deal with. This area has not yet been fully investigated and will certainly repay more attention in spite of the fact that naturalists of repute like Colonel Tilter and Captain Beaven were formerly stationed in the Cantonment, and a collection of birds from the neighbourhood made about the middle of last century by Dr. Scott, H.E., I.C.S., is still in existence in the Montrose Museum, Scotland. account of the birds known to occur in the district will be found in the Journal of the Bombay N. H. Society, Volume XXV, and pages 665-681, Volume XXVI. Pages 172—191. This is too long for reproduction here and may be consulted in original by those interested but some slight notice of the more salient characteristics of the bird-life of the district may be attempted.

As regards game birds Ambala is fairly well off. The white-crested Kalij pheasant (Gennaeus albocristatus) and the red jungle fowl (Gallus ferruginous) may be obtained in the low hills about Morni and also at Kalesar and the same jungles are one of the few Punjab localities for the painted sandgrouse (Pterocles fasciatus) and the jungle busli quail (Perdicula asiatics). Peafowl (Pavo cristatus) are found through- out the district and in the above-mentioned hills are wild enough and sufficiently strong on the wing to be worth shooting, while the local villagers appear to have no objection to their being killed. The black partridge (Francolinus vulgaris) and the grey partridge (Francolinu-Francolinus are resident and found throughout the district on suit able ground. The common quail (Comusumix communis) may be expected abundantly on passage. The imperial sandgrouse (Pteroclurus arenarius) is a winter visitor and the common pintail sandgrouse (Pteroclurus exustus), a resident species, are abundant in one or two localities. Various species of ducks and geese, together with full snipe and jack snipe, occur here as elsewhere in the Punjab as winter visitors, and afford good sport wherever suitable water and marshes are to be found.

The resident pigeons of the district are the blue rock dove (Columba intermedia) and the green pigeon (Grocopus chlorogaster), while the eastern stock dove (Columba eversmanni) occurs in flocks in winter.

Space does not allow of a description of all the interesting forms which occur in the district, but the following cannot be omitted:—

The grey hornbill (Lophoceros virostris), a large ungainly grey bird of heavy flight and kite-like call, readily to be identified by the huge bill with its 'casque' is found throughout the district, while its larger and more striking relative the great black and white horn-bill (Anthracocercs albirostris) is only found in hill jungles to the east.

The district is particularly rich in flycatchers (Muscicapidoz). The paradise flycatcher (Terpsiphone paradisi) is beyond doubt the most beautiful bird that occurs. The adult male is pure white, with two long white streamers in the tail set off by the heavy black crest, forms a picture of grace and beauty not easily equalled as it darts about the branches of some shady tree; the interest of the bird is

heightened by a knowledge that this full plumage is only obtained after a gradual evolution taking at least two or three years. There are three other very beautiful flycatchers in the district which all attract attention by the fact that they -waltz and pirouette with widely spread tails and half lifted wings in the lower branches of some mango tree, uttering freely a short but pretty song. These are the two black and white fantail flycatchers (*Rhipidura albifrontata* and *R. albicollis*) and the yellow fantail (*Chelidorkynx hypoxanthum*).

Every mango tope on the Jagadhri side in winter holds a grey\_ headed flycatcher {Culiacapa zeylonsis}, a small bird inconspicuous in itself whose loud harsh call and darting flights soon draw attention to its presence. Approaching nearer the foot-hills in winter about Chandigarh we find the verditer flycatcher (Muscicapa melanopa), a study in brilliant verditer blue, and two smaller species in dark blue and white, the white-browed flycatcher (M. superciliaries) and the slaty blue flycatcher (M. leucomelanurus).

Amongst the many interesting Himalayan birds which descend in winter to the plains the two most striking are to be found on the streams that break out of the hills near Kalka. These are the fork-tail (*Henicurus maculatus*), a black and white bird with a 'St. Andrew's Cross 'across the back and a long widely forked tail which is swayed up and down vertically as the bird moves, and the white-capped redstart (*Chimarrhornis leucocephalus*) whose brilliant chestnut and black plumage with pure white crown cannot fail to catch the most unobservant eye.

Flocks of mini vets (*Pericrocotus brevirostris*) occur commonly -throughout the district in the winter, and the scarlet and black of the males mingled with the yellows and browns of the females form a picture not easily forgotten as the flock passes through the sunlight with the hesitating flight characteristic of the species.

The hot weather brings with it the cuckoos. Most characteristic of all is the hawk-cuckoo or brain fever bird (*Hierococcyx various*) whose crescendo shriek of 'Brain fever—brain-fever 'may be heard by day and night. This is a typical Indian species which is unknown in the greater part of the Punjab where the field is held by the black koel (*Eudynamis honorata*) and his barred mate whose loud shrieks and cries of 'Who are you' lead the Punjabi Anglo-Indian to conclude that it must be the real brain-fever bird, wrongly however as the first bird is so called from its cry. Both species occur equally commonly at Ambala in the summer, and with them the less objectionable pied-crested cuckoo (*Coccystes jocobinus*). The above three cuckoos are all parasitic in their breeding habits, thus differing from two other cuckoos which are residents in the district, namely, the familiar black and chestnut crow-pheasant (*Centropus sinensis*) and the very curious and uncommon sirkeer cuckoo (*Taccocua leschenaulti*).

The Sutlej at Rupar is interesting as being the most northwesterly locality in India for the spur-winged plover (Hoplopterus ven-tralis) which breeds on the sand banks. These sand banks are the breeding place also amongst other species of a curious very highly specialized bird, the scissor bill (Rhunchops albirostris). In the marshes of Chamkaur may be found a curious warbler (Megalurus palustris) which is not known to occur elsewhere in the Punjab.

Finally, mention must be made of the fact that the visitor to Kasauli will see sweeping over the hill sides that famous and most magnificent bird the Lammergaier or bearded vulture (*Gypaetus bar-batus*) which may be easily recognised by the wedge shaped tail and the pale colour of the head which glistens golden in the distance."

Among deadly snakes the *cobra* and *Karait* are by no means uncommon even in Ambala itself, and travellers during the rains would do well to look rather carefully round

### CHAPTER, 1.A. Descriptive

Birds

**Reptiles** 

18

Descriptive.

Reptiles.

**CHAPTER I. A.** the small outlying bungalows of the district when taking up their abode there. The large black scorpion is likely enough to be found under the darri, even if there is nothing worse to be seen. There are plenty of small crocodiles in the Sutlej. They are nearly always harmless and are taken no account of by the inhabitants of villages along the banks. It is often easy to get a shot at a crocodile lying basking in the sun just out of the water, but it takes a very good shot to secure the animal from slipping back into the river even when hit.

Trees.

Trees grow well in all parts of the district, the commonest being the mango (mangifera indica), mulberry, kikar (acacia arabica), and shisham (dalbergia sissu). Good mango groves are common in all tahsil, especially in kharar, and in many villages they are a considerable source of income to the land- owner. The kikar is the most generally useful timber tree throughout the district, the wood being in great demand for household and agricultural implements. The more provident among the villages keep up regular preserves of kikar trees in their waste lands and sell the trees every 15 or 20 years to charcoal contractors. The amount realised is often several hundred rupees, and if the village is poor the money is divided the proprietors according to land revenue shares, but the commoner practice is for the village to combine together and spend the money on repairs to the village well, rest-house or mosque, as the case may be. Where the soil is poor or the proprietors are not good cultivators kikar trees are allowed to grow also all over the cultivated lands notwithstanding the well known fact that the shade of this tree blights the crops beneath it almost more than any other. In the Ambala tahsil especially the *kikar* is almost the only tree, which will grow in the hard clay lands, and its black stems and nearly leafless boughs add to the cheerless appearance of these looking tracts. Mango groves are often encircled by a fringe of jamoa trees, the jamoa being a variety of jaman with1 poorer fruit but better timber. It is an excellent shade tree and has been planted in large numbers on the metalled road Barara Station to Sadhaura There are fine jamoa trees on the from road Rupar to Nalagarh and a splendid avenue of pipals road from Morinda to Kharar. Other comand banvans on the pipal, road-side trees are the siras, dhrek. simhal and mon iasiira. The district is\* about the northernmost limit for the nim tree. The ber is found principally in groves round Ambala city, where it is grown for the sake of the fruit, and in the Rupar tahsil where it supplies the material for the thorn hedges round the sugarcane fields. Dhak jungles exist in the wilder tracts. The flowers yield a yellow dye and the gum exuding from the bark is sold as a drug, while the leaves afford good fodder for buffaloes, and the outer fibres of the roots are used to cover well ropes to protect them from friction. The timber of the dhak. stands long exposure to water without rotting and is therefore specially used for the wooden

CHAP. I. —THE DISTRICT.

19

foundation (nimchak) of wells. The principal value of the tree is however as fuel. It makes excellent firewood, for which there is a large demand in Ambala Cantonments.

CHAPTER, 1.B.
History

Trees.

Besides these more important trees a great variety of others are grown primarily for shade or from religious motives in the vicinity of shrines and village sites. The forests proper of the district in Kalesar and Morni are described in Chapter II. There is also a large tract of densely wooded jungle in the Neli circle of the Kharar tahsil with a small forest of datepalms (Khajur) which are the special feature of that curious tract. The existing trees are of little value either for their timber or fruit, but an attempt was made to introduce a better variety of palm into the tract.

SECTION.B. HISTORY.

Early history

The antiquities and ancient history of Ambala, and especially of the Kurukshetra or battle-field of the Pandvas and Kaurvas and of the numerous traditions connected with it that centre in Thanesar, have been discussed very fully by General Cunningham in his Archaeologicial Survey Reports L 245; II, 212-231; XIV, 72-106. Ambala and its neighbourhood are intimately connected with the earliest dawn of Indian history. The strip of country included between the Saraswati and Drishadvati (the Sarusti and Ghaggar) is a holy land of the Hindu faith, the first permanent home of Aryans in India, and the spot in which their religion took shape. Hence the sanctity, even in modern times, of the waters of the Sarusti ' which attracts worshippers from all parts of India, even from Orissa and remote portions of Bengal. The towns of Thanesar and Pehowa just south of the district are the chief centres of attraction, but its whole bank is lined with, shrines. At Thanesar as many as 100,000 persons have been known, even of late years, to assemble on the occasion of an eclipse; and a tank, filled from the Sarusti, is yearly bathed in by double or treble that number. Nor has subsequent history failed to supply food to keep alive the associations of remote antiquity. Thanesar and its neighbourhood, the Kurukshetra, teem with traditions of the great conflict of the Pandvas and Kaurovas, and this fact, without doubt, has done much to stir up in the Hindu mind a lively desire to visit the sacred spots. The Mahabharta, recording as it does the exploits of these heroes of antiquity, has exercised, and still does exercise, an un-bounded influence over the masses of the people. always in their thoughts, and such religious ideas as they have are 'drawn exclusively from its pages. The scenes therefore whereon the great drama was played out cannot fail to interest and attract them. rules of sanitation have done much to render unpopular the fairs at which pilgrims congregate, and the numbers have of late years undoubtedly fallen off.

### CHAPTER, 1.B. History Early History

Mediaeval period

It is probable, however, that only idle lookers-on will be deterred by such measures, and Thanesar will always continue to be a resort of the faithful from all parts of India.

Of the mediseval period there is but little to record. The capital of the country at this time was the town of Srughna, the site of which General Cunningham has identified with the village of Sugh, situated on the old high bank of the Jamna close to Jagadhri and Buria. Srughna is mentioned by Hwen Thsang, the Chinese pilgrim of the 7th century, as a town 31/2 miles in circuit, the capital of a kingdom and a seat of considerable learning, both Budhistic and Brahminical. He describes the kingdom of Srughna as extending to the mountains on the north, and to the Ganges on the east, with the Yamuna or Jamna flowing through the midst of it. The capital he represents as having been partly in ruins; but General Cunningham thinks that there is evidence in the coins found on the spot show that it was occupied down to the time of the Muhammadan conquest. He thus describes the extent and position of the ruins (Archaeological Survey Report, 1863-64): —

The village of Sugh occupies one of the most remarkable positions that I have seen during the whole course of my researches. It is situated on a projecting triangular spur of high land, and is surrounded on three sides by the bed of the old Jamna, which is now the Western Jamna Canal. On the north and west faces it is further protected by two deep ravines, so that the position is a readymade stronghold, which is covered on all sides, except the west, by natural defences. In shape it is almost triangular, with a large projecting fort or citadel at each of the angles. The site of the north fort is now occupied by the castle and village of Dyalgarh. The village of Amadal-pur stands on the site of the south-east fort, and that of the sout hwest is unoccupied. Each of these forts is 1,500 feet long and 1.000 feet broad, and each face of the triangle which connects them together is upwards of half-a-mile in length, that to the east being 4,000 and those to the north-west and south-west 3,000 feet each. The whole circuit of the position is therefore 22.000 feet, or upwards of 4 miles. which is considerably more than the 3£ miles of Hwen Thsang's measurement. But as the north fort is separated from the main position, by a deep sandy ravine, called the Rohara Nala, it is possible that it may have been unoccupied at the time of the pilgrim's visit. This would reduce the circuit of the position to 19,000 feet or upwards of 31/2 miles, and bring it into accord with the pilgrim's measurement. The small village of Sugh occupied the west side of the position, and the small town of Buria lies immediately to the north of Dyalgarh. The occupied houses, at the time of my visit, were as follows: Mandalpiir 100, Sugh 125, Dyalgarh 150, and Buria 3,500, or altogether 3,875 houses, containing a population of about 20,000 souls.

Of Sugh itself the people have no special traditions, but there is a ruined mound to the north-west of the village, and several foundations made of large bricks inside the village. Between Sugh and Amadalpur there is a square tank called the Surajkund, which is probadly old, but the temple on its bank is a modern one. On the south-east faces the earthen ramparts still form huge mounds on east and crest of the high bank. A line of similar mounds extends north-north-east south-south-west nearly across the middle the position, and towards the east there are several isolated mounds. on none of these could I find any ancient remains, excepting broken

History

Mediaeval period

CHAPTER,1. B.

bricks of size from  $9\frac{1}{2}$  $10^{1/2}$ inches 2 ½ large broad and inches in thickness. These large bricks are unmistakable evidence. of antiquity; but the great number of ancient coins that are found all over the place affords evidence equally certain and much more interesting. The place was said to have been visited only six. weeks before bv Lieutenant Pullan's collector: coin but so plentiful is the yield that I obtained no less than 125 old Hindu coins of all ages, from the small Dilial pieces of the Chohan and Tunar Rajas of Delhi, to the square punch-marked pieces of silver and copper, which are certainly as old as the rise of Budhism, and which were pro bably the common currency of India as early as 1,000 B.C. According to the traditions of the people the city of Mandal or Mandalpur for merly covered an extent of 12 Kos, and included Jagadhri and Chaneti on the west with Buria and Dyalgarh to the north. As Jagadhri lies three miles to the west, it is not possible that the city could ever have extended so far, but we may reasonably admit that the gardens and sum mer houses of the wealthier inhabitants may possibly have extended to that distance. At Chaneti, which lies two miles to the north-west, are found in considerable numbers; but it is now entirely separated from Buria and Dyalgarh by a long space of open country."

There Is but little to record of the district during the period covered by the Mughal Empire. It formed part of the Sirhind Sarkar of the Delhi Province or Subah, and to have been administered principally from Sirh.ind. The Ain-i-Akbari mentions the mahals of Ambala Rupar Kbizrabad, Sadhaura and Mustafabad. Ambala itself was probably founded in the 14th century, but the town was originally nothing more than a cluster of villages and such importance as the place has is of quite recent growth. Tradition does not recall the name of any prominent local administrator under the empire, and the principal relics of Muhammadan rule are a few of the *minars* (brick pillars 24 feet high) marking the old trunk road from Lahore to Delhi. the of the old Western Jamna Canal, and some faint traces of anabortive attempt to irrigate Sirhind from the Sutiej by a small channel through the Rupar tahsil known as the Mirza Kandi Canal. The main fact about the district is that by its geographical position it was destined to feel the effects of every important campaign in Northern India. Hemmed in on one side by the hills and on the other by the great jungle tracts bordering on the Rajputana desert, Ambala was the central spot through or near which every horde of invaders was bound to pass on the way to the battle-ground of India at Panipat, with Delhi as the ultimate goal. Placed in the direct tract of successive invasions the people were ground down till they lost all power of resistance to difficulty, and hence the ease with which the country fell, almost without a blow, into the hands of the Sikhs in 1763. The bitter and comparatively recent experience of the country under Sikh rule has blotted out nearly all recollection of 'Muhammadan times and it is rare in Ambala to hear the word *Turk* used as in the Punjab districts as an anathema marking the survival of ancient hatred of the Mughal rulers.

The following are among the objects of the antiquarian interest relating to the Muhammad an period mentioned for Muhammadan Period

Antiquities

#### CHAP I. THE DISTRICT.

CHAPTER I, B. History Antiquities.

the present Ambala district in the Punjab collection of 1875:—

- (1)Buria, tahsil Jagadhri: the Rang Mahal, an old Muhammadan house built by Shah Jahan, a well built place with massive stone arches. The place is now a ruin, but with the interior tolerbly preserved.
- (2)Sadhaura, tahsil Naraingarh: the tomb of Shah Qumes, built in 1450, with a mosque dating from 1600. The mosque is a curiously built place with three domes of peculiar shape and an inscription in Arabic characters over the gateway.
- (3)Sadhaura: the Sangni mosque built of blocks of grey stone over 400 years ago; a fair specimen, but partly in ruins.
- (4) Sadhaura: two old gateways built of red brick in 1618 according to an inscription on a stone let into one of the arches.

To these may be added the *Kos miliars* along the old Bad Shahi Sarak, the remains of a fine sarai and tank at Kotkachwa (Ambala tahsil), a rock cut well with a dated Persian inscription of the reign of Shah Jahan at Dargah Shah Khalid Walid near Rupar town. Other places of historical or anti- quarian interest are described in Chapter IV.

Mounds (the) marking the sites of ancient villages abound all over the district. There is a particularly striking one at Chaneti. In the Naraingarh tahsil there are traces of what is said to have been a famous old Hindu city known as Karor. . which, if tradition is to be believed, extended over a huge tract of 'country between Shahzadpur and Naraingarh. In the low hills of tahsil Rupar near Bardar there are the remains of a Rajput stronghold, which must also have been at one time an important place judging from the number of old wells which have come to light at various times. From coins dug up among the ruins the place would inhabited till comparatively recent times. Lastly, among appear to have been the antiquities of the district some notice may be made of the very curious place Siswan in the low hills of tahsil Kharar, Though now of no importance. Siswan was long the centre of an extensive trade with the Simla States and Yarkand, and in spite of its out-of-the-way position there was a thriving settlement of merchants there down to quite recent years, with a large bazaar built by Mr. Melvill about 70 years ago. The trade declined owing to the bad faith of the merchants in their dealings with the traders in the far hills and the route was finally given up when the railway from Ambala to Kalka was opened in 1892.

The Sikhs

The history may now pass on at one stride to the time of the decline and fall of the Mughal Empire. Its practical interest begins with the rise of the Sikh principalities south of

the Sutlej "during the latter half of the last century As the central power of the Empire relaxed under the blows of the Mahratta on the one side and the Durani on the other, the Sikh marauders of the Punjab proper began to extend their encroachments beyond the Sutlej and ere long acquired for themselves the heart of the country between that river and the Jamna. The first direct experience of the Sikhs had been in the time of Guru Tegh Singh Bahadur, roamed the country from Hansi to the Sutlej, and subsisted by plunder from 1664 to 1673. Under his successor Guru Gobind Singh a chain of forts was established at Anandpur in the Hoshiarpur district, a few miles north of the Sutlej, at Chamkaur in the Rupar tahsil, and at Nahan in the hills, commanding the whole eastern portion the first of the eighteenth century there was no Ambala. For the Sikhs, who were, however, engaged in recognised leader of frequent struggles with the Delhi Empire, and were rapidly forming into the twelve great confederacies or misls described in pages 114 to 118 of Cunningham, s History. The storm burst at last in The Sikhs of the Manjha country of Lahore, Amritsar •Ferozepore combined their forces at Sirhind, routed and killed the Governor Zain Khan, and pouring across the Sutlei occupied the whole country the without further to Jamna opposition. "Tradition still describes how the Sikhs dispersed as soon as the battle was won, and how, riding day and night, each horseman would throw his belt and scabbard, his articles of dress and accourrement. until he was almost naked, into successive villages. mark them as his. The chiefs hastily divided up among themselves and their followers the whole country to' the Jamna, and asserted themselves as rulers of the people. In a very few cases, such Mir of Kotaha, the Raipur as those of the Sayad Rajput Sardars of Naraingarh, the Baidwan Jat Sardars of Kharar, and the Pathan Sardars of Kotia Nihang, the indigenous leaders of the country were strong enough to hold their own after a fashion, and to assimilate their position to that of the conquerors. Elsewhere the Sikh rule was supreme, and the experience undergone by the people of the district at the hands of these merciless invaders has left its mark on the country to the present day.

The history of the next forty years is made up of the endless petty warfare of these independent Sikh chiefs among themselves, except when a common danger banded them to resist the encroachments of the more powerful States of Pati-ala and Mani Majra on the north, and Ladwa, Kaithal and Thanesar on the south. Each separate family, and each group of feudatories strong enough to stand alone, built itself a strong fort as a centre from which it could harry the whole neighbourhood. Many of these are still in existence and a marked

Cunningham's history of the Sikhs, page 110.

#### CHAPTER, 1 B.

History

The Sikhs

#### CHAPTER, 1.B

**History** The Sikhs.

recalling extraordinary feature the district. the lawlessness of a period when literally every man's hand was turned brother. attention country against his No was paid by the British Government, which had fixed the Jamna as the limit for political enterprise, and it is believed furthest furthest limit for political enterprise, and it is believed that the profoundest ignorance prevailed as to the constitution, the rights and the political strength of the supposed rulers. From 1806 to 1808 the position rapidly changed. On the one hand, the Cis-Sutlej chiefs themselves were panic stricken at the sudden danger threatened to them by the rise of Ranjit Singh's power from beyond the Sutlej. In the three successive years 1806 to 1808 raids were made by Ran it Singh in person to Ludhiana, to Naraingarh and to Ambala. It was openly announced by him that he intended swallowing up the whole country to the Jamna, and it was realised that one power and one only could prevent his immediate success. On the and one only could prevent his immediate success. On the

other hand, the British Government feared a new danger from the north by the combined invasion of the French, the Turks and the Persians, and it was hastily decided to give up the Jamna as the boundary, and to trust to the new principle of alliance with a strong buffer State at Lahore. At the same time it was recognised that Ranjit Singh was himself a source of danger not to be despised, and, with the Government in this mood in 1808, an impulse was easily given to the policy of active interference by the arrival at Delhi of a deputation represented by Jind, Patiala and Kaithal, to invoke assistance for the CisSutlej States. Some help had been given to the British by Jind, Kaithal and Thanesar in the struggle with the 'Mahrattas five years before. It was apparently assumed that the whole territory to the Sutlej was parcelled out among a few leading States of the same character through whom the country could be strongly governed, and the efforts of the British authorities were aimed at the twofold object of, on the one hand, securing an effective alliance with Ranjit Singh, and on the other, extending British protection to these lesser States ranging from the Jamna to the Sutlej.

Proclamations of 1809 and 1811.

The overtures were eventually successful, and a definite treaty was made with Ranjit Singh on the 25th April 1809, by which he surrendered his new acquisitions south of the Sutlej, and bound himself to abstain from further encroachments on the left bank of that river. The treaty was followed up in May 1809 by the celebrated proclamation of Colonel Ochterlony on behalf of the British Government to the Cis Sutlej Chiefs. This proclamation beginning with the quaint wording that it was "clearer than the sun and better proved than the existence of yesterday "that the British action was prompted by the chiefs themselves, is given in full in Appendix 10 of Cunningham's History, and at page 122 of the Punjab Rdjas. It includes seven short articles only, of which "Nos. 1 to 5 are important Nos. 1 to 3 limited Ranjit Singh's power and declared the Cis-Sutlej Chiefs sole owners of their possessions free of money tribute to the British'; while Nos. 4

CHAP. I. —THE DISTRICT.

25

and 5 required them in return on their side to furnish sup plies for the army, and to assist the British by arms against enemies from any quarter as occasion might hereafter arise.

is impossible to read the history of these transactions without seeing that the Government were in reality taking a most important step almost in the dark. Instead of finding the Ambala territory under the control of a few central States, they soon realised that they had given it over for ever to hordes of adventurers with no powers of cohesion who aimed only at mutual aggression, and whose sole idea of government was to grind down the people of the country to the utmost limit of oppression. The first point was easily settled by a sharp reminder given in a supplementary proclamation of 1811 every man would have to be content with what he held in 1809, and that the British Government would tolerate no fighting among themselves. It was, however, found that as a fact the so-called Cis-Sutlej Sovereign States were represented so far as Ambala was concerned by some thirty petty rulers with estates ranging from 20 to over 100 villages, and by a host of small fraternities comprising many hundreds of the rank and file from the followers of the original conquerors who had been quartered over the country with separate villages for their maintenance, and who were all alike now vested with authority as independent rulers by the vague terms of the proclamation of 1809. Published works have nowhere very clearly recognised how sorely the Government repented of its mistake, but there seems no doubt as to the facts; and it is not to be wondered at that Sir David Ochterlony should have privately admitted to the Governor General in 1818 that the proclamation of 1809 had been based on an erroneous idea.

From 1809 to 1847 persistent efforts were made to enforce to-good government through the Political Agency at Ambala among the endless semi-independent States. The records of the time bear witness to the hopeless nature of the undertaking. They teem with references to the difficult enquiries by the frequent dispute? among the principalities, by their preposterous attempts to evade control, and by acts of extortion and violent crime in their dealings with the villages. year by year Government was driven in selfdefence to tighten the reins, and every opportunity was taken to strengthen its on the country by enforcing its claims to lapse by escheat on the death without lineal heirs of the possessors of 1809 or their descendants. was thus that the British District of Ambala gradually grew up, each successive made the occasion for regular settlements of the village revenues and the introduction of direct British rule. At the same time Government scrupulously observed the engagements of 1809, and, exception of the prohibition of internal war by the proclamation of 1811 the powers and privileges of the chiefs remained untouched. Each chief, great and small alike, had

CHAPTER, 1.B History Proclamations of 1809 and 1811

History 1809 to 1847

#### CHAP. I.—THE DISTRICT.

CHAPTER I, B. History.

History 1809.to 1847

within his own territory absolute civil, criminal, and fiscal jurisdiction, subject only to the general authority of the Agent to the Governor-General. No tribute was taken from them, and though they were required in the case of war to aid the Government, yet no special contingent was fixed. The right was the sole return for its protection Government demanded. Throughout a long period of peace while north of the Sutlej every vestige of independence vanished before the encroachments of Ranjit Singh, the Cis-Sutlej Chiefs enjoyed a complete immunity from invasion and retained undiminished rights of sovereignty. After thirty-six years, with the exception of a few States which had lapsed from failure of heirs, each chief Still found himself the ruler of the territory which he or his fathers had held at the time when they passed under British protection.

The introduction Of Britst rule.

In 1846-47 a fresh step had to be taken owing to passive obstruction or open hostility on the part of the chiefs when called on to assist the Government with supplies and men during its campaign against the Trans-Sutlej Sikhs in 1845. No occasion had occurred for testing their gratitude for the benefits secured to them until the declaration of the First Sikh War and the Sutlei Campaign of miserably failed. Throughout the war few of the 1845. But when tested, it chiefs dis played their loyalty more conspicuously than by abstaining from open rebellion. Their previous conduct had not been such as to encourage the British Government in its policy towards them. Almost without exception they had abused its indulgence and made the security of its protection a means of extortion and excess of every kind. There was nothing whatever to admire in the internal management or administration of their estates, as was amply testified by the universal satisfaction with which the peasants of the lapsed estates came tinder direct British management. It has been well said that independence, for the Sikh Chiefs, had no nobler significance than the rgiht to do evil without restraint, and to oppress the people who were so unfortunate as. to be their subiects"

Having thus already lost the confidence of the Government, the Sikh Chiefs in the Sutlej Campaign forfeited all claim to consideration. It was seen that the time had arrived for the introduction of sweeping measures of reform; and the Government unhesitatingly resolved upon a reduction of their privileges. Several important measures were at once adopted. The police jurisdiction of most of the chiefs was abolished, the existing system being most unfavourable to the detection and punishment of crime. All transit and customs duties were also abolished, and thirdly, a commutation was accepted for the personal service of the chief and his contingent. The dispatch of the Governor-General, embodying this resolution, was dated November 7th, 1846. /The only States • exempted

<sup>\*</sup> Griffin's "Rajas of the Punjab", p. 218.

were: Patiala. Jind. Nabha, Faridkot. Maler Kotla, (Kalsia), Raikot, Buria and Mamdot. Chhachhrauli With.these exceptions, the police jurisdiction was made over to European officers. The Political Agency of Ambala was trans- formed into a Commissionership, under an officer styled the Commissioner of the Cis-Sutlei States. His subordinates, however7 the titles of Deputy and Assistant Commissioners, while taking over the judicial and executive functions of the chiefs, still retained for a time their powers as political officers. At the same time the more serious offenders in the campaign of 1845 were visited with signal punishment. Their possessions were confiscated to Government and in some cases they were themselves removed as prisoners from the Province. One hundred and six villages were in this way added to the British district in Rupar and Kharar from the Sardar of Rupar; 72 in the same tahsils from the Sodhi's of Anandpur; and 89 in Naraingarh from the Raja of Kapurthala. As regards minor chiefs similar severe measures were considered unnecessary, though the majority " had not shown their loyalty in 1845 in any more conspicuous way than in not joining the enemy," and for a short time an attempt was made to leave them the unrestricted right of collecting the revenue of their villages in kind as hitherto. It soon however became apparent that the chiefs, deprived of their. Police jurisdiction, were unable to collect their revenue. A proposal was therefore made for a regular settlement of the land revenue. But before final orders had been passed upon this point the second Sikh Campaign commenced. It ended in the annexation of the Punjab and in the removal of the political reasons which had hitherto complicated the question of the amount of power to be left to the Cis-Sutlej Chiefs. In June 1849 it was accordingly declared that with the exception of the States already mentioned, all the chiefs should "cease to hold sovereign powers, should lose all criminal, civil, and fiscal jurisdiction, and should be considered as no more than ordinary subjects of the British Government in the possession of certain exceptional privileges." The revenues were still to be theirs, but were to be assessed by British officers, and under British rules. The whole administration now vested in the British Government, and was placed under the superintendence of the recently formed Board of Administration at Lahore. The District Officers ceased to exercise political functions, and the Commissioner was appointed the sole referee in disputes between the chiefs. The final step necessitated by the march of events was taken in 1852 when the revenue settlement begun for British villages in 1847 was extended to the villages of the chiefs. Thereafter the chiefs have ceased to retain any relics of their former power

CHAPTER, 1. B

**History**The introduction
Of Britis rule

<sup>\*</sup>Nabha was exceptionally treated, one-quarter of its territory being confiscated.

<sup>\*</sup>Griffin's "Rajas of the Punjab", p. 217.

#### CHAP. I THE DISTRICT

#### CHAPTER,1.B History

The introduction of British Rule

except that they are still permitted to Collect their revenues, direct from their villages, the cash assignment of revenue. They have sunk to the position of jagirdars but as such retain a right to the revenue assigned to them in perpetuity, subject only to lapse on failure of heirs who are unable to trace descent as collaterals from the original holders of 1809 or such other year as may have been determined under the special circumstances of the family as the basis from which status shall be derived.

The Mutiny

The following account of the course of events in 1857 is taken from the Punjab Mutiny Report. The proximity of the Cis-Sutlej States to the focus of the revolt rendered it a very difficult matter to uphold the British authority. It was of vital importance to hold the Grand Trunk Road. Mr. Barnes, the Commissioner, and his District Officers nobly and successfully exerted themselves to put down all discontent and crime, and we still had power and the means to keep it. The feudal chiefs were ordered to furnish their quotas of horse and foot, and the revenue they had hitherto paid in comnautation was remitted. The following extract from Mr. Barnes' report will show the inestimable value of the services rendered to us also by the chiefs of the protected Sikh States; the first stroke towards securing' their allegiance was taken by Mr. Forsyth, Deputy Commissioner of Ambala, in calling on the Raja of Patiala, at the very first emeute, to send in his troops, thus leading him at once to take a decided part, from which he has never since swerved. Mr. Barnes says: —

The station of Ambala was left with four weak companies (about 250 men) of the 2nd Bengal Fusiliers, the 5th Regiment Native Infantry, and some six-pounder guns, to man which we had only native artillerymen. A redoubt was erected with the church in the and the remaining residents were concentrated in the houses around A militia was formed of uncovenanted officers; and the magazine, the treasure, and the commissariat stores were all lodged in the redoubt, which was garrisoned by a company of the Fusiliers. Owing to the defection of the Nassiri Battalion, there was no available escort for the siege train or for the ammunition so urgently needed by the army. however, to furnish political escorts, and accordingly the siege train came down from Phillaur under a guard of horse and foot furnished by the Nabba Raja, and accompanied by a detachment of the 9th Irregulars under Lieutenant Campbell. The ammunition was conveyed by a party of the District police, and so, throughout the campaign, the most important military stores were constantly sent down under the charge of contingents furnished by the chiefs of the Cis-Sutlej States. Their troops protected our stations and patrolled the Grand Trunk Road from Ferozepore and phillaiir down to the very walls of Delhi. The safety of this Province may be attributed to their loyalty and good example. The Raja of Jind, with Captain McAndrew and a small but well-disciplined force, acted as the vanguard of the army, and by my directions kept always in advance. When the first detachment of Europeans reached Karnal, this little band proceeded twenty-two miles further to Panipat, quieting the country, securing the road, and collecting supplies; and in this manner they advanced boldly to within twenty miles of Delhi. A detachment of the Jind troops seized the bridge at Bagpat, and thus enabled the Meerut force to join headquarters. A party of Jind sowars, with Captain Hodson at their head, rode into Meerut and opened our communication with.

station. of the Maharaja of Patiala that The troops guarded Thanesar and Ambala, and the safety of Ludhiana was entrusted to the Raja of Nabha and the Kotla Nawab. These eminent services afforded by the Cis-Satlej Chiefs are thus casually noticed as part of the history of the late campaign. I feel under the deepest oblige- ions to them, and the Governor-General, in the Gazette announcing the fall of Delhi, has declared that they shall not be with out their reward.

Next in importance, to the securing of the Grand Trunk Road, and of the loyalty of the Chiefs, was the necessity for saving the treasuries from attack. They were all, at the commencement of the outbreak, under sepoy \_ guards. Mr. Barnes promptly issued instructions to has District Officers, in obedience to which the Ambala treasure (Rs. 3,50,000) was placed under the 1st Fusiliers, and the Thanesar money (Rs. 10,00,000) sent to the same guard. Mr. Ricketts sent his Rs. 1,50,000 to the care of the two companies of the 8 Queen's Regiment at Phillaur. Major Marsden at Ferozepore his in the entrenchment, where H. M.'s 61st Regiment guarded by HM's 61st regiment. Only the Simla treasury remained under an Indian guard, and they, being Gurkhas of the Nassiri Battalion, were considered staunch. However, during their temporary mutiny, although the Simla treasury remained untouched, the branch treasury at Kasauli was plundered of Rs. 32,043, of which only Rs. 12,063 were recovered. Mr. describes the means adopted to secure ready and regular conveyance for stores and ammunition to the army, and sick and wounded men from it—means which never once failed of their end, and on which the District Officers reflect with an honest pride, that in no case was a single cart unreasonably delayed or a single rupee's worth of stores plundered: —

"The requirements of the army became incessant, and the road was thronged with carts laden with every variety of stores. A bullock train was suggested by Mr. Forsyth to be carried on by the district officers. This arrangement proved defective in practice for the want of a general superintendent in charge of the whole line, I obtained leave from the Chief Commissioner to organize a 'Military Transport Train' under the agency of Captain Briggs, an able and zealous officer of great experience. His exertions and complete success deserve the special thanks of Government. We had been drained of our carriage, and no assistance could be drawn from either the Ganges Doab or the Delhi territory. The Army Commissariat could give no help. Carts that reached Delhi never came back, and therewas imminent danger of a dead-lock. All these difficulties were over-come by Captain Briggs. His jurisdiction extended from Ferozepore to Delhi, 265 miles. A train of 30 waggons a day from each of the principal stations of Ambala, Ludhiana and Karnal, and 14 waggons per diem from Ferozepore, was soon organized. The same number was also daily employed on the return journey. Stores of every description, especially the enormous demands for ordnance ammunition, were safely and regularly supplied to the army. The sick and wounded were comfortably conveyed from camp to Ambala. The train was in full operation from the 22nd July to the middle of October. The scheme was eminently successful owing to the skill, tract, and indefatigable energy of Captain Briggs. He has fully acknowledged his obligations the civil authorities of the Cis-Sutlej States, who gave him their utmost support. The cost of the train was Bs. 97.317, and it has fully realized the objects for which it was organized.-"

#### CHAPTER,1.B

HISTORY
The Mutiny

# [PUNJAB GAZETTEER CHAP. I. —THE DISTRICT.

This division (in Mr. Barnes' words) "acted as a kind of breakwater: beyond was the raging sea; inside was comparative calm-parative calm. It could not, however, be expected that the surface should be unruffled. At first the Indians seemed aghast at the enormity of the odds against us; but after the first shock, came the desire to rebel, and it required the strongest determination to quell incipient insurrection. The police were exhorted to use their arms freely against any one—found in the act of perpetrating violent crime. The lawless—and predatory were checked by the manifestation of a will on the part of the officers. Some were killed in pursuit, and 123 executed by process of law, partly by district officers sitting—in commission, and partly by Mr. Barnes. Besides these, 258 mutineers were executed, and 102 sentenced to imprisonment, who deserved death, as they belonged to the mutinous—regiments at Ferozepore. It was only by such measures that districts were controlled which were quickly escaping from—our grasp.

It was known for some weeks previous to the outbreak that the minds of the Indian soldiers in this station were unsettled. On the 19th April mysterious fires began to occur, they were at first attributed to the thatchers, the eyes of all the residents were gradually opened to see that the soldiery and on none others were the real authors of them. Mr. Forsyth obtained positive information, on the 7th and 8th May, that the prediction of a rebellious clique among the sepoys was that in the following week blood would be shed at Delhi or Ambala, and that a general rising of: the sepoys would place. On May the 10th, the day of the Meerut mutiny, the Regiments, Indian Infantry, and the detached guard of the 60th at the treasury, simultaneously rushed to their bells of arms, and began loading their muskets. The treasury guard remained under arms the whole day in direct disobedience to orders. This overt act of mutiny was unconditionally forgiven by the military authorities and the result was that large portions of these regiments afterwards joined the rebels at Delhi; the remainder, when ordered into jail on September 1st by the directions of the Chief Commissioner, attempted to fly, but were killed by the European troops, or afterwards captured and tried. Mr. Forsyth's exertions in procuring carriage at the first outbreak—when, as Mr. Barnes says, the Indians, thinking our rule at an end, were the town " like rats from a sinking ship "-were most sucdeserting cessful. Mr. Forsyth says: —

"As soon as it was determined by the Commander-in-Chief that an onward move should be made, a sudden difficulty arose in the want of carriage. The Deputy Commissary-General having officially declared his inability to meet the wants of the army, the civil authorities were called upon to supply the demand. At Ambala there has always been a difficulty to furnish carriage of any kind, the carts being of a **very** inferior description. However, such as they were, they had to be pressed into service; and in the course of a week, after the utmost exertion, 500 carts, 500 camels, and 2,000 coolies were made over to the Commissariat Department; 30,000 maunds of grain were "likewise collected and stored for the army in the town of Ambala."

## CHAPTER,1.B

HISTORY
The Mutiny

As soon as this first difficulty had been overcome, the necessity for preserving the peace of the district led Mr. Barnes to call on the commutation-tenure chiefs to furnish men instead of their usual tribute in money. By the operation of this order a- force of 459 foot and 259 horse was soon at our disposal, but the moral effect of these and the other influential chiefs siding with us was of far greater value than even the force they supplied. Mr. Barnes observes further: —

"In addition to these jagirdars, who were bound to supply levies, several public-spirited individuals volunteered their own services and brought several followers. Among these the most prominent were Rao Rahim Bakhsh, of Panjlasa, who with 50 followers guarded the road between Ambala and Jagadhri and the Sirkardahs of Sadhaura, who furnished 60 men to protect the public and private buildings in the civil station, thus relieving our police from very heavy duty."

The civil courts in this district were for some time unavoidably closed. Mr. Forsyth's time was wholly engrossed by his pressing miscellaneous duties.Captain McAndrew, Assistant Commissioner, was on duty with the advanced guard of the Delhi field force. Mr. Plowden, Assistant Commissioner, was on detached duty on the river Jamna; and the time of the only remaining civil officer, Mr. Vaughan, Extra Assistant Commissioner, was entirely taken up with the very heavy duties of the treasury. It was not till Mr. C. P. Elliot was transferred from Lahore to Ambala that the court be re-opened, and by his well-known industry and perseverance he rapidly cleared off all arrears in this department. Mr. Plowden was detached with a squadron of the 4th Light Cavalry under Captain Wyld, and two companies of the 5<sup>th</sup> 'Native Infantry under Captain Garstin, to keep down the turbulent population of the banks of the Jamna. He was out in camp from 19th May to November, and was always to be found wherever danger was threatening or insurrection abroad. His force (Mr. Barnes states) was the means of saving Saharanpur; whither he had gone to act in conjunction with Mr. Spankie, the energetic Magistrate and Collector of that place. Even when deserted and fired at by his Hindustani troops, Mr. Plowden held on with his Sikhs, and eventually succeeded in checking the progress of the bold marauders, and destroying their short-lived power. Captain Gardner, a Delhi refugee, was sent with two other companies of the 5th Native Infantry to guard Rupar. Mr. Barnes gave him authority to act as a Magistrate if needful, and he did excellent service. He remained there until the men were called in. The zeal he dis played led to his death, which occurred at Kasauli a short time afterwards from illness induced by the exposure and exertions which he had undergone.

Ambala has only suffered once from serious famine since the formation of the district in 1847. This was in 1860-61 when the rains failed badly throughout the eastern Punjab. The distress was even then somewhat less severe in Ambala than in neighboring districts, but was aggravated by the influx, which, in such seasons always occurs, of refugees from Bikanir and Hariana, who flocked into the district in many instances only to die of starvation. There was widely spread

# CHAPTER,1.B HISTORY The Mutine

Famines.

#### CHAP. I. —THE DISTRICT.

# CHAPTER,1.B HISTORY Famines

failure of crops both in the autumn harvest of 1860 and the spring harvest of 1861, principally in the Ambala, Jagadhri and Naraingarh tahsils and the price of wheat rose to 8 sers per rupee. Revenue amounting to Rs. 77,000 was suspended in the three tahsils mentioned, and of this sum Rs. 20,778 was eventually remitted in Ambala tahsil and Rs 14,062 in Jagadhri, while the collection of the balance of arrears was effected gradually as the district recovered with the good harvests which set in from the autumn of 1861.

In subsequent years there were bad failures of crops in 1868-69, 1884-85 and 1890. There are no instances on record of serious distress from complete failure of crops in tahsils Kharar and Rupar, and though the distress in the remaining tahsils was undoubtedly severe in the years specified it was hardly of so acute a nature as to deserve the name of famine, while it has always been possible to recover the arrears of suspended revenue in full in subsequent years without excessive pressure on the people. The year 1869-70 was elsewhere one of famine. In Ambala, however, there was no great distress, the harvest being fairly good. Relief was necessarily provided for the mass of fugitives from Bikanir, Hissar, and Sirsa; but for the residents of the district scarcely any relief was required. All demands were met from funds locally subscribed. Since 1887 there have been two or three bad years. The worst was 1899-1900> when no less than 3 ½ lakhs were suspended in the five tahsils of the district. The year 1907-08 was poor. During the present settlement operations the heavy monsoons of 1916 and 1917 were succeeded by an almost complete failure of the rains in 1918 which was otherwise disastrous because of the terrible influenza epidemic in the autumn to which the bad harvest made the people peculiarly susceptible. On the whole it may be said that although not largely protected by irrigation the greater part of the district is reasonably secure from prolonged scarcity owing to continuous failure of crops. There are great vicissitudes in particular seasons, but it is comparatively rare for two crops in succession to fail badly over a large area. The risk of such a calamity is greatest in tahsil Ambala and in this tahsil (and to a somewhat less extent in Naraingarh and Jagadhri) revenue may often be suspended with advantage, though it should seldom be necessary to remit considerable items. -

Formation of the District

It has been explained that the Ambala district was constituted in 1847 from territories which had lapsed to Government or been confiscated for misbehaviour during the period 1809—1846. The remainder of the district, as then constituted, covering five tahsils, included the large areas held in jagir by the representatives of hitherto independent chiefs, whose sovereign powers had been finally resumed in 1846-47. Tahsil Pipli was at that time a portion of the district of Thanesar—a district like Ambala formed from lapsed and forfeited territory—and was not added to Ambala till the Thanesar district was broken up in 1862.

The district of Thanesar included the estates of Thanesar which lapsed 2/3 ths in 1832 and the remainder in 1850; Kaithal Which lapsed in 1843, and Ladwa confiscated in 1846. Up to 1849 these estates had "been administered by they were formed into one disTrict under a Deputy Commissioner subordinate to the Commissioner of the Cis-Sutlei Division. In 1862 the district was abolished as a separate charge, and its territory distributed between the districts of Ambala and Karnal. of Shahabad, Ladwa, and a part of Thanesar fell to Ambala, The parganahs and the remainder, including Kaithal, went to Karnal. The tahsils were at the same time remodelled. They had previously consisted of (1) Kaithal, (2) Gula, which included the Pehowa tract now in Karnal, (3) Thanesar, and (4) Ladwa. The last two included the villages now forming the Indri parganah of the Karnal tahsil. In 1866 the Pehowa parganah was transferred from Karnal to Ambala, but in 1876 14 villages, and in 1889 the remaining 89 villages were again transferred from Pipli to the Kaithal tahsil of Karnal. The most important lapses of jagir estates between the regular settlement and 1887 were due to failure of heirs in the Sialba estate in 1866 and in Manimajra in 1875. The lapse in the former case covered 63 villages with revenue of Rs. 29,000 and in the latter 69 villages with revenue of Rs. 39,100. Since 1887 the only lapse of any rate has been the Parkhali jagir in tahsil Rupar. Otherwise there have been merely petty lapses here and there. But as already mentioned; in the Preface, Pipli tahsil was transferred to Karnal district in 1897 and Kal.ka-cum -Kurari, Kalka and Sanawar have been added to Ambala from Simla district.

### CHAPTER,1.C HISTORY Formation of the District

#### SECTION C—THE PEOPLE.

Pipli tahsil remained part of the district till after 1891. However considering the district by tahsils the following are the returns according to the enumerations of 1891, 1901, 1911 and 1921:—

Statistical

			Total Po	pulation.	rease cent.	Decrease per cent. Of 4 on 2	Decrease per cent. Of 5 on 2	
Tahsil		1891	1901	1911	1921	Decreas per cent Of 3 on	Decr per c Of 4	Decr per c Of 5
Rupar	•••	146,816	139,327	108,556	116,155	94.8	73.9	79.1
Kharar	•••	168,642	166,267	133,283	142,894	98.5	79.0	84.7
Ambala	•••	230,567	218,006	195,385	187,926	94.5	84.3	81.6
Naraingarh	l	141,326	131,042	112,447	107,798	92.7	79.5	76.28
Jagadhari	•••	168,634	161,238	140,299	126,704	95.6	83.1	75.14
Total	•••	855,285	815,880	689,970	681,477	95.3	80.6	79.61

#### CHAP. I. —THE DISTRICT.

# CHAPTER, 1.C The People. Statistical

Census	Persons	Males	Females	Density per square Mile.
1901	815.924	451.604	364.320	440.5
1911	689.970	394.165	295.905	368.6
1921	681.477	383.802	297.675	365.01

The above figures show considerable decrease in each case as compared with previous enumerations.

Mortality has been greater among females than males. Plague which began about the beginning of this century is the chief cause for the decline in population. Women are not so well looked after as men, and the custom of parda does not conduce to robust health among females. There has been some migration to the canal colonies especially from the Sub-Division.

The following figures taken from the Census Report of 1911 show the distribution of population by towns and rural areas: —

	1911	1921
Persons  Percentage of total population who live in village Males	86.9	82.6
Percentage of total population who live in village Males	87.5	81.7
Female	89.5	83.8
Average rural population per viliage	333.4	328.4
Average total population per village and town	401.1	196.2
Number of villages per 100 square miles	91.9	91.9
Average distance from village to village in miles	1.09	1.09
	368.6	365.01
Rural population	305.1	304.2
Density of population per Cultivated area Total population	586.2	589.0
Rural population	485.1	486.6
Square miles Culturable \int Total population	506.5	497.8
Rural population	419.2	411.3
Number of persons per occupied house Villages	4.2	4.1
Density of population per Cultivated area Total population Rural population Square miles Culturable Total population Rural population Rural population Willages Towns	3.9	3.9

The density of the rural population per square mile of cultivated area is 485 now as compared with 589 thirty years ago and the pressure on the soil has much decreased. Some of the large ramshackle Rajput villages in the three southern tahsils are now undermanned, and the tenant is in a more favourable position than in Rupar and Kharar. According to the last census there are only three towns of over 10,000 population, namely, Ambala City, Ambala Cantonment and Jagadhri. Their population in 1891, 1911 and 1921 is given below:—

Ambala City	$ \begin{cases} 1891 \\ 1911 \\ 1921 \end{cases} $	 28,278 25,908 28,58
Ambala Cantonment	$\begin{cases} 1891 \\ 1911 \\ 1921 \end{cases}$	 51,016 54,223 47,745
Jagadhri	$ \begin{cases} 1891 \\ 1911 \\ 1921 \end{cases} $	 13,029 12,045 11,544

Omitting the cantonment from consideration as its. Population is composed of the strength of the army stationed there at the time of enumeration the two other towns show a slight decline. The causes are the same as noticed above. Ambala City is not popular on account of its scarcity of water. The urban population, of the district is likely to remain stationary.

For general statistics by age, sect, civil condition, infirmities and religion I invite a reference to the 1912 volume of Statistical Tables. Present comment on these is useless as the publication of this Gazetteer will synchronise with the census of 1921 which will at once render all such material out of date.

The villages are generally compactly built, on ground a little raised, with one or two principal lanes, about eight or ten feet wide, running through them; from these lanes other blind paths branch off to the different *havelis* or houses. In the Khadir, between the Jamna and the canal, the houses are generally on high ground, to avoid inundations. To the west of the canal they are built on the high *(dhang)* precipitous bank of the old Jamna; by this plan the people are near the water, and generally conveniently situated for their Bangar, as well as their Khadir lands. The houses are generally smeared with mud, once a year after the rams, which gives them a tidy, appearance. Thatched"houses *(chapparss) are* cheaper than *kothas*, but they are colder in the winter, and generally inhabited by the lower castes, Gujars, Churahs, Chamars, &c, &c. It is considered a sign of an inferior village to have more *chappars* than *kothas*. The Rajputs, both Hindus and Mussalmans, the Jats, Kambohs and Brahmans, all have comfortable houses.

In the Khadir tracts, and generally near the hills, the Villages are for the greater part, composed of thatched huts their walls, made from the sandy soil, not being able to bear the weight of a heavy roof. In many parts the cottage roofs are overgrown with gourds, whose large green leaves bright flowers of white or yellow present picturesque a very tract appearance. In the Morni hill the people are often housed^ with comfortably... in substantial cottages good stone walls. In the remainder of the district, the walls of the houses (kothas) are of mud, or clods of dry earth, taken out of the tanks when they are dried up, or from the dried up and cracked rice fields. The roof of the kotha is also of mud; the beams which support it, and which are principally made of sal wood, rest partly on the mud walls and partly on upright beams about six feet high. Across these lie smaller beams, and over these grass: lastly, upon the grass about three inches of earth is laid, come of the houses possess a chimney, or rather a hole in the roof, to let the smoke escape. It is always made in the middle of the room and covered up with an earthen pot when Every house has its kotha a large chest made of

CHAPTER,1.C

The People. Statistical

Houses and domestic life.

#### **CHAPTER, 1.C**

The People.

Houses of doestic life.

earth, and more or less ornamented according to the taste of the owner. about five feet square outside and four inside, with a door in the middle opening on hinges. In this are laced grain and the cooking utensils. The rest of the furniture consists of a tend or ishelf, in a corner; a cupboard, also in a corner, Or let into the wall; a maniha or chdrpdi, a bed for sitting and sleeping on; this, however, is only used in the warm weather, and then out in the open air in the cold weather, they make a bed on the ground of sugarcane leaves and straw, for the sake of warmth—two or three earthen vessels (gharras) for water; a charkha or spindle for the women; a hand-mill. (Chakki) for grinding grain, which also falls to the lot of the female members of the family; a batta or round stone pestle. With which they bruise and pound the spices; the sil, a flat stone, which they use as a mortar; kdthra, a wooden bowllike dish, used as a kneading trough; baili, a small brass drinking pot; katora, one of a larger size; lunda or kharcha, a large iron pot, used for cooking; chhinka, a swing table, hanging from the roof; and chhalni, a sieve for flour. The doors are fastened from the outside, with an iron chain and lock at the bottom, and inside by a chain over a stake. No light is procurable but through the door, the women sitting outside, to spin. Spinning, grinding corn, cooking, and nursing are the chief occupations of the women, except of the Jatnis and of .the lowcaste women, both of whom work in the fields.

Food of the People.

The following note regarding the food of the people was furnished by the district authorities for the Famine Report of 1879; —

"The staple food of the people of the Ambala district at rabi is principally wheat and gram. Though in less quantities "than wheat, dal is also largely consumed. At kharif the principal food is makki, jowar, bdjra and china; ddl is also eaten with these. The rabi grains above mentioned are sown from the 15th September to 15th November, wheat being sown last of all. The rabi harvesting begins from 1st April, and ranges generally up to the 10th May. The kharif grain crops cultivation depends upon rain falling; if rain has fallen they, i.e., the crops, would be sown by the 15th June, and later, according as the. rain may happen to fall. The kharif harvesting commences from the 1st September (when.china is generally ripe), and goes on till about the end of October.

It is essential for the well-being of future rabi crops that rain should fall in September, or in the latter portion of Bhadon and beginning of Asauj; in short, copious rain throughout August, although beneficial enough for the standing kharif crops, will not suffice for a good and ample rabi, unless some rain also fall in September; rain again is most essential during the month of December, and again in February; rain during these months will generally secure a copious crop. Rain is not desirable for a month or so after sowing. For the kharif it is most essential that rain should, if possible, fall by the 15th June or about the 1st Asarh, and it will be all the better if there be ram more or less once a week until the end of September. If the month of Asarh pass entirely without any rain, there will be no cotton crop and other staples will be limited. Rain is very desirable and beneficial when the grain is just coming into ear, and for want of it then the gram will be short in quantity.'

The following is an estimate of the food grains consumed in a year by an average agriculturist's family of five persons: —

Description of Grain

Rabi –			Sers.	Chts.	M. S. Ch
					`
	Wheat	 	2	5 sers per diem for 4 6 months, or 182 ½ days.	
	Gram	 	2	4 \( \sigma 6 \) months, or 182 \( \frac{1}{2} \) days.	$= 22 \ 32 \ 8$
	Dal	 	0	8	J
Kharif -					٦
	Makki	 	1	5 sers per diem for 6 month, or 182 ½ days	
	Jowar	 	1	8 6 month, or 182 ½ days	$= 22 \ 32 \ 9$
	Bajra	 	1	8 >	J
	China	 	1	8	
	Dal	 	0	8 J Total	45 25 0

The following is an estimate for non-agricultural classes :-

Rabi –				Sers.	Chts. M. S. Ch.
771 C	Wheat Gram Dal			1 1 0	$ \begin{cases} 12 \\ 12 \\ 8 \end{cases} $ 4 sers per diem for $ \begin{cases} 6 \text{ months or } 182 \frac{1}{2} \text{ days.} \end{cases} $ $ = 18  10  0 $
Kharif –	Makki			1	9 > 4 sars par diam for 6
		• • • •	•••	1	$\begin{cases} 8 \\ 8 \end{cases} = \begin{cases} 4 \text{ sers per diem for 6} \\ \text{months, or } 182 \frac{1}{2} \text{ days.} \end{cases} = 18 10 0$
	Jowar	•••	•••	1	8 months, of 182 $\frac{7}{2}$ days. $f = 18 \cdot 10 \cdot 0$
	Bajra			0	8
	Dal			0	8 J Total maunds 36 20 0

The following is an estimate for city residents. :-

Rabi –		Sers.	on of grain. Chts.	M. S. Ch.
Kharif –	Wheat Gram Dal	 2 1 0	4 0 8	$\begin{cases} 3 & 12 \text{ per diem for} \\ \text{months or } 182 \frac{1}{2} \text{ days.} \end{cases} = 17  4  6$
	Wheat Makki Dal	 2 1 0	$\begin{bmatrix} 4 \\ 0 \\ 8 \end{bmatrix}$	3 12 per diem for 6 months, or 182 ½ days. Total maunds = 17 4 6 34 8 12

It has already been remarked elsewhere that the standard of living has risen among all classes. Next to clothes food is the chief item of expense in which change is most visible. People eat food of better quality than before. There is probably as much *ghi* and milk in the villages as formerly and less of it is sold. A large variety of vegetables is grown in towns and villages for local consumption only. The well to do among the villagers is adopting the standard of the town people. The bulk of them, however, have *berra* for their staple food in summer, and *mdkki*, *hajra*, *china* and rice in winter. Pure wheat is not preferred as the hard working

#### CHAPTER,1.A

The People Food of the people.

zamindar does better oil mixed gram and wheat. Pulses of all varieties are eaten with these cereals. *Mash*, however, is more liked than others. In winter *sag* (green stalks of *sarson*) is largely eaten with *makki*, and so long as it is available it is preferred to pulses. Milk is generally reserved for children except when the quantity yielded by the animals in the house is large enough for adults as well. *Lassi* (or buttermilk) is the zamdndar's great stand-by.

The poorer zamindars who cannot get pulses or *lassi* eat their *bajra* and *makki* bread with salt or even without it—an undertaking most trying for town-bred people. In the mango season the lower classes mostly live on mangoes, similarly for melons (*kharbuza*).

A zamindar's luxury is an extensive use of *ghi* and this is the measure of his hospitality. A guest will be served with rice mixed with *ghi* and sugar, also with preparations *(solan of warian, mash or mung* pounded and mixed with salt, chillies, pepper, etc.), and potatoes, *sevidn* (flour paste pressed through holes into strips), *tdri* (preparation of rice with turmeric and potatoes), *khir* (rice cooked in milk) are also served to guests. A cup full of milk crowns the repast. A guest cannot plead satiety for not accepting it. He is told that milk and good people find a place for themselves."

In and near big towns and particularly among Muhammadans the use of meat is increasing. The Hindu zamindars and Banias as a body abstain from it.

In tracts where rice is grown it is eaten in different ways. Rice turned into flour is used for making loaves. It is cooked with *mash* or gram, *(khichri)*, and also with sugarcane juice *(ras ki khir)*.

Well-to-do zamindars keep different kinds of preserves of mangoes in the-form of *achdr* and *murabba*, a sort of jam.

Gram and *makki* are eaten green in large quantities in their respective seasons.

On occasions of, festivals *puri* (fine cakes of flour), *kara* (preparation of four, *ghi* and sugar) among Hindus, and sweetened rice and *halva* (the Muhammadan name for *kara*) are very popular. The worship of obscure deities and saints is kept alive because it appeals to the palate and furnishes an opportunity to females for a picnic. The proverb "KUNBAH KHIR KHAWE DEWTA RAZI RARE" (the family enjoys *khir* and the god becomes pleased) is significant.

In towns the food of the people is as various as their dress. Well-to-do educated people are imitating the English mode of life even in the matter of food. Dishes such as *pilau*, *zarda*, *phirni*, *mutanjan*, etc., which were regarded as rare luxuries some thirty years ago are becoming common. The Banias too are relaxing their old stringent economy in food. On the whole people prefer to live well and to spend more money than they did.

goes The agriculturist gets up "before sunrise and off to his fields with his plough cattle and works till the morning mealtime. At about 8 A.M. his wife if he is a Jat or a Gujjar or his servant or a male member of the family if he is a Rajput takes stale *roti* for him out into the fields. accompanied by stale roti is lassi (butter-milk). seasons of harrowing and reaping the zamindar remains out in his fields for the whole day and is sent his meal there. In these seasons he does not return till late in the evening. At other seasons he returns from the fields at noon for his meal and enjoys a short recess during which the bullocks take fodder. Implements are mended and other domestic affairs are attended to during this recess. In the afternoon he goes out again to the fields for ploughing or other operations of husbandry and works till sunset. When returning from the fields he brings grass for the cattle, and before he takes his supper he attends to the bullocks and cattle. It is not always that he enjoys a full night's sleep even after a full day's toil Watch has to be kept at night against the antelope and pig which damage the crops. "When cane pressing is in progress the zamindar can with difficulty snatch a few hours of troubled sleep. A zamindar's life is so full of laborious toil should that the wandering tribes pray that their dead reborn as zamindars.

Women except among Rajputs have their time as fully occupied as men. Before dawn they finish grinding the corn and then churn the milk. A little after sunrise they take food for their men out into the fields and on return look to the preparation of the noon day meal. At noon they do some spinning.

There are very few holidays for a zamindar. Even youths have no time for enjoyment. Children sometimes play *kabaddi*.

risen standard of living has considerably The and among in the dress of the all classes of population. This is nowhere more visible than people. As. of .old a turban, a:kurta and a dhoti complete a common zamindar's gear. But finer stuff is used now in place of the coarse homespun worn by high and low alike a generation ago. Turbans are rarely if ever made of gdrha cloth now. Even the poorest will buy muslin for their head gear. Latha (sheeting) and gab run are preferred to garha for kurtas as well. The loin cloth" is frequently made of gdrha even now though the use of fine muslin dhotis is becoming common among Hindu zamindars. The Mussalmans have tali-band and lungis which differ from the dhoti in not being taken between the legs and tied at the back. 'Angarkha and Achken have become almost extinct. Coats long and short are the fashion of the day, and no Well-to-do without a coat of drill, gabrun or at least gdrha. In towns and cities the more advanced people have adopted European dress and the rank and file too dress themselves in Pyjamas, shirts and waist-coats. A variety of caps is to

### CHAPTER,1.C

The People.

Daily life

Dress

#### CHAP. L-THE DISTRICT.

#### CHAPTER,1.C

The People.
Dress

be seen. The more respectable and well to do among the zamindars in villages also dress themselves like town people. The tight pyjama (reddar) is ordinarily worn by zamindars and jagirdars, but others also wear it frequently. The winter coats, waist-coats and even pyjamas are wadded with cotton. Sikhs wear kachh or short knickers under their pyjamas Dolra and dohar (coarse cloth) are worn in winter and are serviceable not only for protection from cold but also for spreading on the ground to sit upon, for tying up bundles, and other uses.

Coloured clothes are worn by the Hindus at weddings. The bardtis (or those composing the marriage party) colour their *dopatta* only and the bridegroom his turban as well. A dopatta or over cloth Kurti and pyjama with differences in make and stuff is the universal female dress. It differs by classes more than male dress. A Gujar woman can be known at once from her blue clothes and a Chamar from her red. Circular bits of looking glass of the size of a rupee or smaller adorn the clothes generally of Gujar women and less frequently of Chamaris. Jat women also imitate them but less frequently. It is part of the personal adornment of Gujar and Chamar women to have a pendant of silk and kauries hanging from their azdrbands (or tapes with which the loinclothes are fastened). Angia or a bodice supporting the breasts and leaving the lower portion of the trunk naked is Charnaris alone. A petticoat *{lahnga* or *ghagra*) is worn exclusively by Hindu women whether alone or over a pyjama. Blue colour is not in favour among Hindus except Muhammadan women preference have no particular colour. An entirely white dress once exclusively worn by prostitutes is common now especially among educated ladies whether Hindus or Muhammadans. Unmarried girls abstain from gaud<sup>r</sup> or even clean dress; the idea is to avoid making themselves attractive. But educated people are giving up this quaint notion. Bania women do not wear petti-coats till they get married.

Jewellery and personal Adornment

The use of jewellery by men is becoming less common, Muhammadans have' always abstained from it. A silver or gold ring is sometimes put von the fingers, Hindus of all tribes wear small earrings (mundris) of gold or silver, one in each ear. A head necklace of gold or coral or both combined called Kantha by -Jats and mdla by Banias is frequently worn On occasions of marriage bracelets (kara or kangan) and gold chains of several strings (tora) are also used by the rich. Finger rings of gold and silver are very common. Only dandies, use silver chains to fasten amulets enclosed in silver caskets round the wrist. Tagri (waist band of silver) is used by the rich Banias or well-to-do zamindars.

Children are adorned with bracelets, jingling balls (ghungru) round the ankles, necklets (hansli or tandira) and nose-rings (natlili). Sikhs put a silver boss (chak and jhaba) on the head. A gold or silver amulet is also hung over the brow (kandi).

The People.

# The following are the articles of jewellery used by females

# CHAPTER,1.C

Where worn. Description. Weight. Name. A silver or gold Head Chak 2 tolas. boss worn on the head. A smaller boss of silver Do. PhulAbout 2 tolas. or gold worn one on each side of the head over the ears. A gold or silver amulet Do. Kanda worn across the brow. Gold fringes on either 4 tolas. Do. Bendi side of the brow with a golden star in the middle. A circular piece of gold 1 tola. 5 Do. Tika worn on the brow. Small round pieces of Do. Chand 2 tolas. silver hung on both sides of the head. Earrings made of silver 7' Ear 8 to 10 tolas. Dandidn or walian or gold, five in each Big earrings made of 5 Do. Bale 2 to 4 tolas. gold worn one in each ear. Gold or silver hollow Do. 10 to 12 tolas. Jhumke semi-circles with fringes of beads hanging beneath. A hollow tube of 10 Do. Bujlidn 2 to 3 tolas. silver or gold through which other arlicals are worn without risk of injury to the ear. A boss affixed to the Bulli  $\frac{1}{2}$  tolas to  $\frac{1}{4}$ 11 Do. Karn-phul tolas. Gold nose-ring worn 12 Nose Nath 1 to 2 tolas. in the left side of the nose. Gold ring for the middle of the Dose. 13 Do. *Machhli* or buldk 1 to 2 tolas. A gold stud let into a hole in the loft side of 1/2 tola to 3/4tola 14 Do. Laung the nose. A gold stud of a very small size let into the Do. Till | tola to £ tola. right side of the nose. Solid necklet of silver 10 to 35 tolas. 16 Neck Tandira or hansli Necklace made of 10 to 15 tolas. Do. Mala silver or gold beads. necklace of rupees 18 Do Hamel 20 tolas. containing 7 or 8 rupees on one side

and as many on the other side with *chauki* (a square bit of silver) in the middle.

Jewellary and personal adornment

42 CHAP. L- THE DISTRICT

CHAPTER I, C.
The People.

Jewellery and personal adornment.

	1171	NI	D '.'	XX7 : 14
0.	Where	Name.	Description.	Weight.
No.	worn.			
19	Neck	Kandhi	A necklace of sovereigns or thirteen pieces of gold of similar shape.	5 to 7 tolas.
20	do	Tigarda	A small necklace made of silver or of gold chain of several	10 to 12 tolas.
21	Do	Har or Chandan har	strings. A long . necklace made of silver or of gold Chain of several strings.	20 to 25 lolas.
22	Arms	Tadan	Hollow silver bracelets won) above the elbow.	5 to 7 tolas.
23	Do	Bazuband	Armlets made if hollow silver square pieces.	5 to 10 tola.
24	Hands 	Churian	Flattened silver brace- lets.	20 to 30 tolas.
25	Do	Pachhelidn	A tracelet worn one on each hand behind the <i>churldn</i> .	4 to 6 tolas.
26	Do	Kangan or Tears	Bracelets of solid silver	10 to 15 tolas.
27	Do	Fariband	Bracelets of solid silver with jingling balls.	8 to 10 tolas.
28	Do	Pohncht	Silver or gold bracelets inlaid with studs.	8 to 10 tolas.
29	Do	Malhiau	Hollow silver bracelets worn behind the kangans.	8 to 10 tolas.
30	Do	Arsi	Thumb mirror	3 to 5 tolas.
31	Do	Angoothi and Chhalla	Finger ring made of silver or gold,	1/4 to 1/2 tola.
32	Feet	Bankan		15 to 20 tolas
33	Do	lore		15 to 20 tolas,
34	Do	Pazeb	Silver anklets	30 to 40 tolas.
	Do.	Jhanjrdan	IJ	15 to 20 tolas
35 36	Do	Chhare	Silver anklets 3 or 4 on Each loot.	15 to 20 tols
37	Do	Anguthare and chhalla.	Finger rings made of silver.	1 to 2 tolas.
	•		•	•

The workmanship of these-articles is improving day by day. Amongst town and educated people the growing tendency is to have a small number of very valuable articles of the best make. The articles used every day are the bracelets, earrings, the nose-ring, *hansli* or necklet and the anklets. These are all solid and do not wear out fast. Otlier and finer articles are worn on state occasions only.

Religion used to be another name for a set of superstitions, traditions of the doings of the deities or the local saints and customary visits to shrines and fairs. If a Hindu did the prescribed ablutions, fed the Brahmans on festivals and made his obeisance to the village deity he satisfied all the requirements of the communal sense of religion. Effusions of piety found vent in the construction of temples to the deities or the

sinking of wells and construction of dharmsalas. But nobody could define his religion. Every god local or imported commanded awe, worship and offerings. Not only epidemics but ordinary diseases even were attributed to the wrath of the gods of The Brahmans who constituted the saintly class found it to their advantage to keep people in ignorance. Those who saw through the thick mass of superstition, and ceremonious routine to the existence of the One God were few and far between.

CHAPTER,1.A
The people

Religious life of the people

The Siwaliks are the home of the god Shiv. They are studded with temples to that god and to the various incarnations of his famous wife Parbati. Shiv and his wife were more popular than Brahma and Vishnu though these were also not forgotten. Though temples are a peculiarity of the hills they are abundant even in the plains. Every temple has set days in the year on which fairs are held in their premises in honour of the god or goddess enshrined therein. People from the neighbourhood assemble on these fairs and present their offerings. They perform their worship and take vows to make further offerings if their prayers are answered.

But a great change has taken place within the last thirty years. Several influences have operated to work this change. The foremost is English education monopoly of and the consequent dissolution of the religious "Western civilization is the most leveling influence. Not only does it brush aside class distinctions, it also tears asunder the web of sanctity and reverence which ignorant imagination weaves around the deceased and the cultivates the faculty of criticism and the images and stones which were supposed to possess superhuman potency cease to command homage. This influence it was which gave birth to the Arya Samaj, the Radha Swami, the Dev Samaj and the Samaj schools of thought. The Radha Swami and the Brahmo Brahmo Samaj did not spread much in this district, but the Arya Samaj took root and flourished. Big towns were the first to come under the influence and from As the old Sanatan there the new thought percolated to the villages. Dharam school which with local modifications formed the creed of the whole of the Hindu population did not possess stamina enough to bear the brunt of the Aryan attack it fell to pieces. Similarly the Sikhs started the Singh Sabha. Guru Nanak's teachings which were decidedly unitarian in tendency become absorbed in the prevailing Sanatan Dharam school of thought, and there was little or nothing to distinguish the Sikhs from their Hindu neighbors except their name or outward appearance. The Singh Sabha claimed back the Sikhs to the fold of the Guru's original school. They have joined the Sabha in thousands and have disclaimed every connection with the stone gods and goddesses which they had learned to adore in imitation of their Hindu neighbours.

#### CHAP.I. —THE DISTRICT.

CHAPTER I, C.
The People.

Religious life of the people.

These causes are telling on the popularity of the Hindu gods and the fairs held in their honour. Though the generality of the zamindars still take religion to be the observance of ancestral customs and ceremonies, nevertheless ideas of the existence of One God and of the religious life are spreading among the populace though they are decidedly lukewarm in comparison with their fervor for the old dispensation.

Fewer persons are inspired by the goddess Mansa Devi now. The growing aversion of the people to sheltering thieves coupled with the efficiency of the police is telling upon her popularity among the offenders. Improvement in food and dress and the accessibility of medicine and scientific treatment have made divination and exorcism unknown except amongst the lowest class of villagers. Vishnu and Shiv. Ram and Narain are now known to be different names for the One God who is common to the Bania, the Rajput, the Chamar and the Brahman. The Jumna Ji, the Dharti Mata (or the mother earth), the Bhurnia (of the god of the homestead), Khwaja Khizar or the water-god are all worshiped still but by fewer people and with lesser zeal. Every village has still got a marl to the Gugga Pir. But such of them as fall down are seldom repaired except if they have a mafi attached to them.. The district abounds with sati stones and they are particularly numerous in the vicinity of Buria. But lamps are lit there less frequently and nobody now feeds Brahmans in honour of the satis. It is very curious to notice the progress made in the conception of the deity. A fairly large number of people in the district have embraced the Dev Samai doctrines. It has found readier acceptance in the Ambala District than elsewhere. Ambala city and Raipur in the Naraingarh tahsil are the centres of the Dev Samaj and besides Banias a large number of Chamars have become movement converts to this creed. The converted Chamars are nominally admitted to an equality of social status with the higher castes . But there are no instances of inter-marriage. Schools for the education of Chamars have sprung up in several places under the auspices of the Dev Samaj.

This process of purification reversion original and to ideals is even more marked among Muhammadans. They used to be Mussalmans only in name. The customs, cere they monies and rituals which observed before conversion were after even it. The Muslim Raiputs garh (who represent the blue blood of that clan claiming descent as they do from Pirthi Raj, the last Hindu Raja of Delhi) have only recently given up the payment of the custmary fees to Brahmans on the occasion of births and marriages. Saints and shahids have lost ground except among the lower classes. The Sakhi Sarwar though a Muhammadan saint is seldom visited at his solitary abode on the hill near Khizri (Jagadhri tahsil) except by Chamars and Banias although in some localities, for example Chamkaur, many;

Hindus still remain Sultanis. It is not with the old devout-ness that the story of Shah Khalid "Walid corning over from Multan without his head or the shahids near Sadhaura continuing to fight even after their heads had been cut off is told, neither is it with the old implicitness that it is believed Drums are still beaten at the tombs of the saints Shah Kumais at Sadhaura, Lakhi Shah at Ambala, Shah Khalid near Rupar and a host of other saints all over the district. But fewer hearts beat in response with the old throb of reverence. The spread of western ideas has led to the replacement of superstition and sentiment by observances which appeal more to the head than the heart. It remains to be seen whether the general populace will gain or lose by the change.

# CHAPTER, 1.A The People Religious life of the People.

#### TAHSIL RUPAR.

The chief fairs are those held on the 1st of *Baisakh in* the Rupar proper on the river bank and at Chamkaur. They are both largely attended, particularly the latter, which takes a religious colour and draws pilgrims from far and near. A fully detailed account of the Sikh associations in Chamkaur is given elsewhere.

Fair held in the Ambala District.

#### TAHSIL KHARAR

Mansa Devi Fair. —A detailed account of the temple in Manimajra dedicated to this goddess is given elsewhere. The fair is held in the months of Cha.it and Asauj.

*Hafizji's Fair at Manakpur.* —This is mostly attended by Muhammadans. The assemblage is very large, but the pilgrims are mostly local.

#### TAHSIL AMBALA.

The Pankha Fair is held in the month of 'Rajab, i.e., two months before the *Id.* The fair is held in honour of Pir Lakhi Shah, whose tomb stands in the grain market at Ambala. Fans tastefully decorated are offered and hence the name of the fair. The saint is said to have flourished in the time of Qutab-ud-Din Aibak, Sultan of Delhi. Some think that Lakhi Shah is no other than Qutab-ud-Din himself. The fair is attended mostly by local people. It has recently gained in importance among local Muhammadans probably to keep pace with the Hindus, who are yearly adding to the zeal with which they celebrate the Bawandwadashi fair.

Bawandwadashi. —It is held in the month of Bhadon. The images of the gods of the Hindu pantheology from all the mandars in Ambala are brought out in procession to the grain market and from their carried in procession to Naurang Rai's tank opposite the Civil Hospital buildings. The celebration is conducted with much pomp and ceremony.

# CHAP. I. —THE DISTRICT.

#### TAHSIL NARAINGARH.

# CHAPTER, 1.A The People Fairs held in the

Ambala District

The fair in honour of Shah Kumais is held in Sadhaura where the tomb of the saint Shah Kumais is situated. It is held in the month of *Rabi-us-Sani* and is attended by pilgrims from neighbouring districts as well. The saint Shah Kumais is said to have flourished in the time of the Emperor Humayun. The tradition is that he was directed in a dream by his ancestor Sheikh Abdul Qadar Jilani to quit Baghdad and to settle in Sadhaura.

*The Jamkesar fair.*—The details regarding the Jamkesar tank are given elsewhere.

TAHSIL JAGADHRI.

Gopal Mochan Fair. —The details are given elsewhere.

These are important and well-attended fairs. Besides these every group of villages has its own temple. Every village has a *mari* dedicated to the Gugga Pir. Every temple has a fair held in honour of the god or goddess to which it is dedicated. On the day fixed for the fair the local adherents assemble, worship, present their offerings and disperse.

In addition to village fairs there are the seasonal fairs—such as Baisakhi fair, the Dusehra fair, the Chait Chaudas—etc., which are held in various places in the district.

Birth. —When a child is born the woman is segregated at once from the rest of the family. The room in which confinement took place is marked among Hindus by the hanging of a net of ropes in which a nim or mango twig is suspended. This is a sign that a woman is confined there. The woman is kept to herself for nine to eleven or twelve days during which period she is attended only by the midwife or the barber's wife or by some elderly lady of the family. On the 11th day the barber's wife comes and replasters the room. The Brahmans are fed on this day. This is called the Dasuthan ceremony. During these eleven days no outsider takes water or food in the house. On the 11th day the old pitchers are set aside and new ones put in their stead, and the house takes its old place with the rest of the village. The woman, however, remains segregated for 40 days. Nobody takes food prepared by her or water from her hands. On 40th day she is bathed in water in which drops of the water of the Ganges are mixed. A supply of this water is sure to be found in every house or at least in a good village. New clothes are put on by the woman and the old ones many houses in the are given away to the kamin women.

Well-to-do people feed their brethren too on the 11th day. But this is becoming very rare. No special ceremony is performed at name-giving. There is no prescribed time for doing it.

Ceremonies

Among Muhammadan Rajputs also the woman is segregated. A day or two after child-birth the Mulla is sent for. He utters Takbir or Alla-ho-Akbar in one ear and Banff in the other ear of the child. The Mulla is given a fee at this time Ceremonies This varies according to the circumstances of the family. On 7th. or 14th or 21st day Agiga feast is given .relations barber heir's and friends. The is given the weight of silver. On the same day the On the child is named. 40th day the woman is bathed. Till then nobody takes food pared by her.

Among Muhammadan Rajputs the circumcision ceremony is performed when the child is six or seven years of age. The barber is given a fee of one or two, rupees. Sweets are also distributed.

The Singh Sabha followers have adopted some different ceremonies. They do not employ the Brahmans. When a child is born they segregate the woman, but the room in which she is confined is not marked by the hanging of a ropenet. The Bhaiji is sent for or failing him some Sikh who knows the *Banis*. He prepares the *amrit* by dissolving the *patashas* in water with the aid of a sword or a Khanda (a small two- edged instrument). Banis are read as the khanda is stirred in the water. The *Banis* are the praise of the Almighty. When reading, the *amrit* is dropped into the mouth of the child and administered to the mother. Path of the Granth is performed on that day. On the 10th day the child mother are bathed and they are presented before the Granth. The family assembles and Kara Parshad (halwa or preparation of ghi and sugar) is distributed. The child is named on that date. The Granth is opened at random the Bani at which the Granth opens gives the first letter of the child's name. Singh of course is the second word of the name. Thus ends the Sutak. She is not required to work hard for 40 days. This is the custom among the strict followers of the Singh Sabha. They give a fee of Rs. 5 at the time of the Path.

Betrothal.—The initiative among all tribes is taken by the girl's people. They select a boy of suitable age, family and circumstances. A Brahman or a barber or both are sent out to make the selection. They inform the boy's people of the object of the mission. When a choice is made thus, the go-between returns to consult the girl's people. If the choice is approved of he is sent back to perform the Rokna ceremony. Among Jat and Gujars he brings Re. 1 from the girl's people. Among Muhammadan Rajputs he brings Re. 1, or a ring, and sometimes even a horse or more valuable presents. Among Hindu Rajputs the Brahman brings nothing with him for the Rokna ceremony. Presents are brought at the sagai which takes place six months or a year later. When the go-between comes the boy's brotherhood assembles. The boy's people among Hindu Rajputs put 20 or 30 rupees in the thali.

CHAPTER,1.A
The People.
Ceremonies

#### CHAP. I THE DISTRICT.

CHAPTER,1.C The People. Ceremonies go-between takes up rupees two. Thus closes the betrothal. Among Gujars and Jats the go-between gives the rupees into the hands of the boy. The boy's people give him rupee one and annas four as his fee. He also puts *tikka* on the forehead of the boy and a bit of sugar into his mouth. Sweats are then, distributed among the brotherhood. Among Hindu Rajputs he takes out Rs. 2 as his fee and one rupee as *badaigi*. Among Muhammadans too he is given Rs. 2. Thus the betrothal ceremony is completed.

Sometimes among Rajputs both Hindu and Muhammadan the *Rokna* ceremony serves only as a preliminary to *sagai* which takes place later and at which richer presents are sent by the girl's people.

Marriage

Marriage. Preliminaries. —Very early marriages are becoming rare now. Among Rajputs who do not allow widow marriage the sentiment has always been in favour of adult marriages. If a widow is left childless her widowhood becomes harder than if the union is blessed with an issue. Jats marry early and Kanaits still earlier. But even among them child marriages are less frequent now. There is no fixed age at which marriages take place. The girl's people are the first to start the chain of marriage arrangements. Poh, Chet, Sawan, Bhadon, Asauj and Katak months are considered in auspicious for marriages. This is probably based on the fact that they are either busy months from the point of agriculture or on account of the rainy season are troublesome for journeys. They are forbidden in the Shastras too.

The girl's father first consults the Brahmans to ascertain an auspicious date or saha for celebrating marriage. This consultation takes place privately. The Brahman consults the horoscope or his calendar or -pothi and indicates the date. The girl's father assembles his brotherhood in the following manner. A letter is written from the girl's people associated with four or five prominent men from the brotherhood in the name of four or five prominent men of the boy's brotherhood. The date or saha is communicated in the letter. The letter is fastened up with a paranda or red string. A few grains of rice are enclosed in this letter and two mansuri grass roots by Jats and Guiars, not Rajputs. Two or three grains of haldi. are sprinkled over the letter. The letter is written by the Brahman and is given over to the barber to carry. The boy's father gathers his own brotherhood and the Brahman is present. He takes the letter from the barber, opens it and puts the coin into his own pocket and reads out the letter to the assembly. The barber is then dismissed with a fee of Re. 1 or Re. 0-8-0. But before his departure he sounds the boy's people as to the number of guests which the wedding party is to consist of. There is no ceremony between the parties after this till the actual wedding comes off.

The interim is spent by each party in the performance of the *ban* ceremony. This is performed 3, 5, 7, 9 or 11 times—both by the girl and the boy. The number is fixed by the Brahman of each party. It consists of the rubbing-over the body of the boy or the girl of a preparation of *haldi*, oil and oat flour. *Haldi* is ground in a wooden mortar. Seven women whose husbands are alive *{Sohaganss}*) use the mo tar in turn, and when the preparation is complete all seven apply the *ban* one after the other. This is done on the first day only; on the other days the *ban* is applied to the boy by the barber and—to the girl by the barber's wife. Brahman girls and girls of the family assemble in both houses and sing songs.

One day before the date fixed for the departure of the wedding party, the havan and the mandha ceremony are performed in the boy's house. The Brahman takes a quantity of ghi, til, sesamum, oats, rice and sugar and mixes them together. A fire of dhak wood is kindled and the boy is made to throw the mixture into the fire. This is havan and precedes the binding of a kangna round the wrist of the boy. The kangna is made of a red tape with a pierced sipari and an iron ring. This is followed by the binding of a mandha. Seven reeds put together are tied with seven knots of red tape. A piece of red string is then taken. Seven sohalis (or cakes fried in oil) and seven halves of cocoanut (or thuthis) are strung thereon, a thuthi alternating with a sohali. This string is tied to the middle of the reeds which are then fastened to a door or lintel.

Among Hindu Rajputs *janeo* is worn at this time. The Brahman puts the *janeo* on and also adorns the boy with saffron-colored clothes. Thus adorned the boy goes among the women of the family with a wallet suspended with a *pahori* to beg for alms. The women put what they have about them in the wallet. The collection is then made over to the Brahman. This is a necessary part of the *janeo* ceremony. The boy adopts Brahmchari to earn his title to the *janeo*. It is a remnant of the custom of boys being sent to the *guru* for education.

The boy's father according to his means feeds his own people. The *Kamins* and Brahma ns are also fed. *Tanbol* or *neonda*) is collected.

Before the party actually starts a *sehra* and red turban is tied to the forehead of the boy. Coloured clothes are worn. Before departure rupees are distributed among the sisters of the family and also to *gurus* and *mandars*. The number of the marriage party is not fixed. The means of conveyance are mares or *bahlis*.

The *havan* and the *mandha* ceremony is repeated in the girl's house on the day when the boy's party arrive. But the ceremony is performed by the girl's people themselves. The

#### CHAPTER,1.A.

**The People** Ceremonies

CHAP. I. —THE DISTRICT.

**CHAPTER.1.A.** The People.

Ceremonies

girl's father, mother and uncle observe a *barat* on the day on which the marriage party arrives. This *barat* is broken after the *kaniya-dan* has been given.

The wedding party alight at some place in the village *gora* or its -vicinity which the girl's people assign to them. The party is entertained in summer with *sharbat* and in winter with milk or tea. Then a Brahman or the barber of the girl's people brings a rupee and four yards of *garha* cloth among Rajputs and Gujars and a rupee and five sers of sugar and a cocoanut among Jats to the boy. The cloth is given among Rajputs to the boy's *prohat* or Brahman. The barber is given a fee and the other *Kamins* are also given fees the amount of which is fixed by the girl's father or guardians.

The next function is the reception of the wedding party. The girl's people come in a body and bring with them some kind of present for the boy, either a horse or some money. Some present is given to a man of the boy's party who is selected to do the *milai* or meeting. A man of the girl's party comes out with a rupee and among Rajputs with a piece of cloth and the selected man of the boy's party goes out to meet him and to receive the present. Then the boy's party accompany the girl's party to the village *chaupal*. The boy is taken to the girl's house on horse-back among Rajputs and on horseback or in a 'dola among Jats. A few relations accompany the boy, throwing coins of copper or even of silver over the boy's head. The boy is received at the door of the girl's house by women who give him a rupee and apply a *tilak* with *haldi* on his brow. He then comes to the *chaupal*.

Then the wedding party is sent for in the evening from the *chaupal* and fed. The boy, however, remains at the *chaupal* and is sent his food there.

In the night the marriage takes place. The boy with a number of relations goes to the girl's house where the Brahman has kindled the fire in which *havan* is heing performed. Round this fire the *pheras* are made. Before going round the fire the girl's father gives away the girl. He holds her by the thumb of the right hand and gives her over to the boy. This is called *kaniya dan*. The *pheras* are seven in number among all classes. The girl leads in three circuits and the boy in four. While this is in progress the *baja* is going on and also the singing of songs by women. The Brahman goes on reciting *mantars* and receiving fees from the boy. For each recitation he demands and receives fees. The *mantars* are in the nature of the giving of a mutual bond. The boy undertakes to consult his wife in all that he does; the girl keeps silent.

When the phera ceremony is over the boy and the girl are Carried into the house, there the pair exchange kangnas, the boy is sent back to the chaupal where his people are.

On the following day the boy is sent for the girl's house where he takes off all the clothes which he wore at the time Of the *phera* ceremony and puts on new clothes. He takes his food there. The rest of the wedding party are fed by other member of the tribe.

CHAPTER, 1.A.

**The People** Ceremonies

On the third day the boy's people send the *bari* to the girl's people. This consists among Jats and Gujars of jewellery and cloth for the new wife, dried fruits and sweets (or *taintis*) and *mehndi kamins* carry them. Among Rajputs the boy's people send no jewellery as it is invariably given by the girl's father.

The girl's father then sends for the boy and some of his relations and makes over the dowry to them. This consists of cloth, utensils and money. The party is then sent off.

Among Kanaits no letters are sent. The girl's father communicates his intention to the boy's father. Both parties with their Brahman meet at the boundary of the girl's village and fix a date. The main marriage ceremonies are the same as above.

Muhammadan Rajputs have given up the ceremonies performed by Brahmans, but they also go in a *janet* or *barat*. *they* are however fed by the girl's people all the time that they remain in the girl's village. The *nikah* is performed before the first feast is given.

Among Singh Sabha people the following procedure is followed. The Granth is consulted for the date. No month or day is considered inauspicious. No *Kngana tied and no Sehra*. 'A circle *(chakkar)* of iron is tied over the turban and also a sword or a *karpan*. The Granth *path* is performed during the absence of the wedding party. They perform the *lavan* in place of the *pheras*. The lavanas are the *Bonis* given in the Granth. The boy and the girl are made to stand before the Granth, and they make a formal confession of faith. Then the girl's guardian hands over the girl to the boy and lavans are read. *Pheras* are made round the Granth. The boy leads in four *pherds*. The ceremony is concluded with a *path* and distribution of *Jcarah*.

Muklawa is either performed with the marriage or within one year or in the third, fifth, seventh, ninth or eleventh year after iage. The girl's father sends away the girl and gives a dowry consisting of clothes, jewellery and utensils.

Tambol. —The custom of tambol is prevalent among all classes and is also called neota. It is in the nature of a communal contribution towards the expenses of marriage and extends outside the community too. Each house makes a contribution according to its means and the recognised rate which

#### CHAP.1. THE DISTRICT

# CHAPTER,1.A

The People Ceremonies

obtains between the contributing family and the receiving, family. A regular account is kept by each family. *Neota* is taken by both the girl's people and the boy's people in their own homes;

Death. —When a Hindu is about to die he is taken. laid on the ground with his feet the The. bed to east. plastered. strewn with sacred Ground is and the kusha grass and sesamum. If the death is sudden and takes place before considered inauspicious. To removal from the bed it is ward off its evil effect a visit has to be made Pehowa near to Kurukshetra (balls made of where 13 pinds rice flour oat flour, honey, ghi and Ganges water) sesamum, are muttered over Brahnians, for or two water by one days. Ganges the dying man's mouth. and rich poured into when he is a man gold wire is also put into his mouth, ears, nose, etc. When assemble. His expires his relations eldest son or heir has completely This head and face shaved. is called bhaddan. also puts on a He new loin cloth, turban and a kerchief. The widow breaks her churis. The dead body is bathed and with a *ianeo* if entitled by caste to adorned wear it. piece torn taken and into four five pieces which cloth or with head, trunk, loins and legs are clothed. Then he is put his which Pieces of arthi or bier over a cloth is spread. on cloth are put on the dead body and it is carried on the arthi and taken out feet foremost. Before the dead body is removed pind Brahman reads (ball the incantations over dough). a of door When the dead body is brought out of the the Brahman the *pind*. The the sons again reads incantations over wives of and grandsons bow the. dead body, if male, after placing to a feet (coconut) and If the deceased at its a narial a rupee. leaves grandsons and was well his dead body carried to do. is with Coins flung over the in great state drums beating. are body. On reaching But this is done mostly in towns only. half positions. the carriers of the bier change their wav in front going to the back and vice versa. When the marghat is reached, (the place where the corpse is to be burnt is plastered with dung dissolved in water. A pyre is raised there and the dead body is again bathed and placed on the bierpanj ratna or five articles, moti, (pearls'), munga (coral), gold, ghi Pieces silver. copper, and are put into the mouth. of wood of (Dhak or other wood kikar used beri, except are to burn the dead body. The eldest son or heir lights the Chita. 'When skull bone is exposed the son takes the piece of wood called KapAl Kirya. Then all of which the arthi was made and breaks the skull. This is depart and take baths if they wish to do so. At the place where the bath is taken the Brahman puts sesamum on .the hands of those who take the. bath. (This is called TiJanjani. The til is thrown into water. This is the first day's ceremony. The brotherhood assemble . and go to the house of the deceased and cause his son and family to partake of food.

On the fourth' day the bones of the deceased (phul) are gathered. They are pounded and either carried to Hardwar at once or kept to be carried they're at some convenient date.

After the fourth day are made every day till the pinds day the whole family takes thirteenth. On the tenth bath On the 13th day the house isurified. The in the river and change clothes. ceremonies performed from the fourth to the thirteenth day are Kirya Karam.

Widow remarriage. —There is no restriction on a man remarrying after the death of his wife or even in her lifetime. Age, caste or circumstances present no hindrance to his looking out for new wife. Women on the contrary are strictly, shackled by social and caste restrictions. Excluding. Jats it is strictly forbidden among Hindus for widows to remarry Muhammadans similar restrictions Among existed. Rajputs Sayad 8 and Sheikhs avoided remarriage of widows. But as there is no religious injunction to sanction this, the strictness is gradually relaxing. Cases of remarriages are not few or unknown now. Even the Hindus who have shown no disposition so far to the evil effects of the custom, and it is not tolerate widow remarriage are feeling improbable that this sentiment may grow strong enough shortly to throw the old restrictions to the winds.

Among Jats widow remarriage is a regular institution. The woman devolves like land on the surviving brother and failing him to cousins just as land would do. She is considered family property. The idea is adhered to with great strictness bv the hill Kanaits who are distinguished from their superior tribesmen the Raiputs by their tolerating the remarriage of widows which Rajputs do not.

Omens are still observed. If a man sees another sniffing Omens, charms and in front of him when he starts to go to some business a suspicion will cross is mind that he will not succeed in his undertaking. He will either give up his undertaking or wait.

The following saying holds good in Ambala as well Karnal: —

Kaga, wirga, dahine, bain bisyar ho;

Gaiyi sampat baore jo garur dahine ho.

"Let the crow and the black buck pass to the right; the snake to the left. If a mantis is to the right, you will recoup your losses."

It is inauspicious to confront a Brahman who has no tilak on his forehead.

Som, Sancchor purab lasa. —On Monday and Saturday people do not go to the .east as they think the evil spirit Dasa

CHAPTER,1.A.
The People
Ceremonies.

WIDOW REMARRIAGE

Omens, charms and Superstitions

# CHAPTER,1.A

Omens, charms and superstitious

Sul resides in that direction on these days. On Sundays and Thursdays people do not go to the west (pachham).

A woman carrying a child or a pitcher is an happy omen to meet with. Two pitchers are a happier omen still.

The production by a child of his tipper teeth first is considered to portend evil to his maternal uncle. To nullify the evil effect the uncle will come and throw a parcel containing a small *katori* with *haldi* and four pice and a rupee in it tied in a piece of cloth into the house from the back and go away without taking food or talking to anybody.

A she-buffalo which tries to loosen a peg by striking it with her head is considered inauspicious, while one which makes the peg tighter and faster by striking down upon it is considered auspicious. A bullock which shakes its head is also considered inauspicious. A cow which calves in Bhadon considered inauspicious.

Chhaggar, Satgarh, phulion wala,

Dam kharach mat laio kola.

(Do not purchase a bullock with six teeth or seven, or spotted or black.)

If a mare foals in *Savian* or in the day time it is considered inauspicious and *pun* or offering of alms is the remedy for it. If a she-buffalo calves in *Magh* is considered inauspicious.

A mare with a star on the forehead is considered in auspicious.

An owl is considered synonymous with evil.

If a crop has grown exceedingly well a black pot or tattered shoe is suspended on a pole in the field. This is to avert the evil eye.

A house broader at the front than the back is considered inauspicious. The reverse is considered happy.

Kuri bhojan, chich dhan, ghar Jealiari nar,

Chauthe maile kapre nishani char.

(Small cereals such as china to eat, goat and sheep as property or wealth, a shrew for a wife, dirty clothes, these are the four signs of hell.)

Gaddi pohan, mhais dhan, ghar kulwanti nar,

chauthe pith tarankki surag nishani char.

(A cart to load, a she-buffalo for property, a woman *of* good family, fourthly a mare's back to ride upon, these are the signs of heaven).

Three men together will not start on a journey. If they go abroad and the third will join them afterwards. They will start after taking *gur* or *laddu* or *dahi*.

There is no slackening of zeal in the female observance of ceremonies. There are 36 customary fasts (bart) to be observed, two on the akadshi days and one on the last day of each month. Only a limited number of things are permitted to be taken on these days—the chief among those to be avoided general. is flour. Females keep these fasts more regularly than men. The cultivators do not observe them.

The Diwali and the Dusehra are the chief festivals, which are universally observed. The Diwali takes place in the middle of *Katik*. First comes the little Diwali on which rice and sugars put in vessels with pice placed on the top are given away to Brahmans or to girls. The deceased ancestors of the family are said to visit the house on that day, and it is in their name that the ceremony is performed. A new coat of plaster is given to the house. On the next day or the Gobardhan. Diwali lamp, are lighted in the evening and sweets distributed. On the following day all the sweepings are thrown out on to the dunghills outside the villages-. The old lamps are also thrown there and new ones placed in the house.

The Dusehra festival extends over nearly a month. First sarddhs, which begin early in Asauj and last for fifteen or sixteen days. The Brahmans are fed on these days in memory of the deceased elders of the family. The sarddhs are followed by the nauratas, which as their name implies are nine in number. Oats are sown on earth deposited in big utensils; they are watered every day and tended with great care. On the tenth or the Dusehra day Karah (preparation of sugar, flour and ghi) is prepared and eaten with rice and dahi. The Brahmans are also fed. All the members of the family—children, girls, men, but not women—put stalks of their head. Presents of a rupee each or less are made to girls. The Dusehra ceremony is followed five days later by the garbara. Lamps are put in lacerated covers of earth. The girls go about dancing with these in their hands and finish by throwing the lamps into the tanks.

The total population of the district by the Census of 1911 and 1921 is 689,970 and 681,477 respectively. The detail for the principal land-owning castes is as follows; —

		1911	1921
Jats		 97,092	100,977
Rajputs	•••	 57,387	63,364
Gujrat		 42,601	43,618
Sainis		 21,324	22,497
Malis		 20,102	17,668
Arains		 24,742	25,894
Kambohs		 7,618	7,438

CHAPTER,1.A.
The People
Fast and fest
vals in general

Land d-holding castes

CHAPTER,1.A.
The people
Land-holding
Castes

The following are the agricultural tribes notified in this District under the Punjab Alienation of Land Act, Act XIII Of 1900: —Abasi, Ahir, Ansari, Arain, Biloch, Gara, Guiar, Jat, Kamboh, Kanet, Koreshi, Labana, Magh Mali, Mughal, Pathan, Rajput, Ror, Saini, Saiyad, Taga. These castes account for 43 per cent, of the total population. Brahmans, Banias and the village labouring or menial castes cover roughly another two-fifths, and the remainder is made up of the residents in towns or cantonments. A peculiar feature of Ambala is the large number of Sainis or Mails dotted about in small settlements in all parts of the district. Occasionally these industrious market garden cultivators own whole villages, but more often they are confined to small communities of occupancy tenants established in villages owned by the Raiputs and a few Sayads, who are but moderately endowed with the capacity for turning land to good account. The Sainis are one of the gardening castes. They are efficient and ambitious and did very well during the War. The caste is not a common one in Punjab districts. It holds a somewhat similar position in the Hoshiarpur, Jullundur and Gurdaspur districts, but is nowhere represented so numerously as in Ambala. The origin of these Saini or Mali settlements is due to these circumstances. The whole country was Sikhs from the Manjha in or about .1763, and held by them overrun by more or less independently till 1847. Each petty ruler of a few villages collected his revenue in kind, and where the land was already in the hands of inferior cultivators he could to develop it by introducing or encouraging the establishment of small colonies of Saini and Mali settlers, who have continued to hold their own and are now secure in the possession of occupancy rights.

The Jats of the district cover two widely different classes. In the two northern tahsils of Kharar and Rupar they are a fine set of men of the type common in neighbouring Puniab districts. All over the east and south they are of poorer physique and not nearly so strongly marked with the persistent energy and fertility in resource which are the usual characteristics of the race. Good cultivators they are even here, but there is less than usual to distinguish Jat villages from the rest, and in other respects they have generally sunk to the rather low level of prosperity in the country. The tribe is split up into gots innumerable. It is comparatively rare in Ambala to find a cluster of villages owned by Jats of one got, or even a single village in which one got largely predominates, but as exceptions the strong Baidwan communities of tahsil Kharar may be mentioned, holding among large and flourishing villages of Sohana, Kumra and Mauli; the Chahal villages, of Tahsil Ambala; the Bachhals of naraingarh, and the Hir, Kang and Sindhu villages of Rupar The Baidwan got is the most important Jat-. got in the district.

The Jats

They are somewhat turbulent set men, but and strong prosperous cultivators, and unlike the ordinary zamindars of 'Ambala Government service thev readily enter in the army and police.

# CHAPTER,1.C The People

The Jats

Sub-divisions of Jats.

Name	Num ber	Name	Number	Name	Num ber
Badwan	2,007	Gil	2,792	Man	1,889
Bains	1,198	Hir	2,176	Pawania	1,135
Chabal	1,923	Kang	1,499	Sinchu	5,340
Dhillon	529				
Dhindsa	1,191				

Of the Rajputs by far the most important tribe in the district is the Chauhan, numbering 29,176. The head quarters of the tribe are in tahsil Naraingarh, the Hindus at Raipur and the Muhammadans at Panjlassa, and the heads of the leading families are generally recognised with the title of Rao. In former days these Raos were men of considerable position in the country, and they are still nominally large landholders, but in nearly every case their estates are hopelessly burdened with debt from bad management and extravagance, and for all practical purposes the family passed into the hands of money-lenders or speculators. The Hindu Rao family at Raipur still ranks among the leading families of the district and holds a jagir of Rs. 4,000 a year. The Mohammedan Rao families at Panjlassa, Dera, Hamidpur and Laha (all in tahsil Naraingarh) no longer hold the of jagirdar, and though it is impossible not to feel some sympathy for these representatives of former power, they are now mainly distinguished for an immense sense of their own importance and a capacity for mismanaging their affairs, fashion among Raiputs which unfortunately set the the tahsil. The Chauhan villages are now very numerous in Naraingarh. and the eastern half of Ambala tahsil, and the tribe is strongly representd in Jagadhri and Pipli also. They claim descent from Rana Har Rai, who established himself in this part of the country from 450 to 500 years ago. Of the remaining Rajput gots the most important are the Taons of Rupar and Kharar, a few Ghorewaha villages in the same two tahsils, a small but strong Ragbansi. villages in Kharar and cluster Naraingarh and the Tunwas of

The Rajputs

7,229

Taon ...

CHAP. I. -- THE DISTRICT.

Ragbansi

Dehia

Name

Chauhan

Ghorewalia ...

29,176

1,823

Jagadhri and Pipli. The following are the Census figures (1911) For the principal Rajput gots of the district:—

Sub-division of Rajputs.

Number	Name	Number.	Name.	Number.

2,219

3,776

The Saini and Mali settlements are scattered widely through all tahsils of the district. In Rupar these, excellent cultivators hold many villages as proprietors, principally in the Sutlej riverain tract, and especially in that portion of it lying just north of Rupar town. Elsewhere they hold comparatively few villages as proprietors, but are strongly represented as occupancy tenants, especially in tahsils Kharar and Naraingarh interesting question affecting the prosperity of the district is the way in which these men have in recent years met the pressure of existence on small holdings by a stream of emigration to unoccupied portions of tahsil Thanesar. Capital is raised by the sale of shares in petty occupancy holdings of highly cultivated and very valuable market garden land in the north of the district, and the money so raised is expended in the purchase of land and establishment of new villages in the Chachra jungles of Karnal district. The results so far have been hopeful, and with some encouragement these Mali cultivators are able to make farming in the Chachra pay in a way, which is almost impossible for the older The first large purchase was made in 1869 when the Malis bought residents of the tract. about 2,000 acres in Bir Babain from a member of the Kunjpura family. This estate, which was mostly waste when bought, is one of the best villages in the Northern Chachra. The next purchase was in 1873, and since then scarcely a year has passed in which Mali's have not made large investments in land belonging to broken-down zamindars or to non-resident proprietors, moneylenders and others, who would never have extended cultivation. The number of purchases from the latter class is very satisfactory. A division on ploughs of the land purchase is speedily effected, and the waste rapidly disappears. first purchases were in the northern, but the movement has now extended to the southern, Chachra, and even to the Indri Nardak, where Mails from Kharar have bought small estates from non-resident landlords. Mali's of the same tahsil and of Naraingarh purchased of Devidaspur from a Bania of the Ambala tahsil and half of Ratgal from non-resident Sheikhs of Kunjpura. Both these estates are near Thanesar. The prices paid were high for that

time. Thus in the case of Devidaspur an area of 389 acres was purchased for Rs. 20,000.

CHAPTER I, C

**The People**. The Gujars.

The Gujars principally occupy a number of villages, mostly of small size, in the wild broken tract lying immediately underneath the low hills in tahsils Rupar, Kharar, Naraingarh and Jagadhri. They are a hardy industrious race of men, and fair cultivators, eking out a somewhat poor livelihood with the proceeds of their cattle, sheep and goats where they can get sufficient grazing-ground in the hill The life in these wild tracts is hard, but in spite of special difficulties arising from bad or insufficient water-supply, damage to crops from wild in the hills, and epidemics among the flocks of beasts, loss of cattle by accidents goats, the Guiars manage to hold their own and are not unprosperous on the They are commonly branded as cattle thieves. but the reputation is not whole. altogether deserved in the regular Gujar tract lying under the hills, except perhaps villages of pargana Kotaha in Naraingarh Sheep and goat the Rupar sub-division and Siwaliks was prohibited under the Chos Act in 1916 and an extension of this pro-Jamna is urgently called for.

Of the Arains and Kambohs there is little to be said except that they are all excellent cultivators. There are strong Arain villages in Rupar, Ambala, Naraingarh and Jagadhri, and numerous smaller settlements of the tribe in the position of occupancy tenants in all parts of the district. The Kambohs are chiefly confined to Jagadhri—

The Arains and kambohs

Other land-hold-ing tribes

Of other less important land-owning castes, it is sufficient Other land-hold-to notice briefly the Pathans of Kotla Nihang in Rupar and Khizrabad in Jagadhri, the Brahman villages of Ambala and Naraingarh, and the Sheikh, Sayad and Kalal villages, of which a few are to be found in most tahsils. The Brahmans and some of the Kalals cultivate their lands themselves and are moderately prosperous. The Pathans, Sheikhs and Sayads depend largely on their tenants, and have usually a hard struggle between pride and poverty. The Path an family of Kotla Nihang is described later on in this Section. The Pathans of Khizrabad are descended from one Anwar Khan. "who entered India in the train of Nadir Shah, and held in position in the neighborhood until they were in their turn ousted from the greater part of their possessions by the Sutlei Sikhs.

The Morni culrivators

The cultivators in the Morni hills are chiefly Gujars Kanets and brahmans in the lower hills and kanets kolis and brahmans in the upper ranges of the tract. The kanets and kalis are essentials residents of the hills, The former claming an impure Rajput origin while the latter are menials.

CHAP. L--THE DISTRICT.

#### CHAPTER I, C

The People The Morni Cultivators and artisans rather than members of an agricultural caste. The Gujjars differ little from their brethren in the plains, but the whole Morni population are a simple, orderly class mixing as little as possible with the residents of the plains, and seldom coming into contact with the authorities of the district.

Emigration to the Canal Colonies

About the year 1900 squares in the new canal colony at Lyallpur were freely offered to the cultivating land-owners of Ambala. Those of the Rupar sub-division alone arose to the opportunity and the number of squares at present held in each tehsil is:

—Rupar, 1,086; Kharar, 548; Ambala, 127; Naraingarh, 20; Jagadhri, These figures reflect the comparative enterprise and prosperity.

Origin of Jagirs

The Ambala district is differently situated from others of the Punjab in respect of the very large amount of revenue assigned to jagirdars in perpetuity. The origin of the jagirs has been traced in Chapter I, Section B. A large majority of the leading Sardars of the district and nearly the whole of the minor fraternities of assignees known as pattidari jagirdars are descended from the Sikh conquerors of 1763. The principal exceptions are the Mir of Kotaha, the Baidwan Sardars of Sohana and Manakmajra in the Kharar tahsil, the Rajput Sardars of Ramgarh and Rajpur in Naraingarh, and two families of Pathans with there, Headquarters at Kotla Nihang in Rupar and Khizrabad in Jagadhri. The ancestors of these families were already firmly established in the district at the time of the Sikh invasion, and were strong enough to hold their on with more or less success in the stormy period from 1763 to 1808. The proclamations of 1809 and 1811 guaranteed to every man alike, whether a Sikh conqueror or an. indigenous ruler, the permanent right to the villages which he held at the time, and thereafter no distinction has ever been drawn between the two classes. The Cis-Sutlej Sikh jagirdars have however never succeeded in identifying themselves with the people of the district. They still look back on the Manjha as their real home, and if they notice the Ambala people at all it is usually to recall the days when they had full license to oppress them, and to show too plainly what line they would take if those days should ever return. It is hardly too much to say that they are an aristocracy with no tradition but that of plunder, with little claim to respect as ancient line, aliens and foreigners still, and with no sympathy for the scions of an the people from whom they derive their revenue. These words are as true now as they were in 1887.

Though all political power was taken out of the hands of the jagirdars in 1849, Government scrupulously upheld their right to the revenue in perpetuity in accordance with the proclamation of 1809. The right was construed strictly both for and against the jagirdars, under a series of orders passed

between 1851 and 1856. The general effect of the orders was to constitute three separate classes of jagirdars, known as—

CHAPTER,1.C. The people

Origon of jagirdars.

- (1) Maior jagirdars,
- (2) Pattidari jagirdars, and
- (3) Zaildars or subordinate feudatories of No. (1)

The major jagirdars include nearly all the leading Sardars of the district, entitled to the revenue of a larger or smaller often a very large) group of villages. Government is to the reversion of this revenue in all cases on absolute failure entitled of heirs, and in most on failure of heirs tracing descent to a common ancestor alive in 1809. The exact position of these major jagirdars is not however clearly defined, and each case is liable to be re-opened at the death of the holder, though ordinarily there is little doubt as to the terms of succession by heirs. In practice the status of 1808-09, though not absolutely prescribed for guidance by Government, has almost invariably been referred to as governing claims of collaterals to succeed to large estates, the custom, of the family being referred to only to determine whether the estates should descend integrally or be divided among the nearest heirs. either in equal or unequal shares, what provision should be made for widows, and other points of the like nature. The really influential men among these larger Sardars are and family after family is chiefly noticeable frequency with which drink and debauchery have brought their victims to an early grave. In not a few cases it is an open secret that vicious lives have led to a failure of lawfully begotten heirs, and that extinction of the house, with the consequent lapse of the jagir to Government, have only been avoided through the extreme difficulty attending any investigation into the private affairs of the family—a difficulty which makes it almost impossible to ascertain the truth even where the facts obtain an open notoriety. Many of the families have however only one or two representatives, and it is a necessary though disagreeable part of the Deputy Commissioner's duties to watch the circumstances of the families closely.

The Major jagirdars

The origin of the minor fraternities known as pattidari Jagdirdars is similar to that of the larger Sardars. They are sardars and zaiidars, the lineal descendents of men who overran the country under the leadership of petty chiefs or who were summoned later from the Maniha to assist these chiefs in holding their own. Villages had been seized by them or awarded to them for maintenance according to the general custom, of 1760—1800, and when the existing position of all parties became crystallized by the transactions of 1809 to 1811, they were recognized as independent holders of the villages originally granted to them. It follows that the pattidars also have been in most cases given the status of 1809, that is, whether the present

The pattidari jagirdars and zaildars.

#### CHAT. I. —THE DISTRICT.

#### CHAPTER I, C.

The People.
The pattidari jagir-clars and zaildars.

holders are represented by one or two sharers or by hundreds, all representatives within the patti have rights of inheritance as collaterals from sharers dying without issue, provided that they and the deceased sharers can trace common descent from an ancestor living in 1809. Even so many of the shares have died out, and the corresponding revenue has lapsed to Government, and it is in this way that shared villages have become so numerous all over Ambala. It may be said broadly that these men have no aims beyond living on their jagir where it is large enough, and starving on it where increasing numbers in the family have reduced each share to a miserable pittance. As a rule, they own no land and look down on a life of agriculture. The best of them are those who have returned to their native land and taken to regular employment. Those who remain for the most part either cannot or will not enter the service of Government, and their greatest pleasure lies in stirring up useless dissensions among the zamindars.

It is the case that all the original pattis have obtained the status of 1809, but as a matter of fact many of the groups now classed as pattidari jagirdars are recorded with the status of later years. The explanation lies in the position of the third class known as zaildari jagirdars. The zails are jagirs now held by representatives of men to whom the villages in question were awarded by large Sardars, either before or after 1809, with less definite surrender of superior rights than in the case of the ordinary pattidars. The theory, and to some extent the practice, was that the Sardars could resume at will from their zaildars, and whether this was correct or not the zaildars recognised their inferior position at the time of the earlier investigations and were accordingly entered as such The practical difference between the zaildars and pattidars may therefore be stated by saying that when the whole or part of a zaildari jagir lapses on failure of heirs, the lapsed revenue goes not to Government but the major jagirdar concerned.

For reasons which need not now be followed up the status of zaildars was fixed in 1854 on the basis of the year 1847, and in case of lapse of the major jagir concerned the outstanding zaildars then become ordinary pattidars except that their status is still that of 1847 and not 1809. Further, when investigation was being carried out at the 1852 settlement it was found that many of the superior jagirs had lapsed without definition of the zaildars' rights. formal The orders passed were that the zaildars in such cases should derive their status from the date of year of lapse. The practice followed seems however to have been to allow the status of 1809 except in certain cases of recent lapse. It is these cases which (omitting minor complications) partly account for the appearance among the pattidari jagirs of certain pattis with the status of years other than 1809.

The total sum including- commutation now distributed among th different classes of jagirdars is as follows:

Major jagirdars

Rs. 2,97,159

The People.

The pattidari jagirdars

Pattidari do. ,, 2,80,258 Zaildari do. , 16,598

The rate of commutation paid varies in particular cases, Total jagir revenue but is usually one anna or two annas per rupee of revenue. A full detail of each class, showing the number of families and sharers in each jagir, is given in an Appendix, as it is often convenient to be able to refer readily to the particulars of a jagir. The major jagirdars usually hold their jagirs in not more than one or two shares. The pattidari jagir shares are much more numerous. The following table gives the figures by tahsils: —

Total jagir revenue and number of shares

and zaildars.

	gir revenue	VILLAGES IN WHICH HELD			TOTAL NUMBER OF		ct patties
TAHSIL	Total pattidari jagir revenue	Whole	Part	Total	Families	Sharers	Number of distinct patties
	Rs.						
Rupar Kharar Ambala Naraingarh Jagadhari Total	33,348 51,959 96,922 32,901 65,137 2,80,258	16 31 48 13 85 193	31 103 103 72 162 471	47 134 151 85 247 664	148 460 213 143 202 1,166	405 1,871 814 532 871 4,493	8 26 21 27 29 111

<sup>&#</sup>x27;A family in this statement means the group of descendants from the common ancestor living in 1809 or any other year on the basis of which the jagir status is calculated. As long as any descendant remains, the heirless shares pass to the remaining members of this family and not to Government. In the majority of cases the prospects of ultimate lapse to Government are now remote, and the result is that the number of sharers increases and the value of the shares proportionately diminishes with each successive generation. The following table shows the families and sharers classified according to

#### CHAP. I.—THE DISTRICT.

CHAPTER,1.C. The people

The annual value of their shares as ascertained (A) in 1889, (B)

In 1919 (less Pipli tahsil) ---

Value of shares and nuder.	4 annas to Rs.1	Rs .1 to Rs.5	Rs. 5 to Rs.10	Rs.10 to Rs.25	Rs.25 to Rs.50	Rs.50 to Rs.100	Rs. 100 to Rs.500	Over Rs. 500	Total.
Families 32	65	127	72	217	221	232	503	111	1,671
Shares 148	241	746	703	965	965	695	501	96	5,374
Families 14	41	07	132	124	137	196	384	131	1,166
Shares 35	303	283	1,105	991	595	525	506	100	4,493

I append a short account of each of the principal jagirdar being the order being that of the district list of *darbaris*. The early history of some of the principal families is given at adequate length in Massy's 'Chiefs and Families of Note and in such cases I do not repeat the pedigree tables.

The Buria Family

(1) The Buria family ranks first in the district, and is entitled to that place in view of the large jagir income enjoyed. During the long minority of Sardar Jiwan Singh, C.I.E., born in 1844, the estate was carefully nursed, but the Sardar fell into bad hands shortly after obtaining the management of his affairs, and under their evil influence the fine property to which he succeeded was almost irretrievably ruined. The Sardar again became a Ward of Court on the ground of natural incapacity for managing his affairs, and the affairs of the family gradually improved under the Court of Wards. Mr. C. E. Gladstone, Deputy Commissioner (1891-94) took a great interest in the welfare of the leading families and made every effort to relieve them from indebtedness. He was specially successful in the case of Buria.

Sardar Jiwan Singh died in 1893. His grandson Sardar Lachhman Singh was only three years old then. The estate therefore continued to remain under the management of the Court of Wards. The young Sardar was educated in the Aitchison College, Lahore, arid attained his majority in 1912, by which time the Court of Wards had cleared off the debts without alienating any portion of the estate. The Sardar has proved a capable manager of his affairs. He is an Honorary Magistrate with first class powers. His services during the Great War were conspicuous both in recruiting and in making liberal contributions to different war funds. He was created a Sardar Bahadur in 1914 and was given *ten* squares of land on the Jhelum Colony in 1917 and also a sword of honour for services in recruiting. He is a member of the Punjab Cheifs

'Association and of the Executive Committee of the Chiefs' College, Lahore, and Vice-President of the Managing Committee of the Khalsa College, Amritsar. He is a young chief of enlightened views and has raised his family status by contracting matrimonial alliances with ruling princes.

C.S.I., of Shahzadpur, (2) Sardar Jiwan Singh, born Sikh 1860, sole surviving is the representative a family in importance in the days of Guru Gobind Singh. which rose to which still recognised the Sikhs bv the title and is among of exploits Shahid (martyr) honour of the legendary a of former head of the family in the course his struggles with of Punjab. the Muhammadan Governors the Eastern The Sardar was married in 1884 to a sister of the Maharaja of Patiala. He holds large jagirs in the naraingarh and

Ambala tahsils and smaller assignments in the Pipli tahsil and Hissar and Ferozepore districts, and has made for himself a fine countryseat at Shahzadpur, where he kept up a racing stable. Though not taking any very prominent part in the affairs of the district, the Sardar has done credit to the careful training, which he received during a long minority under the Court of Wards, and he has so far managed his affairs with a success, which is unfortunately the rare exception among the leading jagirdars of Ambala. The headquarters of his jagir villages in Ambala tahsil are at Kesri, where he owns a large, though somewhat dilapidated, fort. He also large house in the Ambala Civil Lines, but resides the greater part of the year at Shahzadpur. The Shahzadpur property includes a considerable tract of jungle (Bir) with a little shooting. The Sardar has recently reduced his racing stud. He has two sons who are married to the daughter and sister, respectively, of the Raja of Bharatpur. The elder son, Tika Ham Singh, is a Major in the military service State. The younger son, Kaka Kartar Singh, lives at Shahzadof the Patiala pur. The Sardar was made a C. S. I. long ago and has been awarded a sword of honour for his recruiting services in the Great "War. He is a genial member of society and a successful owner of race horses.

CHAPTER,1.C.
The people
The Buria family.

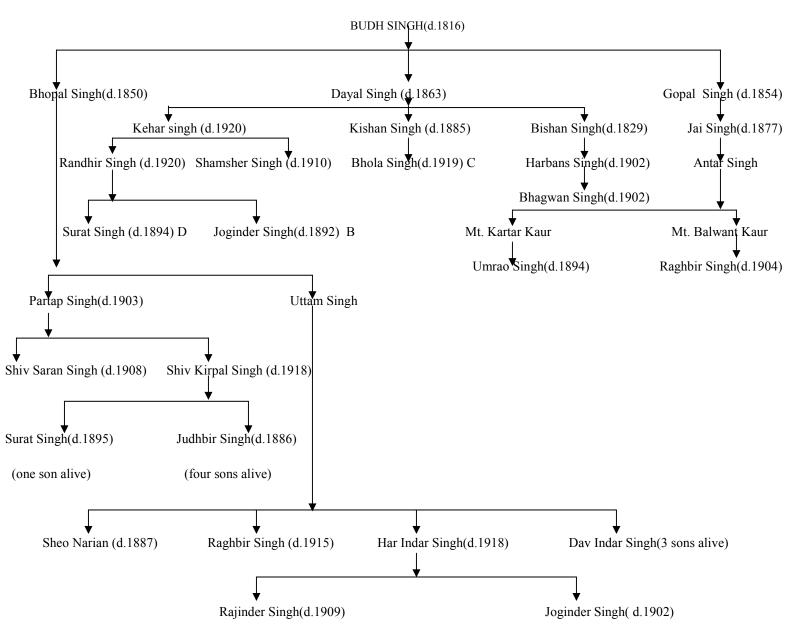
The Shazadpur Family.

### CHAP. I THE DISTRICT

# CHAPTER, 1 C. The people

The Singhpur's family.

# The Singhpuria Family



(3) The pedigree table given above includes the survivors of the main branch, of the great Singhpuria family, which holds large jagirs in the Kharar and Rupar tahsils. There is a separate branch, known as the Bhareli family, mentioned as No. (6) later on, which has no right of-collateral succession with the descendants of Budh Singh.

Budh Singh married three times and the jagir descends in the main'-family according to the custom of uterine inheritance (chundawand). Originally the jagir was divided into the six estates of Bela. Manauli, Bunga, Bharatgarh. The Bela line became extinct in Kandaula and Ghanauli. 1857, and that estate then merged in Manauli. The Bunga line became extinct in 1890, one-half of the jagir then lapsing the Ghanauli Sardars, one-third to the Kandaula representatives and one-sixth to the Bharatgarh branch. The heads of the remaining four lines at last settlement were as follows: —:

- (1) Sardar Autar Singh of Manauli.
- (2) Sardar Sharmsher Singh and Randir Singh of Bharatgarh.
- (3) Sardar Bhola Singh of Kandaula.
- (4) Sardar Utam Singh and Partap Singh of Ghanauli.

The whole of these Sardars have rights of succession as descendants of Budh Singh, possessor of 1809, the and as there representatives are good many surviving the prospect of Government ultimate lapse of the jagir to is remote, though it different probable more of the enough that one or lines mav become extinct. In "Chief's and **Families** of Note" is observed that during the half century family last the has distinguished been unfortunately its vices than its more for virtues. None of its representatives have been men of mark. even lived lives of ordinary respectability, Few have and there is no better typical instance of the rapid degeneration of character among the leaders of the Cis Sutlej Sikhs, where British protection has secured them in the enjoyment of large revenues, and left them without the necessity to work for their position, and without sufficiently strong inducement to uphold the honour of the family name."

A. Manauli. —It is unnecessary to follow out the fortunes of the family in great detail. Sardar Autar Singh of Manauli, who was the sole representative of the Manauli branch covering nearly half the total jagir of the family, was a minor under the Court of Wards ever since he was four years' old. He was a young man of weak constitution, and was afflicted with blindness, which proved incurable. He was married to a daughter of the late well-known Sardar Ajit Singh of Atari in the Amritsar District.

CHAPTER,1.C. The people

The Singhpura Family.

#### PUNJAB GAZETTEER,

### CHAP. I. THE DISTRICT.

CHAPTER,1.C. The people The Singhpuria He married a second wife from the Manshahia family of Patiala about two years before his death, which took place in 1896. He left a son Raghbir Singh from the first wife Sardarni Balwant Kaur. A son was born to the second wife, Mussammat Kartar Kaur, about two months after his death, but the legitimacy was not recognize by the district authorities. On the death of Raghbir Singb in 1904 the jagir lapsed to the reversioners. But Umrao Singh, the son from the second wife, succeeded in obtaining recognition as legitimate by a decree of the Chief Court passed on May 17<sup>th</sup> 1909. As he was a minor the management of the Court of wards continued. Umrao Singb has been educated in the Aitchison Chiefs' College, Lahore. He attained his majority in 1916, but the estate was not released on his own application as he felt incapable of managing it. It still continues in the Court of Wards. The Court has made large savings in cash for the ward besides purchasing 19 squares of land in the canal colony and lands and houses in Ambala. Mussammat Kartar Kaur died in 1919. Mussammat Balwant Kaur, the senior widow, is in good health. She has played a very important part in the fortunes of the family for the last thirty years. Umrao Singh has married twice into good families. Mussammat Balwant Kaur who has been domineering over the weakminded Sardar ever since his mother's death. The income of the estate has risen to us. 93,000 per annum, and has doubled in the last twenty years.

- В. Bharatgarh. —Sardar Sham she Singh died issue-1910. less Sardar Randhir Singh be Honorary in rose to an managed Magistrate and Civil Judge. He his property well, repaired the Bharatgarh fort and succeeded in clearing his debts. He died in March 1920. His younger son, Surat Singh, has passed the Entrance Examination the Punjab University.
- -Bbola died 1919. heavy C. Kandaula. Singh in leaving lapsed half Sardar Singh debts. His jagir has to Bhagwan of Kandaula and the other half to the Bharatgarh family.
- D. Ghanauli. —Uttam Singh's descendants heavily are Shiv debt. Judbhir Singh, son of kirpal Singh. doing in good work as Ghaggar Darogha, Neli Circle, Kharar tahsil.

The last gazetteer omitted to notice a branch of this family descended from Dyal Singh. Bishen Singh was the eldest son of Dayal Singh and died in 1879 leavin one son, Harbans Singb, who died in 1902. His son, Bhagwan Singh, born in 1902, is a minor still and is studying in the Aitchison College, Lahore.

## The Kotaha Family

(4) The Kotaha Sayyad family is one of the very few in the district which had attained a position of importance before the Sikh invasion of 1763, and which was strong enough to

### CHAP. I. -THE DISTRICT.

hold its own against the invaders. The property now consist of jagir revenue from a number of villages in the plains of tahsil Naraingarh *pargana* Kotaha, and from nearly the whole of the villages in the Morni hill ilaka with proprietary right in many of the jagir villages in the plains and extensive rights in the Morni jungles, commonly known as the Morni forest. The jagirdar, usually spoken of as the Mir of Kotaha, also enjoys a perpetual pension of Rs. 400 a year, granted in 1850 in return for the surrender of the right to levy transit duties within the limits of the Morni tract.

The original rulers of Morni as far back as tradition reaches were certain Rajput Thakurs, who held it parceled out in 14 small estates. Each of these estates was called a bhoj. The sub-division thus effected exists to the present day. The bhoj is still the unit of sub division and each still retains much the same boundaries which it had in the old Rajput times. The Thakurs owed allegiances to the Raja of Sirmur, but at last appear to have asserted independence, whereupon the Sirmur Raja called in the aid of some Rajput adventurers from Hindustan. Kataha was subdued, and made over by the Raja to Pratap Chand, one of his Rajput allies, to whom he had given his daughter in marriage. Partab Chand's family held Kotaha for 11 generations. The Nahan Raja then attempting to oust them, they procured help from Delhi. The leader sent to their relief was Hakim Kasim Khan. He expelled the Sirmur Raja, but unsurped the power for himself. These events took place about the middle of the 17<sup>th</sup> century. Kasim Khan's descendants ruled Kotaha for about 100 years, but were at last ousted by the Sirmur Raja, who once more obtained possession, and held it until the beginning of the present century. He then in turn was ousted by the Gurkhas, who held possession for nearly four years. The followed the Gurkha Campaign of 1814-15, which placed the whole of Sirmur at the disposal of the British Government. Kotaha was bestwed upon Mir Jafir Khan who then represented the family of Kasim Khan in consideration of his ancient title and certain service which he rendered during the war.

The following are the terms of the Sanad presented to the Mir on 26<sup>th</sup> October 1816 by General Orchterlony on behalf of the Governor General, conferring the Morni tract upon the family:-

"WHEREAS by the Grace of God the whole body of the Gurkhas has been driven out of this country and all the place belonging to this district having been brought under the British Power, the old places of the many ancient Rajas who had lost their rule and estates by the Gurkha tyranny have come by the generosity of this Government in consideration of the Rajas' priority and possession under the head of gratuty(bakhshish). Therefore by the order of His

CHAPTER I, C. The People

The Kotaha Family

CHAP. I. PUNJAB GAZETTEER, -THE DISTRICT.

CHAPTER I, C.
The People.

The Kotaha family.

Excellency the Governor-General of India, the taluka of. Morni, including- the fort and the villages appertaining thereto as detailed below and three (3) Saver Chaukis and the income from fairs of the shrines of Bhowani (goddess) in. Tilokpur and Samlotha, besides the collections from the lands of Tilokpur situate in the low country (des), together with all description of rights or interests, outer and inner (kharji and dakhili), which were in the hands of the Gurkha karindahs have been restored to and established in the name of Mir Muhammad Tafar Ali Khan Sahib of Kotaha in permanent tenure, generation after generation and issue after issue. The said Mir Sahib ought to consider this document as a genuine Sanad and take possession of his villages, and taking care not to encroach upon the territories of others, he should heartily employ himself in settling down the people and awarding justice to all complainants, and return thanks for this bounty by zealously submitting to and obeying The orders of the British officers with great constancy.

" And whenever a disturbance may take rise, he should attend himself with his present forces for Government service, and should not disobey orders for procuring Begaris as is practical, from his ilaka, such as may be required on the occasion, and that it is incumbent and proper upon himself to construct such roads within the precincts of the taluka of Morni for the passage of a eart, as may be considered requisite.

'Than the above-mentioned matters no further demand of *Peshkash* (present) or *nazrana* (offerings) will be made from him on the part of the British officers, at any time.

"The arrangement of the subjects in the said taluka will be that they shall consider the said Mir Sahib as the permanent proprietor of the taluka. generation after generation, and shall omit nothing in paying the proper revenue, increasing the cultivation, showing submission and obedience and other-manners becoming the capacity of ryots. In this matter they are severally enjoined."

(NOTE.—This is the extant translation of the Sanad which is commonly referred to by the Mir, and it is sufficiently accurate for purposes of reference. It is followed by a list of the *bhojes* and hamlets, which is not worth reproducing.)

The recent history of the Mir's family is rather curious, and

without dwelling unduly on his past troubles it is necessary to state the facts briefly so that the exact position of affairs may be understood. In the Mutiny the then Mir, Akbar Ali Khan, grandfather of the present jagirdar, fell under grave suspicion of giving assistance to bands of rebels passing through Naraingarh.

giving assistance to bands of rebels passing through Naraingarh. It is probable that in the general confusion of the time the extent of his actual complicity was somewhat exaggerated. This at any rate was the

Recent history of the Mir's family

# Ambala District.


CHAP. I. —THE DISTRICT. 71

opinion strongly held by Mr. Melvill, and put forward by him shortly afterwards in a memorandum which is still in existence. The time was not however one for nice distinctions of right and wrong, and severe punishment was The Mir's forts at Kotaha *in* the plains and Morni promptly ordered. were destroyed, and his entire jagir in the hills and plains was reduced by two annas in the rupee, to be thence- forward levied as commutation dues from which he had been previously exempt under special orders of the Government of India. In 1864 the Mir unfortunately came again under the severe displeasure of the Government on a charge and on an attempt to partially rebuild his fort at Kotaha withof conspiracy, out permission. He narrowly escaped resumption of his jagir, and was banished from the district, being forbidden to reside either at Morni or Kotaha, and his whole property in Naraingarh was brought under direct official management. It is satisfactory that on a further enquiry made in 1876 the Government was able to cancel the sentence of banishment and to sanction the restoration of his property. The orders were communicated in 1876, but as a fact the property was not, finally restored till In the meanwhile Mir Bakar Ali Khan who was not directly concerned in his grandfather's trouble, had settled in the Bulandshahr district of the North-WestProvinces, and had there inherited a large zarnindari property Bulandshahr, Aligarh and Budaon districts. He elected to reside permanently in the Bulandshahr district, and was rewarded with the title of C. I. E. for his services consideration of the special circumstances under which the there. Morni tract was acquired the jagir revenue of the ilaka was exempted from commutation for military service under orders of 1850 and 1852. In 1858 these orders were revoked in consequence of Mir Akbar Khan's misbehaviour, and the usual commutation tax at two annas per rupee of revenue was levied until 1892, when the tax was again remitted. The exemption does not apply to the Mir's jagir villages in the plains of Naraingarh, which are held under the general terms covered by the proclamation of 1809 and subsequent orders in force for the Ambala district as Mir Bakir Ali died leaving two sons and was succeeded by the elder Mir Jafar Ali Khan, who is the existing jagirdar. Soon after his succession to the jagir he fell into the hands of evil councillors and contracted large debts. He would have lost the whole of his property in this district if the Court of Wards in the United Provinces had not interfered. It took the estate both here and at Pindrawal, Bulandshahr district, under its management The income in Ambala has considerably increased. The debts are still large and will take a long time to clear off. The Ambala portion of the estate pays Rs. 23,000 annually towards the liquidation of the debt. The Mir's extravagance is still only limited by his inability to raise loans. son Mir Akbar Ali Khan is a youth of promise.

# CHAPTER,1.C. The People Recent history of the Mir's family.

CHAPTER,1.C. The people The Sohana and Manakmajra Family (5) The Sohana family is another of what may be called the indigenous families of the district, having been firmly established before the Sikh invasion of 1763. The Sardar of Sohana holds an almost unique position among the principal Sardars of the district as a real leader among the people, being himself a Baidwan Jat and the hereditary head of the prosperous tribe of Baidwan Jats who occupy the more important of his jagir villages.

The pedigree of the family is as follows: —

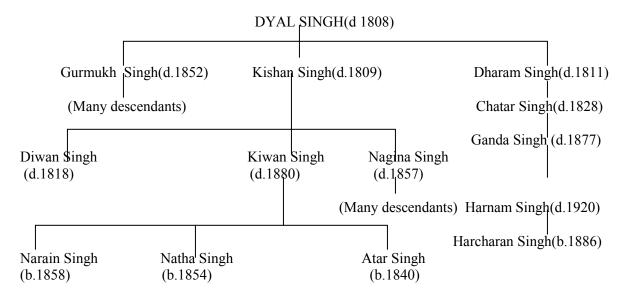


The jagir is divided into two branches. Sardar Bhagwant Singh represent the senior line at Sohana and Sardar Narain Singh the junior at Manakmajra. Sardar Bhagwant Singh was an excellent specimen of the better class of Sikh jagirdar. He lived an old fashioned life in his fort at Sohana held powers as an Honorary Magistrate and Sub-Registrar and used his powers on the whole with discretion and good effect. The Baidwans are a strong, turbulent set of men and is was fortunate that they had at their head a man who was capable of exercising much good influence in the country, and capable of exercising much good influence in the country and who really represented the people from whom he derived his income. He died in 1896 and his son Brij Chnad Singh in 1904. The branch is now represented by Dev Indar Singh. He is acting as Assistant Manager of his own estate, which is under the Courts of Wards. Gurbakhsh Singh has passed the Entrance Examination recently and is a promising youth.

The junior branch is represented now by Joginder Singh who is also a minor. He and his uncle Raghbir Singh are both studying in the Aitchison Cheifs' College Lahore. Jagmir Singh is an Excise Sub Inspector.

(6) Sardar Bahadur Bhagwant Singh of Bhareli in the Kharar tahsil represent a minor branch of the Singhpuria family which has been already mentioned. He holds a large jagir in a detached block of villages situated round Bhareli. The Family has now no direct connection with the main Singhpuria branch, and there is no right of collateral succession between the two. The Sardar manages his affairs with a strong hand and does credit to the training he got as a ward. He is an Honorary Magistrate too at Bhareli. His eldest son Teja Singh ahs married an heiress of the Majitha family.

The Bhawani family (1) The present position of the Kharar and Maloa families is explained by the following abbreviated pedigree table:—



Sardar Harnam Singh, the present head of the family, holds the Kharar jagir of about Rs. 7,000 a year. The remaining descendants of Dyal Singh, some twenty in number divide the Maloa jagir of about Rs. 4,200 in fractional shares, and hold other property in the Jullundur, Hoshiarpur and Ferozepore districts. Most of them live in those districts, but some few of the Sardars reside at Maloa in the tahsil Kharar. There is a long standing dispute in the family. The Maloa Sardars claim the right of succession to the Kharar jagir as collaterals descended from Dyal Singh, who was alive in 1808, but the right has never been formally recognised, and in the event of the Kharar line becoming extinct it would probably be held that Dyal Singh could not be considered the possessor of 1809, and that the Kharar jagir would consequently lapse to Government. There is now no immediate probability of failure of heirs to Sardar Harnam Singh, and the question of succession may therefore never arise. It may however be noticed, in case the matter should ever require a decision, that a claim on the part of the Maloa Sardars should be scrutinised very closely, and would probably be found untenable.

Sardar Harnam Singh is a quiet, well disposed gentleman living at Kharar. He is an Honorary Extra Assistant Commissioner.

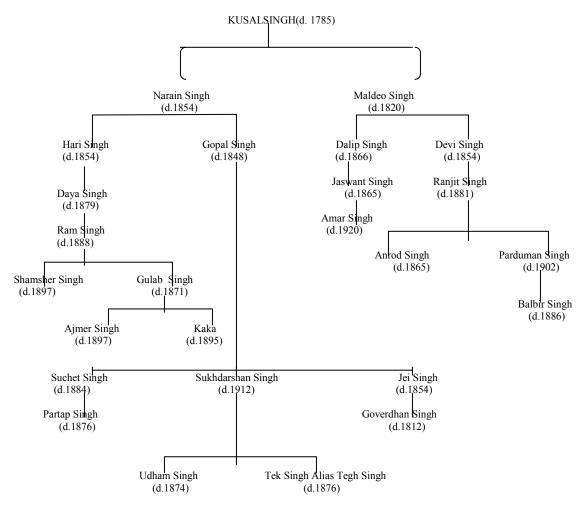
Tl\ere is not much to be said in favour of the Maloa Sardars. Sardar Atar Singh of Maloa stood high in the district Darbar list though his actual jagir share in Ambala was under Rs. 400 a year. His son Sardar Bhagwan Singh is manager of the Garhi Kotaha Estate under the Court of [Wards.

(8) Excluding villages held by the Mir of Kotaha nearly the whale remaining revenue of plains villages in the Kotaha family •pargana of tansu Naraingarh is assigned to a large family of Rajput Sardars having its headquarters at Ramgarh. This

The Ramgarh family

CHAPTER1,C.
The people.
The Ramgragh
Family.

family also was established in the district before the Sikh invasion of 1763. It has no direct connection with the Rajput villages of Naraingarh, and claims relationship with the higher caste Rajputs of the Simla Hill States. The pedigree is as follows:—



The branches of descended from two main the family, Maldeo Singh and Narain Singh, quite distinct. Mian are as Kusal Singh died before 1809. head of elder The late the rather branch, Mian Parcluman Singh, received a-third over of the total jagfr. There about this family are special orders recognising the right of primogeniture. The younger Singh, brother, Sardar Anrod entitled maintenance jagfr only. The remaining divided the revenue was among following Sardars :—

- (1) Amr Singh of Dhandarru.
- (2) Govardhan Singh of Kishangarh.
- (3) Sukhdarshan Singh and Suchet .Singh of Khatauli.
- (4) Shamsher Singh and Gulab Singh of Rarngarh.

Sardar Amr Singh's right to a share in the jagir was not usually recognised in the family, though the case was derided by Government in his favour when the dispute arose..

Sardar Govardhan Singh's jagir includes the revenue of Bharal in *Bhoi* Mator of the Morni ilaka, the only of the Morni tract of which the revenue is not enjoved Mir of Kotaha or his sub-assignees.

CHAPTER1,C.
The people.
The Ramgragh
Family.

Most of the Sardars were respectable men, but Mian Parduman Singh alone took a prominent position in the country, exercising powers as an Honorary Magistrate and Sub-Registrar. The family holds itself aloof from the people of the district in virtue of its connection with ruling families in the Hill States. It is the only family of this class anywhere in Ambala.

Mian Anrod Singh, who is now the head of the family, is an Honorary Magistrate with 2nd class powers and is also a Sub-Registrar. He is an old fashioned gentleman of retired habits. The family still maintains its exclusiveness and prizes matrimonial -connections with Hill States.

Ajmer Singh was a ward till 1918. Udham Singh is a Sub-Inspector of Excise in the Kangra District.

The other Provincial *darbdris* of the district are Sardar Bahadur Sardar Jwahir Singh Mustafabad and Sardar Bahadur Sardar Shamsher Singh of Mianpur in tahsil Rupar. They hold considerable jagir, but there is little to notice about the family history. They are descended from the Cis-Sutlej invaders of 1763.

The only non-jagirdar on the list of Provincial *darbdris* is Rai Bahadur Raja Joti Parshad of Jagadhri. He owns considerable landed property in the Ambala and Saharanpur districts in both of which places he is Government treasurer as well.

Of the jagirdar families the Jharauli, Dyalgarh, Purkhali and Mianpur families were not formerly recognised among the 34 leading houses of the district. The distinction has long ceased to be anything but nominal, but they are for this reason classed as pattidari jagirdars. The Purkhali jagir lapsed to Government.

The Mianpur jagir (No. 18) was originally a subordinate feudatory (zail) of the great Sialba estate which lapsed in 1866, and as such holds status from the year 1847 instead of 1809.

In addition to the above the list of major jagirdars for the district (Statement A of the Appendix) comprises the relatively unimportant families of Saran in Jagadhri and Dhanaura Labkari in Pipli, together with a detail of jagir shares held in Ambala by the Sardars of Lodhran in Ludhiana, and Arnauli Sidhowal in Karnal. Some notice is required lastly of the Bhabhat jagir in tahsil Kharar. This jagir stands on a footing of its own, having been granted as a reward for mutiny services

### CHAP. L THE DISTRICT.

CHAPTER1,C.
The people.
The Ramgragh Family.

Leading groups of pattidari Jagirdars to Raja Bahadur Singh of the Kuthar State in the Simla district, and is consequently exempt from commutation tax. The present holders are Sardars Basant Singh and Govardhan Singh.

Many of the pattidari jagirdars (Statement B of the Appendix) have large jagir incomes, but comparatively few hold a position of such importance in the district as to entitle them to mention among the leading families. The Pathans of Khizarabad in Jagadhri, the Rajputs of Burail in Kharar and the Baidwan Jats of Bakarpur in the same tahsil are the principal groups of jagirdars whose connection with the country dates from, the period before the Sikh conquest. The minor Sikh jagirdars are counted by thousands, but as they are for the most part mere. Jagirdars without proprietary rights in the land they have neither the means nor the inclination to take any prominent part in the affairs of the district.

Of the leading men other than jagirdars there are very few, and it is often a matter of some difficulty even to find a duly qualified headman to fill the post of inamdar or zaildar. There are few large landholders, and such as there are have usually burdened their estate with a heavy load of debt, making it now impossible for them to take that position in the country to which they would otherwise be entitled by the previous history of their families.

Raipur faimily


(9) The Sardars of Raipur in Naraingarh represent a very ancient family of Raiputs. The head of the family takes the title of Rao and is recognised head of the Hindu Chauhan Rajputs of Naraingarh. In former times it held a very strong position in the district, but many of the Raipur villages were seized by the Sardar of Shahzadpur in or about 1763. The family still holds large mafi assignments (lahnas) or fractional shares in the jagir revenue of a number of villages in Naraingarh, in addition to the jagir of the Raipur proper, and it also owns the whole village of Raipur, but it has become heavily indebted in the endeavor to keep up appearances without the necessary means. The representatives of the family are Sardars Baldeo Singh and Jaideo Singh, the custom of primogeniture has been adopted in the family and Baldeo singh was declared heir to the jagir estate. He was born in 1875, and his cousin Jaideo Singh in 1873. The property is difficult to manage well as it is widely scattered and heavily encumbered. It was taken under the management of the Court of Wards during the minority of Baldeo Singh. He was released from the Court of "Wards for a short time but once more encumbered the property by his extravagance and the estate was again taken under the Court of Wards. The Rao has ruined his health by his exmanagement of the cesses. Both of his marriages were in the ruling families of hill Rajputs. The indebtedness amounts to Rs. 46,500 and

the income to Rs. 19,000 per annum. His cousin Jaideo Singh quarrelled about maintenance and succeeded in getting two villages for himself. He sold off one of these villages and is trying to sell the other.

# CHAPTER,1.C. The People

(10) The survivers of the Pathan family of Kotla Nihang in tahsil Rupar are connected as follow:

The Kotaha Nihang family



There are other descendants of Bhikan Khan living in Kotla Nihang, who do not share in the jagir through failure to trace legitimate descent. The family holds extensive proprietary rights in villages lying under the low hills of Rpar. The jagir is now divided in the proportion roughly of two-thirds in the line of Muhammad Alam. Khan and one-third in the line of Faiz Muhammad Khan, special orders having been laid down to regulate the succession after a prolonged dispute in 1872-73 (Punjab Government No. 318, dated 5th March 1873). The family was much divided against itself and was conspicuous mainly for its tendency to engage in useless litigation. It must formerly have been of some importance to be able to hold its own against powerful enemies in the Singhpuria and Rupar Sardars.

There is no love lost between the representatives of the branches two of the family, Muhammad Ishaq Khan and Yusaf Ali Khan. Both have improved their circumstances. former by 8 the a grant of squares from the Government the latter by economy and wise management of his property. of Muhammad Ishaq Khan member the Bench of was a Honorary Magistrates Rupar for The some time. bench has now been abolished.

### CHAPTER II.

## ECONOMIC.

**SECTION A.** —AGRICULTURE, ARBORICULTURE AND LIVE STOCK.

### CHAPTER,1I.A.

Agriculture Arboriculture and Live Stock

The system of husbandry

The soils.

The district includes a great variety of soil, and agriculture is carried on under widely different conditions in different parts, but throughout the greater part of Ambala the regular two-year course of agriculture prevails, land lying fallow for a whole year and then being cultivated for two successive crops. The benefits of the long fallow are well understood, and it is only in the exceptional circumstances of irrigated lands, or of an unusually favourable rainfall, that the practice is departed from. been comparatively little change of system in the last forty years. The demands of the export trade have led to some increase in the area grown with wheat and cotton, the latter in the Kharar tahsil especially, and the tendency of fixed cash assessments has been to encourage ally the more valuable crops, such as sugarcane, tobacco, poppy, vegetables and spices. All these however, require specially favourable conditions of soil and industry, and the area on which they can be grown is necessarily limited. The great, mass of the people still depend on the staple grains and pulses, wheat and gram in the spring harvest and maize, rice, moth, and mash in the autum, together with a large chari crop grown as fodder for their cattle. Almost the only agricultural implement which has been accepted by the people improvement on the traditional methods of their fore fathers is the small iron roller sugar mill originally introduced from Behar about forty years ago. There was for a long time much opposition even to this, in spite of the ease with which it is worked as compared with the wooden mills (belna or kolhu) formerly in use. But it is universally accepted now.

The soils most commonly recognised by the people are highly manured homestead lands (niai), loam (seoti), clay (dakar), very stiff clay used for rice cultivation only (dahr), flooded land (sailab) and sandy soil (ret or bhur). There are many other local terms indicating various degrees of fertility, but these represent the principal classes of land on which crops can be grown without irrigation. The land irrigated by wells is all alike called chain, whether irrigated from Persian wheels, the leather bag (charsa) or small hand lever wells (dhingli). Where the soil is much damaged by sand blown up from sand drifts or the beds of hill streams it is said to be *urar mar* and where damaged by surface drainage or ravine cutting (as is very commonly the case in Ambala) the term used in *darar*.

### CHAPTER II.A

Agriculture Arboriculture and Live Stock

Irrigation.

Manure and rotation of crops.

The small extent of irrigation in the district, whether from wells or stream, has been previously described. The only part in which wells are extensively used over any considerable area are the uplands of the Rupar tahsil.

In the Rupar Dhaia the wells are deep and expensive to work, involving- much labour to both men and cattle, but the water-supply is good and the irrigation of great value, especially for the wheat and sugarcane crops. The charsa is used exclusively. Many of the wells have two runs and are worked with complete double sets of apparatus. Strong cattle are required, and have to be obtained from the great cattle raising country of Sirsa and Hissar. A good pair of well bullocks, fully grown, will cost at least lis. 120 to Rs. 150, and being such, valuable property they are very carefully looked after, it is a common practice for a number of villages to combine together to send down a party to the Hissar cattle fairs to buy up as many bullocks as are required, and they gratefully acknowledge the benefit it is to be able to do this without running the serious risk of thefts on the way back, which had to be encountered in former times.

The following description of the use of manure and the system of rotation of crops as practised in the district was furnished for the Famine Report of 18T9 (page 256). —

"On land constantly manured the average weight of manure per acre is 300 maunds; on land occasionally manned 350 maunds per acre every fourth or sometimes every fifth year.

generally Land cropped with wheat has lain fallow since last rabi crop or on dry lands since the penultimate kharif; it is many as eight times, and never loss than five ploughed very often, as wheat land is 'closed," as it were, times. In October after ploughing, with the sohaga. i.e.. hushed and rolled and left till sowing time in November. For gram agriculturists are nearly so particular; not land is not ploughed often, and hard rice land is used. Barley is cultivated like wheat. "Wheat and barley land is often cropped with sugarcane and cotton afterwards, lying fallow after the rabi harvest in April till sowing time, which for cotton would be in Asar (June), or for sugarcane till the following March, in which case the land will have had a rest of nearly twelve months. After a grain crop the same land is generally cropped with rice, and in the same way gram may Where sugarcane is grown, the follow rice. land, as explained before lies fallow all through the kharif; it is ploughed a number of times more, even, than wheat land. In barani land there is usually a two harvest (i.e., a whole year's) fallow before and after a cane crop. After ploughing in October the surface soil is closed up and smoothed across with the sohaga for the entire cold weather, and in March the sugarcane is sown: after every successive shower of rain it is weeded and earthed up. Among kharif crops, cotton land is ploughed in the cold weather, and it is sown in June. It does not particularly matter when the other kinds of kharif crops, such as makki, jawar. Bajra, are sown, and the land does not require much previous ploughing. "As regards rests to unmanured lands, wheat land is commonly cropped with *chart* at once after a wheat crop and then lies fallow for a whole year, and rice land and sugarcane land also are generally left fallow afterwards, or during the cold weather season, though if there is an early crop of rice, owing to the favourable and seasonable rain, land cropped with rice is not infrequently cultivated with gram;

#### CHAP. II. —ECONOMIC.

### CHAPTER.1I.A.

Agriculture
Arboriculture and Live
Stock

Manure and rotation of crops

**Important Crops** 

Rice

but, except on *khadar* land near hill streams, gram on rice land is a catch crop. The only particular difference in treatment of manured and unmanured and irrigated and unirrigated land is, that irrigatedland which has been manured will be ploughed much oftener than unirrigated land which has not been manured, but there will not be any material difference in the rotation or succession of crops."

To add to this description it is only necessary to say that the ordinary peasant thoroughly understands the value of manure, especially for his irrigated lands. His difficulty is not so much that he will not use it, or dislikes the trouble, as that it simply is not to be had when once he has exhausted his slender share of the village heap. The one substance which lies at his door, and which caste prejudice forbids him to use, is bone dust. A familiar sight at every Railway station is the pile of bones collected for exportation. The only use to which bones are put in the villages is for the decoration of the *Chuhro's* pig-stye, a very frequent object all over the district, much to the iscandal of the worthy Muhammadan to whom the village pig *(bad)* is a constant eyesore.

The conditions under which the important crops are grown in this district, the agricultural calendar followed and the implements used by the peasants are the same as in the neighbouring districts of Ludhiana and Karnal. The Ludhiana system is identical with that of the corresponding parts of the northern tahsils of Ambala and the Karnal system with that of the south of the district. Since the cultivation of poppy has been stopped the rice is the only crop in the Ambala district which is less common in other districts of the Eastern Punjab.

The rice grown in Ambala is of several kinds, both fine and common. Fine rice is planted out from a small plantation when the seedlings are a few inches high, while the varieties are generally sown broadcast. The yield from fine commoner rice is much the heavier of the two and the grain sells at least 20 per cent, dearer. The fine rice most generally grown is *ziri* or chahora. Irrigation is not usual in the case of crop is therefore liable to serious risks from a break in the rains, ziri. and the opportune but when the rains the outturn is very are Chahora is grown in the Neli circle of the Kharar tahsil and in the Morni hills. The crop is irrigated by ducts from the Ghaggar or hill streams and is always highly but the drawback in this case is that the tracts where it can remunerative. be grown are very unhealthy and there is a difficulty in getting enough hands to cultivate properly. Altogether some 20,000 acres of fine rice are grown in the district as against 100,000 of common rice. The varieties of the latter are endless. Those most generally grown are sati (a coarse red rice) and 'dholu. The crop is never irrigated, and only does well about one year in four, when it gives good returns. In the other three years there is likely to be at least one in which the crop

fares more or less completely from drought or floods, and it is always a capricious crop even at the hest of times. There are large areas of very stiff clay soil in the southern tahsils which' are hardly ever cultivated with anything but rice, hut where the clay is not hopelessly stiff or choked with coarse grass the rice crop may be followed by gram.

Many crops are grown in the Morni hills which are not found elsewhere in the district. The commonest are the cereal "mandua" (eleusine corocana), the pulse kulthi (dolichos uniflorus) and the tuber kachalu (arum colocasia). By far the most valuable of the hill crops are the edible sugarcane (ponda), and the ginger (zingiber officinalis). (Ginger is an expensive crop to grow, costing some Rs. 100 an acre for seed alone, but the gross produce is seldom worth less than Rs. 250 an acre and in a good year may fetch a much higher price. The crop requires high cultivation, and will probably be followed by rice in the next two years. It is grown in very small patches, as few families can afford the outlay or command the labour necessary for cultivation on a large scale.

The following table shows the average yield of the principal crops of the district as ascertained from a number of produce experiments carried out in the course of the revised settlement of between 1883 and 1886. The yield is stated in sers *pakka* per acre

: —

Сгор.	Tashil Ambala.	Tashil Khara.r	Tashil Rupar.	Tashil Narain - Garh.
Weat	249	282	336	360
Gram	184	250	231	
Mixtures of wheat, barley and <i>Gram</i>	369	363	364	280
Fine rice	345	376		
Coarse rice	290		333	350
Maize	371	476	470	398
Mash and mung	139	167	166	125

The Government standard of area now in force in the Area standard and district is a *kacha* bigha of 5/24ths of an acre or 1,0081/3 square yards. The zamindars themselves commonly use a somewhat smaller *kacha* bigha roughly equivalent to one-sixth of an acre. When stating the produce of their fields they always express it in terms of *kacha* maunds to the *kacha* bigha. The maund used by them contains about 16 sers *pakka* and as the bigha they refer to is about one-sixth of an acre, and outturn of one maund

### CHAPTER II, A.

Agriculture
Arboriculture and Live
Stock
Rice

Morni hill crops; Singer, &c.

Average yield of Crops. Production And consumption of Food graim

Area standard and Yield.

82

### CHAP. II. —ECONOMIC.

CHAPTER,11. A Agriculture, Arbori culture and Live Stock.

Area standard and yield

Causes of injury to crops,

A. to the biglia is roughly equivalent to 100 sers pakka (206 lbs.) Agriceulture, arbork' to the acre of yied given above are averages culture and experimental parts of the tahsil and with Stock variety of soil and season. A very fine wheat croch such as that. Grown in parts of the Rupar Bet will yield as much as 700, sers say 22 bushels to the acre. On the other hand, a large proportion of the area returned as under crop in the district is very poor, yielding perhaps 150 to 300 acre. On a broad general average it would not be safe to estimate the sers to the outturn of wheat on the total area under crop in an average year at much above 250 to 300 sers, or say 8 to 10 bushels, to the acre. The average consumption of food per head has been already noticed. It is believed to have been overestimated, but on the figures given a rough estimate of the total production, exports and imports was framed in 1.878, and it was tated (page 151, Famine Report) that an annual import of some 2,985,500 mauns was required to supplement the local production, consisting of rice the Jumna, and of wheat, maize, gram, and other pulses from from across the Punjab. The total population of the district is now nearly the same as when that estimate was made. The estimate was based on a population of 1,035,488 as against 1,033,427 by the census of 1891.

If the crops are not carefully watched when ripening some considerable damage may be done by pigs and deer in the plain and monkeys in the hills. These larger animals are however at any time much less destructive than the caterpillars and insect attack the blights which the growing crops, and white-ants which infest the soil in many parts of the district, eating roots and doing much injury to the. rabi crops especially. .Field rats only make their appearance occasionally. There plague of the was a perfect them in 1883, a very dry year, done bv them the cotton The damage to crop was enormous. climbed the plants just the cotton coming rats as into was season, destroying the cotton in the buds to get at the seed. and the fields were dotted over with little heaps of debris. but strangely enough there hardly sign of of the was a return pest in later years. Of calamities other than those due to animal life the most be feared are floods and hailstorms. to does little If timely rost harm except to cotton. in has fallen June the cotton will have been sown at the proper December season and the picking will be over by the end of before the first week in January, excessive cold sets in. If or till however the rains late sowings cannot he effected are July pickings through January and February, and the go on the extreme cold will then do considerable harm to the crop. more less failure The crop tolerably certain to be of a is or unless sown by the 10th of July at latest, and every dav's delay beyond that means serious loss in the outturn. Lightning is believed to have an injurious effect on crops coming into dower both in the spring and autumn harvests. Gram

is said to be specially liable to this risk from the violent thunderstorms which are not uncommon in the early spring. The prudent farmer will insure himself from the risk by sowing a thin line of linseed round his gram fields, and the small blue flowers of the linseed may be confidently expected to protect the gram from injury much in the way that the necklace of blue glass beads hung round his pony's neck wards off the evil eye.

CHAPTER II, A. Agriculture, Arboriculture and Live Stock.

Khaki cotton experiment.

The cotton crop is of so much importance in the district that it' is worth while giving a few figures showing the results of is some experiments carried out with great care in 1887, with a view to ascertaining whether natural khaki coloured (nankin) cotton should be introduced as a new staple. Ten sers of seed were sown in all, in two lots. Five sers were sown on the June in 2 ½ bighas, or 0-52 acres of irrigated land at Oind in Rupar, and five on the 5th July in 4 bighas, or 0-83 acres, at Kurali in Kharar on unirrigated but manured land. experiment yielded 182 sers of cotton in 19 pickings between the 1st November and 4th February, and the Kurali experiment 148 sers in 23 pickings between the 13th November and 21st February, giving an outturn of 350 and 179 sers, respectively, per acre for irrigated and unirrigated land. The very much heavier yield in the irrigated land was due not so much to irrigation after the crop was sown, as to the fact that the command of water enabled the experimenter to sow three weeks earlier in the one case than the other. The total produce of 330 sers pakka yielded the following results by ginning:—

	Cotton	Seed
Actual, in sers	 78	252
Equivalent per acre, in sers	 58	188

At the harvest prices then current the value of the gross produce was R.s. 31 per acre (Rs. 19 for cotton and Rs. 12 for seed), from which, would be deducted at ordinary rates Rs. 3 for cost of picking and Rs. 6 for ginning, in addition to the cost of cultivation. The cotton was a fine, strong plant with good fibre, and made up well as coarse cloth, but the net result of the experiments was to show that the staple would Government decided that it could not take be popular. place of dyed khaki cotton for army purposes, and the zamindars themselves preferred the ordinary cotton of the country. firstly, on account of the colour, secondly, because the nankin cotton took from 15 to 20 days longer to come to maturity, and, thirdly, because ordinary cotton yields on ginning about one-third cotton to two-third seeds, as against one-fourth cotton to threefourths seed with the nankin variety. These objections were undoubtedly fatal, and further experiments were not attempted. More recently experiments have been tried with Nagpur, Egyptian and American cotton, the latter with good results as regards outturn.

### CHAPTER 11, A.

Agriculture, arboriculture and Live Stock.

Arboriculture and forests.

Kalesar Forest

Table No. XVII shows the whole area of waste land which is under the management of the Forest Department. The following note on the forests of the district was kindly furnished by Mr. Down, of the Forest Department, in 1883:—

"This forest in the Ambala district, consisting of 11,829 acres, is situated on the right bank of the river Jamna near the heads of the Western Jamna Canal, and about 32 miles north of the Jagadhri Railway Station. It is bounded on the north and west by the territory of the Raja of Nahan, on the south by the territories of the Raja of Nahan and of the Sardar of Kalsia and village lands of Khizrabad and Lala Bansi Lai, and on the east by the lands of Kalesar. The Kalesar Government forest lies principally between two low ranges of Siwalik hills running west from the Jamna. The valley is about nine miles long and is narrow, being about 1/2 miles broad at the east end, and gradually decreasing towards the west. The forest in the valley is divided by a broad water-course called the 'Suk Rau,' which carries off the drainage of both ranges into the Jamna.

"The growth in the valley is *sdl* with a slight mixture of miscellaneous trees. The inward slopes, however, are 3/4 miscellaneous and, 1/4 *sal barkli (Lagerstraemia parviflora0* being very plentiful, though more so in the northern than the southern ranges. The outward slopes of both ranges are very precipitous. The Government forest also extends to the south of the southern range from the Jamna to the Chekan Ghat. The ground here, however, is composed of small low hills much intersected with water-courses, and the growth is poor. There is no bamboo in the valley, but the Burror and Nangal estates south of the southern range contain a large quantity, but of small size. *Babar* grass is plentiful all over the low hills. The principal trees at Kalesar are *sdl, sein, sandan, barkli, ebony, dhaman, bahera, hurra huldu, kachndr, bel, siris, khair, aunla &c.*, &c. The produce is at present insignificant. The soil is good in the valley as far as the Chekan Ghat, west of which it becomes inferior and mixed with reddish clay. Boulders exist for a great depth everywhere; even on the hills The soil south of the southern range is very inferior.

"Government rights are absolute; but the Pathan jagirdars of Khizrabad hold seven shares of Rs. 65 each in the gross revenue. Water is very scarce, and during the hot months is only found in two or three places. The *sal* in the valley is protected by fire conservancy.

"This plantation, consisting of a long narrow strip of 200 acres 3 roods and 10 poles, was commenced in 1868-69. It is composed entirely of *shisham*, and situated on the right bank of the Jamna about five miles from the Railway Station of Jagadhri. It extends from near and below the railway bridge over the Jamna for about two. miles downstream. The soil is good *saildba*."

In 1888 a proposal was made to constitute a reserved forest in the Morni tract in the interests partly of Government and partly of the Mir of Kotaha. Government was interested in the scheme in view of the protection of the hill sides from denudation, while it was suggested that the Mir, as the principal right-holder in the Morni jungles, would benefit by reservation in a large increase to the value of the forest products. In the report on the scheme submitted in October 1888 it was noticed that the existing forest growth, which is very dense in the higher ranges, is composed of miscellaneous scrub intermixed in the upper portions with chil (pinus longifolia) and chal (conoearpus latifolia). Lower down in the valleys

Jagadhari plantation(reser ved)

Morni Forests

the scrub is chiefly mingled with sandan (Ougeinia Dalbergioides), siris (Albizzia Stipulata), (Pentaptera Tomen-tosa), papri (Ulmus integrifolia), sein kachndr (Bauhinia variegata) khair (Acacia catechu), biul (Grewia oppositifolia), jingan (Odina wodier), aonea (Phylanthus Emblics), amaltas (Cassia Fistula), sohdnpxa (Moringa Pterygospenna) and bael (Aegle marmelos). There are no compact forests of chil but a fair number of these trees are found on the morni range (east of Morni) and on the Nangal and tipra kothi ranges In particular the trees are Targe and well grown in Bhoj Naggal below Tandok, while those on the Morni range are crooked and ill-formed, most probably in consequence of constant fires. Natural reproduction of *chil* is excellent, and all that can be desired in places that have escaped fire. Low down in the valleys there are many fine jaman (Eugenia Jambolana), mahwa (Bassia Latifolia), bahera (Terminalia Bellerica), tun and harrar trees. Large numbers of the latter grow in the cultivated fields of Bhoj Naggal, and yield a fair revenue of which the zamindars have hitherto taken by far the larger share. Creepers are running rampant, and doing much harm, especially the maljun (Bauhinia Yah Hi). The sal tree (Shorea Robusta) is found nowhere in these hills and it is exceedingly doubtful whether it could be introduced. The attempt was recently made to raise trees from seed obtained from Pilibhit. This was a complete failure, as was only to be expected, owing to the well-known difficulty in transporting sal seed from a long distance. Under any circumstances the limit of the sal tree is practically a few miles west of the Jamna. In the working plans of the Dehra Dun Forests it is prominently noticed that sdl cannot be grown further to the west on account of the excessive heat and dryness of the Punjab portion of the Sub-Himalayan range.

As regards the benefits arising to Government from strict reservation it appeared likely that if should be found it practicable to close the low hills absolutely both from fire and grazing, marked improvement would take place rapidly very a leading eventually to diminution in the force of the hill streams. plains Rich lands in the would be protected from erosion, and Government would be saved heavy of land losses on account risk important of damage revenue remissions, to lines of and this the of road and railway. Apparently was limit the direct the interest of Government in scheme, and this interest applied whole the lower hills only and not to the tract. **Further** good would be done indirectly by way of example in the event of any scheme however small being carried out successfully, but while the cost of trouble of reservation would fall on the Mir he would, in the low hills at least, realise but a small portion of the ultimate gain. The scrub jungle which would grow over these hills would be invaluable as a protective covering, but would not be in itself a source of much revenue. Extension of cultivation would have to be forbidden absolutely, while even a moderate interference with existing rights.

### CHAPTER II, A.

Agrieculture, Arbo Culture and live

Stock. Morni forest.

#### CHAPTER II. A.

Agrieculture, Arboriculture and live

Stock. Morni forest. of free grazing would meet with determined opposition from the people on whom the Mir depends for his revenue. Under these circumstances it seemed doubtful whether the Mir should be encouraged to undertake the closure of the low hills as a source of gain to himself. The case was altered if Government was willing to undertake the whole or part of the expense on its own account, but if Government was prepared to take direct action at all, it might do so more profitably in other parts of the range, where there has been greater denudation.

As regards the higher ranges of Morni and Tipra Government was not directly interested in the reservation scheme, except in so far as it would afford some guarantee against wasteful management in the event of the tract passing into inefficient hands. For protective purposes nothing could be better than the existing growth of dense scrub jungle covering nearly all the higher spurs. A careful examination of these hills showed that there is practically no erosion. There are occasional landslips, but even these are obviously due to natural defects in the hill conformation and not to the undermining action of extensive torrents. The entire absence of drift wood along the beds of the streams within the hills, the moderate dimensions of their channels, the permanence of the terraced cultivation on even the steepest slopes, and the depth and excellence of the soil are all alike evidence that no more effectual measures are required with a view to check rush and volume of flood water. No clear instance of extensive damage was detected which could be directly traced to sufficient afforestation in these higher ranges. The volume water carried down from these high hills must necessarily be large but would not be appreciably lessened by stricter measures of protection than those already in force. It was noticed in every direction that it was not until the streams passed within the low ranges of the outer hills that they assumed of sand torrents causing so much destruction in the plains. The explanation seemed to be that the injury is due much more to the geological structure of these low hills than to the actual amount of flood water brought down to them from above.

The conclusion arrived that large outlay the at was no forest would bring adequate return. The country in any is rugged, and the scrub growth so dense that the cost of planting prohibitive. This conclusion accepted operations would be was after discussion eventually abandoned some and Government reservation scheme in July 1890. The suggestions for the improvement of the property, which could be carried out by the Mir independently of procedure under the Forest Act, noticed the advisability of systematic creeper cutting; of encouraging the more extensive growth of the Barrar tree (Terminalia chobula) for the sake of Myrobalan fruit; of bamboo planting; of protection from fires by the appointment of fire guards, and by stopping the practice of firing the trunks.

of *chil* trees to extract the resin; and, lastly, of opening out the property by cutting small paths to improve communications. The following is a list of the more important trees growing in the Morni jungles:—

# Used for building purposes and agricultural implements.

Khair—Acacia catechu.

Chal—Conocarpus latifolis

Sein — Pentaptera Tomentoss.

Shisham—Dalbergia Sissoo

Sandan— Ougeinia Dalbeigioides.

Tun—Cedrela Toona.

### Used for building purposes.

Chil— Pinus longifolia

Jarnan—-Eugenia Jambolana.

Mahwa— Bassia l.atifolia

Pipal—Feius Religiosa.

Papri—Ulmus Integritolia.

Padul—Stereospermun Suaveolens

Pula—Kydia Calycina.

Kakker pistachia integerrina.

### Used for building purposes and also lopped for fodder.

Bor — Fiens Bengalensis.

Sahara—Terminalis Bellerica.

Ber—Zizyphus Jujuba

Dhaek—Rutea Frondosa.

Siris —Albizzia Sipulata.

Birl—Grewia oppositifolia.

Jigan—Odina Wodier.

# Lopped for fodder, but not used as timber.

Kachnar Bauhinia Variegata

Kendu—Diosperos Mantana.

*Keim*—Stephegyne Parvifolis.

Dhamin—Grewia Tiliaefolia

Lasora—Cordia myxa.

Karaunda—Carissa Diffusa.

Maljan—Baahinia vahill

Mdlkangni—Celastrus Senegalensis.

### Miscellaneous trees.

Harrer Terminalia chebula

Aonla— Phylanthua Emblica.

Basl—Aegle Marmelos.

Ghilla—Caesaria Tornentosa

Keint—Pyrus Variolosa.

Sohdnjna— Moriiipa ygospenua.

Sinibal—Bombaxlabaricum.

Aviallds—Cassia Fistula.

Karnola—Mallotas Philippinensis.

Tezbal—Xantboxylum Hostile.

*Harsinghar* — Nyctantbe9 Arbortristic.

Dhai—Woodfordia Floribunda.

The Hon'ble Mr. P. J. Fagan, Financial Commissioner, toured through the Rupar sub-division in October 1916, and recorded a note on the Siwalik afforestation operations. Though a period of only two years had elapsed since restrictions under section 4 of the Chos Act had been enforced, Mr. Fagan was confident that there had been much improvement, and that the results were decidedly encouraging. There was of course no soil improvement as yet in the direction of the formation of vegetable mould, but a beginning had been made, and the results clearly indicated that operations under the Chos Act should be prosecuted diligently and developed. In the plains nothing of any importance had been done to reclaim cho-beds, but there would be plenty of scope for action as the area in which reclamation can and should be undertaken is extensive. He noted as follows:—

"As regards present proposals, ii is essential that Mr. Holland's scheme for the Rpar sub-division should be completed. This involves the issue of the notification under section 5 of the Chos Act as originally contemplated, the payment of compensation and the prohibition of camel grazing throughout the section 4 area as has already been clone in. Hoshiarpur.

CHAPTER II, A.

Agriculture, Arboriculture and live Stock

Morni forest

#### CHAP. II.-ECNOMIC

### CHAPTER II, A.

Agrieculture,
Arbori Culture and live Stock.

Morni forest

Nagli Khol Preservation scheme. The section 5 area should he completely closed to all rights with the possible exception of the annual cutting of grass after the seeds have fallen, and the cultivated laud in the cho-beds inside the section 5 area should be taken up. Half measures only give rise to trouble and friction later on. As a corollary to these measures, the co-operation of the Patiala and Naragarhl be necessary along the Siwalik ridge. Then also operations should be commenced in and along the cho-beds in the plains. It is advisable to begin with some thing quite definite, and the Settlement Officer informs me that there are bare sand dunes within the village boundaries of Sahaoran and Chaparcheri, while the area to the south of Kharar town contains bad patches of sand and alkali. I propose to have these planted in the rains of 1919."

Reclamation and conservation measures are just urgently as plains required in the and lower hills of the Naraingarh and Jagadhri tahsils, and in the plains of the Ambala tahsil, perhaps the need is even greater because of the feckles character of the people. The state of things is about as bad as it can be, and is briefly described in the new assessment reports. The Tangri Nadi is about the most unstable and destructive cho in the district, and has its catchment area in the Morni hills which are in the jagir of the Mir of The Mir's estate is now under the administration of Kotaha, Naraingarh tahsil. the Court of Wards. The lower slopes of the Morni.hills are in the last stages of denudation, and the eradication of plant growth has been followed *in* places by extensive landslips which have laid bare the solid rock underneath. There was a proposal at last settlement to make the Morni tract a reserved but it unfortunately fell through. Most of the lower hills in the British territory between the Grhaggar and the Jamna are in much the same condition, and provide contrast with the reserved forests of the Kalsia and Nahan a sorry States. I may take the specific case of the Nagli Khol in the tahsil; the torrent emerging from it is the which is trained across the Western -Jamna Canal at Dadupur, 'A quarter of a century ago Mr. R. J. Pinder, Deputy Con servator of Forests, described the very bad state of the Nagli Khol, and vigorously advocated the adoption of protective measures, but nothing has been done.

A special feature of an extensive tract in the Naraingarh tahsil is the prevalence of ravine-cutting, locally known as darrar. Heavy rain falling on slopes washes away the surface—soil and leaves an absolutely barren expanse of gravel and clay. The numerous tiny streams unite to form large ones which eat their way into the surface and produce a wilderness of steep—dikes and ravines. An effective remedy would be the construction of small stone walls across the shallow water-courses, which would hold up the silt while allowing the water to per—colate through.—In this way the ravines would gradually fill.

Agriculture, Arbori Culture

CHAPTER II, A.

and live Stock.

The Siwaliks afforestation scheme.

themselves up, and the loss of fertile silt would be prevented. This plan would not be successful unless carried out systematically on a large scale, and the people are too feeble to start it themselves. The usual grass planting is of course along the torrent beds and on the sand hills throughout the indicated three southern tahsils.

I have already touched on the inadequacy of the super vision in the Ruper Khara Siwaliks. Adequate supervision is a fundamental condition of success, and I advocate that proper arrangements be made from this point of view. Probably one forester and six forest guards are a sufficient subordinate staff for the Rupar sub-division Siwaliks but it is essential that they should be properly supervised, and there is ample work for a wholetime official of the standing of a Naibahsildar. Kharar town is in a central position and is a suitable headquarters. The Naib-Tahsildar's first duty would be the preparation of the compensation statement under section 5 of the Chos Act. He would be placed in charge of the conservation and reclamation operations in plains, including' sowing and planting, and his efforts would both hills and be controlled and directed by occasional inspections on the part of an expert from the Forest Department. He would be required to tour twenty-five days in the month, and would submit a monthly diary to the Deputy Commissioner through the Sub-Divisional Officer, liupar. Similarly operation in the three southern tahsils would be placed under a Naib-Tahsildar with headquarters at Naraingarh say.

Orders are solicited on the following matters: —

- (1) The completion of the original project for the conservation and reboisement of the Rupar and Kharar Siwaliks, and as a corollary the appointment of a suitable wholetime official to be in charge of the operations both in the hills and in the plains of the Rupar sub-division.
  - (2) The securing from the Patiala and Nalagaih States of suitable co-operation in those parts of the Siwaliks belonging to them.
- (3)The commencement of similar operations the hills and plains the Naraingarh, Jagadhri and Am tahsils. The deputation of officer from bala an the Forest Department would be necessary for one weather order to cold prepare the preliminary report. Useful documents would the ioint report. dated October of Douie and 1888. Messrs. Kensington for forest reservaon the proposals tion in the Morni Hill Tract and Mr. Pinder's Khol. It would report on the Nagli be as well him make a careful examination of the conditions prevailing in the large darrar areas the plains portion of the Naraingarh tahsil.

### CHAP II.—ECONOMIC.

Agrieculture,
ArboriCulture and
ive Stock.

CHAPTER II, A.

The Siwaliks afforesation scheme.

The progressively increasing destruction of fertile land by the hill chos is primarily due to denudation catchment areas, and the circumstances under which reckless removal of trees and undergrowth was allowed to take Place are described in paragraphs 726 to 730 of the Land Administration to an observer at Jiasauii tlie contrast presented by the utterly desolate British Siwaliks of the Jiupar and Karar tahsils as compared with the of the same range which are reserved by the Patiala State is a green portions striking 1887 Settlement object lesson. At the Mr. Sir A.) Kensington took a very gloomy view of the rapidly augmenting damage done by the chos, and by the wind blown sand along their banks, but was unable to indicate any remedy. The matter was taken up with characteristic energy by Mr. C. E. Gladstone, Deputy Commissioner (1890-9-3), who taught the zaniindars to combat the mischief by planting thatching grass (kharkana bind pula) along the sides of the torrents, and an astonishing degree of improvement were obtained in the Rupar sub-division. The measures were not so successful in the three southern tahsils where the people are singularly feeble and apathetic. Very little, if anything has been done on these lines since Mr. Gladstone's time and of course the *fons et origo* of the evil remained untouched. the year 1911 Mr. L. B. Holland, Assistant Conservator of Forests, was deputed to conduct an enquiry into the condition of the Ambala Siwaliks between the Ghaggar and the Sutlei, and his printed report was submitted to Government under cover of Forest Conservator's endorsement No. 1458, dated 7th June 1912. The remedial measures suggested by Mr. Holland were much the same as those undertaken in the case of Hoshiarpur chos, namely, (1) the prohibition of browsing; (2) the complete closure of a belt of lb to 2 miles wide along and on both sides of the crest of the Siwaliks; (3) the opening and closing the cattle grazing for two years at a time of alternate blocks below the said bell. The Conservator observed that deterioration had gone so fur that he doubted of the possibility of any progress unless nature were assisted, and he suggested for the closed belt the system of sowing in contour trenches which had proved successful in the Pabbi hills of the Guirat district. Those familiar with the tract will thoroughly agree with this opinion. All vegetable mould has been washed away from the slopes of the hills and only survives in pockets and on the rarely occurring flat terraces; the slopes themselves are at present as barren as the mountains of the moon. The good soil which was washed down by the tor- rents used to benefit the plains to some extent, but the chos now carry nothing but vast quantities of sand and gravel, and have become an unmitigated source of damage and destruction. The sudden and violent character of the floods is a sure indication of the complete denudation of the catchment areas, and the amount of damage done is obscured by the partial and in equitable use of the dialluvion rules. It is plain that the most

energetic measures are necessary to produce any real improvement within a reasonable period of time.

Mr. Holland was placed in charge of the operations through out the length of the Siwalik range in Hoshiarpur and the Rupar sub-division of the Ambala district, and was directed to assist the Deputy Commissioner of Ambala and the Sub-Divisional Officer, Rupar, in demarcating areas and in framing the necessary notifications under the Chos Act. The restrictional measures advocated by him are described in a memorandum to the Deputy Commissioner, Ambala, dated 24th July 1914. Briefly he proposed to divide the hills into two tracts only, A and B say, A comprising the whole of the upper slopes and B the lower slopes. Tract A was to be totally closed under section 5 of the Chos Act, and partial prohibition was to be applied to tract B under section 4 of the Mr. Holland was opposed to rotational closure. Meanwhile, on the 29th May 1914, Government sanction had been accorded to the entertainment of one forester and six forest guards in the Ambala Siwaliks for a period of five years only. The entire areas A and B were closed under section 4 of the Chos Government notification No. Act by virtue of Punjab proceeded to 25th September 1914, and Mr. Holland demarcate the inner area A to which section 5 of the Act was to be applied—see Printed Forest Department, February 1915, Nos. 52, 55 and 56. Proceedings. Government refused to pass orders on the proposal under section 5 of the Chos Act until further information was given and a rough compensation estimate made

An estimate of the cost of the measures towards the reboisement of the Rupar sub-division Siwaliks is contained in letter No. 330, dated the 4th August 1915, from the Sub-Divisional Officer, Rupar, to the Deputy Commissioner, Ambala, and was framed on the lines already adopted some years previously by Mr. P. J. Fagan in the Hoshiarpur district. The sums as estimated were: —

Rs.

Cost of the operations under section 4 Of the Chos Act

80,372

Cost of the proposed measure under

section 5 of the Chos Act

1,27, 757

Measures under section 4 of the Act had already been undertaken, and some twenty thousand sheep and goats had been expelled, but action under section 5 was postponed indefinitely owing to the financial stringency—letter No. 11 Forests, dated the 7th January 1916, from the Revenue Secretary to Government, to the Junior Secretary to the Financial Commissioners. The actual cost of the section 4 operations

### CHAPTER II, A.

Agrieculture, Arboriculture and live Stock.

The Siwaliks afforestation scheme.

### CHAPTER II, A.

Agrieculture, Arbori Culture and live Stock.

The Siwaliks afforestation scheme.

Agricultural implements and appliances.

1916 Mr. Holland Rs. 82,508. In April was transferred. was it was pointed out at the time that it would be necessary later to replace Mr. Holland by another officer when financial conditions made it possible to take further measures for the afforestation of the Siwaliks-letter No.140-5<sup>th</sup> April1916, from the Revenue Secretary to Government, Forests, dated the of Forests. The primary reason Conservator transfer of Mr. Holland was the closing down of any really effec tive operations owing- to the lack of funds. Since that time the Ambala Siwaliks have been nominally under the superintendence of the Katardhar Tahsildar at Hoshiarpur, but it impracticable supervise one for one man to hundred and ten miles of Siwaliks especially as Rupar and Kharar are so highly inaccessible from Hoshiarpur. In reality the restricted in the Rupar and Kharar Siwaliks has been at the mercy for the last two years of the forester and his six forest guards.

The stock necessary for the cultivation of a small holding, say one of 10 acres, is with exception of the oxen, covered a few rupees; a pair of ordinary plough bullocks may be bought for from us. 50 to Us. 100 and the other implements would not cost more than it has. 10 for well-land an additional expenditure of perhaps it's. 220 are required for required to work the deep wells of the Rupar Dhaia. Villages seldom have any large grazing areas. The cattle depend on stall feeding) and wherever the soil is good the people find it pay better to grow fodder crops than to leave the land waste. The price of cattle has increased largely since 1860-61 in common with the general rise in the value of. Agricultural produce due to the opening out of the country by railway communications. The people are apt to complain of the increased cost of cattle, but their losses in this direction are much more than compensated for by the profits realized by the higher prices obtained for their crops and farm products. There is no evidence of disproportionate rise in the price of cattle, and as far as it goes the rise indicates a general growth of prosperity in the country rather than domination in the resources of the agriculturist. The breed of cattle is open to improvement, but the quality of plough bullocks used depends largely on the work required of them. It is useless to attempt farming in heavy clay soils, or where deep irrigation wells are worked, unless with istrong bullocks costing its. 60 to Ks. 100 a pair on the other hand, it is bad farming for a man with a five-acre holding of light alluvial soil to use such expensive animals, when half the price would be sufficient for the work required of them. The zamindars are quite alive to the advantages of the stronger breeds, and buy them up freely when really required, but for ordinary purposes the weaker home-bred cattle answer better than those imported because they have been accustomed to stall-feeding all their lives, and do not feel the change when suddenly cut off from the grazing in the

Open to which the finer cattle of the jungle tracts are accustomed. In common with most districts of the Eastern Punjab There is a strong prejudice in Ambala against the use of male buffaloes for ploughing or other farm work. It is tolerably stock, certain that this prejudice will give way as soon as the people really feel the question of cattle supply to be a difficulty.

The District Board maintains sis horse stallions and five donkey stallions. The former are replaced by the District Board and the latter by Government. They supply 1,600 mares. No fee is charged for the service of these stallions. There are some sixty Hissar bulls in the district. The District Board obtains ten bulls yearly and issues these to the villages who apply, preference being given to those who contribute a portion of their price. Beside these Hissar bulls supplied by the District Board, there are some 200 *Pun* bulls (dedicated bulls), mostly unsuitable, working in the district.

Sheep breeding is being tried in the district. The District Board pays for the railway expenses of the sheep imported. Some rams and ewes have recently been obtained from Hissar on the application of the people.

There are five veterinary dispensaries, *i.e.*, one at the headquarters of each tahsil. The Veterinary Assistants in charge of the dispensaries are Government servants but the remaining staff of the dispensaries is paid by the District Board. An itinerating Veterinary Assistant is also attached to the district with headquarters at Barara. Fees according to the scale prescribed by the Director of Agriculture (Agriculture circular No. 5) is charged from income-tax payers for the treatment of animals at the veterinary dispensaries.

The District Board holds a horse show at Ambala each year, in which some Rs. 600 are allotted in prizes. Grass and wooden pegs are supplied free of charge for the animals attending the horse show. A fee of two pice in the rupee is charged on the price of animals sold at the show, but generally there are not many sales except on occasions when horses are required by Government. The horse show costs the District Board over Rs. 2,000. A cattle fair is held yearly at Morinda, in the Rupar sub-division, 16 miles from the Sirhind Railway Station. Over 4,000 animals, mostly buffaloes, attend. A fee of one pice in the rupee is charged on. the price of animals sold at the fair. This yields an income of nearly Rs. 3,000 to the District Board. The District Board has recently decided to start cattle fairs in other tahsils also. Sale of cattle for slaughter is prohibited at these fairs.

Large quantities of pigs and poultry are kept in the district by Chuhras. The pigs are filthy feeders, but the flesh is in great demand among the lower classes. There is a large demand for poultry in the neighbouring hill stations. All

CHAPTER II, A.

Agrieculture, Arboriculture and live Stock.

Horse and cattle breeding

Other domestic Animals.

9 4

CHAP. II.—ECONOMIC.

# CHAPTER II, B.

Rents, tenants and Wages.

Though the summer month a string of banghiwalas may be seen carrying fowls up to the hills in baskets. The prices obtained there make the keep of poultry highly remunerative in Ambala .

SECTION B.—BENTS, TENANTS AND WAGES.

Rents.

The areas on which true cash rents are paid are small, and the cultivating holders, whether proprietors or occupancy tenants, usually keep the best lands in their own hands. Where competition cash rents prevail the rates vary largely according to the quality of the soil. From Rs. 20 to Bs. 50 an acre a year may be paid for rich market garden lands lying close to towns or large villages where there are facilities for heavy manuring. These exceptional rents may, however, be left out of account. They are paid on very small plots and by cultivators of a special class, and do not represent the real letting value of land under normal conditions. Elsewhere cash rents are paid either in a lump sum for entire holdings, or at bigha rates of from Rs. 1-5-6 to Rs. 2-G-l per bigha equivalent to about Bs. 6-12-0 to Bs. 12-1-5 an acre on unirrigated land, roughly at double these rates where irrigation is practicable. Grain rents run from a-third or a-fourth of the gross produce in poorer lands to one-half in the richer. Speaking generally one-half is the common rate in the prosperous and densely populated tahsils Kharar and Rupar, and two-fifths elsewhere. In the richer parts of the tahsils mentioned it is not uncommon to find tenants paying the very high rent of one-half produce in grain with an addition in cash of half the Government demand for revenue and cesses.

The occupancy tenants of Ambala are an important class, holding about 72,500 acres or nearly 8 per cent, of the cultivated area, and including a number of small communities of industrious peasants of the Aram, Saini or Mali class located in large Rajput villages, where they manage to make a living, in spite of very small holdings, on land which the proprietors themselves are unable to turn to good account. Where there are only a few occupancy tenants in a village they will generally be found to be of the same caste as the proprietors, and descendants of men who were associated with them by ties of blood or marriage, or else to belong to the menial and artisan classes. In the former case there is a little real distinction between the proprietors and tenants. tenants may and commonly do own land as proprietors in the same or neighbouring villages in addition to what they hold in tenant right. At the regular settlement, of 1847-53 twelve years' previous uninterrupted possession was generally considered sufficient to establish a claim to occupancy right, and the rent for tenants of this class was usually fixed in terms of the revenue and cesses without

addition for proprietary dues. Where the tenants belong to the menial or artisan classes the holding is ordinarily very—fronts and small, representing a few bighas made over to them as an in- wages, document to remain in the village. In such cases also the rent fixed at regular settlement included either no malikana or only—a very trifling sum.

There remains the third and much the most important class where the tenants are men wholly different by caste, habits and position from the proprietary body, belonging usually to the industrious castes already referred to. They were commonly established in the village within the last century or so, and occupy lands from which the original proprietors were forcibly dispossessed by the Sikh Chiefs during the period of semi-independent""jurisdiction. Throughout this period the Sikhs collected their revenue in kind, and one of their principal means of increasing the revenue was by encouraging families of more industrious cultivators to settle in the village. Originally few in numbers these small communities continued to grow and flourish at the expense of the proprietors, and as a rule they eagerly fastened on the rich homestead lands- specially suited to their market garden style of cultivation. "During the Sikh mile the tenants were tolerated by the proprietors without active resistance, and in most cases the proprietors were probably only too glad to be relieved of responsibility for cultivating, and to get a trifling recognition of their proprietary right in the shape off ser or two in the maund from the produce. The changed altogether on the introduction of the regular settlement. The proprietors then did all they could to recover land from the tenants, and the latter in their turn all they could to be given the status of proprietors instead of occupancy tenants. In village after village the dispute was fought through the Courts with much bad feeling on both sides and the feeling still exists in places. The decision at regular settlement was generally in favour of the proprietors as regards rights, but in consideration of the fact that the tenants had borne their full or more than their full, share of responsibility for the high revenue levied by the Sikhs or taken by Government at the summary settlements, their rent was generally fixed in cash in terms of the revenue with an addition of not more than one or two annas in the rupee as malikana.

The earlier tenancy legislation of 1868 did not immediately Ambala as the rents fixed at the 1852 affect the tenants in settlement remained in force till revision of assessment, but Act XVI of 1887 brought a great change in the position of affairs. Out of 72,500 then cultivated with occupancy the total acres right 9.000 little 20,000 kind. From over acres paid rents in 10,000 acres, mostly in the northern tahsils, paid Government dues without remaining 43,000 only, malikana, and the acres an addition of what was intended at regular paid cash rents with settlement to be usually 6 1/4 to 12 ½ per cent., though subsequent changes and errors in village accounts

CHAPTER II, B.

Rents, tenants and Wages.

Rents.

Tenancy legislation Of 1868 and 1887.

### CHAP. II.—ECONOMIC.

CHAPTER II, B.

Rents, tenants and Wages.

Agriculture labourers

frequently made the malikana actually taken almost nominal. Comparatively few of this latter class could establish a right to privileged status under the terms of the Acts of 1868 or 1887, and they therefore became liable to enhancement of rent up to 75 per cent, of the revenue in addition to Government dues. The rents were revised by the Settlement Officers in 1888 and 1889, and the difficulty was got over by allowing a rate of enhancement much below the maximum contemplated by the Act of 1887, giving' malikana generally at two annas, four annas, or five annas four pie per rupee of revenue, representing 12*i*, 25 and 33 per cent., respectively.

The subject of the employment of field labour other than that of the proprietors or tenants themselves is thus noticed in answers furnished by the District Officer and inserted in the Famine Report of 1879 (pages 713-14):—

"In this district there are few well-to-do agriculturists, hence they never employ any permanent hired field labourers. It is only for weeding the kharif crops of cotton and makki, and at the Rabi for the sugarcane/tobacco and poppy crops that hired daily labourers are entertained for two or three days at the most. The rates of wages vary according to the amount of work the laborer is able to perform; the daily labour wages range from two annas to four annas. At, reaping time hired labourers are also required, but they are not paid in money; they receive as wages a load or bundle of the crop they have cut, and which perhaps may yield four or five sers is no special class employed in field labour, but generally chamars of of grain. There the village or other indigent persons who have no particular means of livelihood. This kind of employment at the most never extends longer than one month at a time. At other times, when in field labour, these men work in the town as coolies, or perhaps work not engaged in leather or weave. About 10 per cent, of the whole population of the district may be assumed to work at times at field labour. The condition of this class (field labourers) is no doubt very that of even the very poorest self-cultivating proprietors, and they inferior ever have anything in hand; in short, live from hand to mouth, and in seasons of famine stream out of their villages into the towns, having nothing to fall back upon, and no credit with the village bania; and except here and there, where employed as permanent ploughmen or herdsmen perhaps, they get no assistance from the village agriculturists. In short, in times of distress and scarcity and high prices, these poor wretches are in very evil plight. They have no credit account with the village banker or money-lender."

This description is hardly accurate now. The position of the menial and artisan classes has immensely improved. They are not averse to quitting one village for another or to settling in towns if they can improve their condition by so doing. They even change their profession if necessary and have to that extent an advantage over the land-owners who stick to their farms in good years or bad and who feel degraded in working as labourers. These advantages and the growing spirit of independence enable them to demand higher wages. The system of receiving payments in kind at harvest in return for services rendered throughout the year still continues. Nominally the amount of kind payments is the same. But the proprietors are forced to make extra payments in kind to

keep the artizans in good humour or else they would not serve willingly, as everywhere labour is gaining the upper hand. The following will be read with interest as showing the condition of day labourers thirty years back.

The supply of day labourers is derived either from the chamar casts, or by temporary immigrants from Bikanir and Hariyana. When employed in harvesting, labourers are paid in kind, receiving generally eight sers of grains per day in the neighbourhood of towns, and five sers in villages where labour is more plentiful and the necessities of the labourer smaller. Other agricultural labour is paid for in money at the or 3 annas a day. Wages in kind seem to remain stationary, but money wages have doubled within the last twenty years. Since however the prices of food and necessaries of life have risen in almost the same proportion, it is doubtful actual condition of the labourer is much better than it was in whether the Skilled labour is better paid in towns than formerly in consequence of an old days. increased demand. Artisans (such as carpenters, smiths, masons) can earn from three to five or even six annas a day according to their ability.

Wages in kind still remain the same. But facilities of locomotion, the general rise in prices, visitations of plague—and epidemics and migration to colonies are inflating money wages immensely. In the harvest season labourers have to be—paid twelve annas per day and even a rupee. Their ordinary—wages however do not exceed seven annas per day in villages—and ten annas per day in towns. Skilled labour is much dearer. Carpenters, smiths, masons get one rupee eight annas—per day in towns and one rupee in villages.

### SECTION C.—COMMERCE, MANUFACTURE AND INDUSTRIES.

Commercially and industrially the district is not an interesting one. Its manufactures are few and unimportant. Rupar is famous for its production of small articles of ironwork and Ambala for *darris* (carpets). Coarse country cloth is woven in almost every village, but for local consumption only. Mr. LockVood Kipling, Principal of the Lahore School of Arts furnished the following note in 1892 on some of the special industries of the district: —

"Considering the history and traditions of this district it is disappointing to find so few remnants of either Muhammadan or Hindu are still alive and in practice. At Sirhind and other places in the neighbourhood are unusually fine but little known examples of Pathan architecture, while some parts of the district are peculiarly sacred in Hindu estimation. At Ambala itself there is nothing to be seen but the large Military Cantonment. A Lucknow figure-modeller has established himself in the *bazar*, and produces small figures in terra cotta, representing servants, *fakirs*, and other characteristic types.

### CHAPTER II, C.

Commerce Manufacture an Industries.
Agricultural labourers.

Wages of day Labourers.

CHAPTER II, C.

Commerce Manufacture and Industries

These are quite equal to the average standard of Lucknow figure-Basket-work in bamboo is a growing trade. Lady's workmodeling'. occasional tea-tables, flower stands and other fancy articles tables, copied from European originals are the usual forms, in addition to baskets for native Basi Dera use. and some other villages cotton prints, unlike those of any other district in the Punjab, are made. Country cloth of very narrow width is used, and the patterns are equally distributed, resembling the generally diapers prints imported into Europe from which the first idea of " Indian chintz " was taken. The usual Punjab practice now is, on the other hand, to treat the surface to be ornamented as a complete composition, with borders and panels. These prints are sent into the hills and carried a long way into the interior. In some of the more elaborate patterns the fabric is strikingly like woollen cloth. Jagadhri has a well-deserved reputation for brass-ware. Tasteful and pretty lamps with branching arms touched with colour on the leaves, and many other forms of brass-ware, are exceptionally well made. Shahabad is spoken of as excelling in here handicrafts. they be some but seem to practised by two individuals only. Two silversmiths from this place contributed to Exhibition of 1882 very good specimens silver, such as openwork bracelets set turquoises, chiselled with belt clasps of excellent, though somewhat minute, workmanship. They are also the best seal-engravers in the Province, being capable of cutting intaglios of armorial and other subjects, as well as the usual Persian writing forsignet rings. Here also is a virtuoso in the manufacture of musical instruments, such as saringis, tamburas, &c. berry and tun are the woods generally employed, and ivory carving and inlay with wood-carving in low relief are freely introduced. He has also produced the pique inlay known in Bombay work-boxes, made by arranging tiny rods of metal, sandalwood, and particoloured ivory of geometric section in patterns which are glued up and then sawn across in sections, each section, like a slice of the English sweetmeat called 'rock 'being a repetition of the pattern ready for insertion in a ground. From the same place from time to time specimens of one of the many puerilities in which native ingenuity and skill are so often: wasted are sent. This is a sort of paper lace-writing paper cut into a dainty openwork of foliage and other forms with great delicacy and some skill in design. There are examples of this triviality in the Lahore Museum."

There are now three fine steam flour mills—two at Ambala Cantonment and one in the Ambala City—besides a number of smaller power plants. There are two ice manufactories, one in the Cantonments and one in the City. Two firms of Ambala Cantonment manufacture scientific apparatus and furniture for schools. A glass factory started as far back as 1893 makes lamp glass-ware There are six cotton ginning factories with, the baling presses in Ambala proper and cotton ginning factories at Rupar, Kharar, Kurali, Khanpur and Morinda. Ginned cotton is despatched to Bombay.

Saltpetre is extracted in a village near Ambala City. The process is simple, The impregnated earth is washed with water and the salt solutions so obtained are evaporated in the sun. Most of the nitre is exported.

There is a large iron foundry at Nahan in the neighboring hill state of Sirmur which supplies most of the iron Sugar mills used in Ambala.

Ambala, Rupar and Jagadhri, situated except Rupar on the Railway, are the chief trading centres in the district, and even from these there are no well established lines of trade, The district is populous, and it is doubtful if it does more than tries, supply its own wants in the way of food-grains; in bad years large imports are required of both grain and fodder. All miscellaneous products find a ready sale in the numerous hill stations within easy reach of the district.

Ambala City is a considerable grain mart, receiving grain and cotton in large quantities from the district, and from the southern parts of the Ludhiana district and also from the independent States of Patiala, Nabha and Jind, and exporting them both up and down country. It carries on a considerable trade in hill products, such as ginger, turmeric, potatoes, opium, *charas*, &c. From the south it imports English cloth and iron; and from the Punjab, salt, wool, woollen and silk manufactures. In return, it manufactures and exports cotton goods, especially *darris*, in considerable quantities.

Rupar is a mart of exchange between the hills and plains: it carries on a considerable trade in grain and sugar; salt is largely imported from the salt range mines, and exported to the hills, in return for iron, ginger, potatoes, turmeric and opium. Country cloth is manufactured in the town and largely exported to the hills. The smiths of Rupar have a reputation for the manufacture of locks and other small articles of iron.

Clay models of all varieties of fruits, birds and reptiles prepared by Lala Lal Chand are well known.

Jagadhri carries on a considerable trade in metals, importing large quantities of copper and iron from Calcutta and Bombay, converted into vessels, &c, of different sorts and sizes, and exporting to the United Provinces and Punjab.

It also, carries on an extensive trade in timber brought from the hills by the Western Jamna Canal.

A considerable quantity of borax is manufactured at Sadhaura. Many of the more considerable towns have their weekly market days for the disposal of country produce; audit is at these markets that most of the business of the district is transacted. The principal weekly markets are at Jagdhri, Khizrabad, Mutafabad, Buria and Kharar: at Ambala, Rupar and a few other places supplies are always plentiful, and no special market day is recognized.

Kurali has lost what little of importance it possessed at the last settlement as cotton market. There is a ginning factory here, but the starting of similar factories in the neighbourhood has divided the cotton business.

Kalka is a very important mart of exchange between the hills and the plains and a huge business is done in potatoes.

CHAPTER II, C.

Commerce Manufacture and Industries.

# [Punjab Gazetteer;

### CHAP. II. —ECONOMIC.

### SECTION –D COMMUNICATIONS.

Miles. The figure in the are both

# IAPTER. II, D.

munications.

Navigable rivers	Sutlej	and		Show the communication in
Jamna	•••		51	the district.
Railway			75	
Metalled Road	•••	•••	200.13	
Unmetalled Road			200.75	

The Sutlej and Jarmna (except within the hills) are both

River	Stations.	Distance in miles.	REMARK.
Sutlej	Sarai Awankot	4	
	Maini	3	Ferry and
	Rupar	4	Mooring Place.
	Chahilan .	8	Place.
	Makowal	4	
Jamna	Bibipur		
Janina	Baj Ghat	4	

Navigable for country craft Through their cources above the respective canal headwork. The mooring places and ferries, and the distances between them, are given in the margin. The Sirhind Canal is open for traffic boat during most of the year, and by notice giving beforehand

arrangements can nearly always be made for the conveyance of travelers from Rupar by boat to the North-Western Railway at Doraha. The passage to Doraha by country boat takes some eight hours as a rule. The journey upstream takes much longer unless a canal motor launch should be available The Jamna is crossed by a road bridge at Kalanaur.

The North-Western Railway runs through the district with downwards stations as follows: —

Sirhind to Sarai Banjara, 9 miles; Rajpura, 6 miles; Simbhu, 7 miles; Ambala City, 6 miles; Ambala Cantonments, 5 miles; Kesri, 7 miles; Barara, 8 miles; Mustafabad, 6 miles Darazpur, 3 miles; Jagadhri, 7 miles. from Rajpura there is a branch line to Patiala and Bhatinda, where a junction is effected with the Delhi line.

The East Indian Railways runs through the district with stations as follows: —

Ambala Cantonments; Dhulkot (for Ambala City), 5 miles; Lalru, 6 miles; Ghaggar, 10 miles; Chandigarh, 9 miles; Kalka, 9 miles.

The Jagadhri light Railway was opened by private enterprise in the year 1911 and runs between Abdullapur and Jagadhri town, a distance of 4 miles.

The metalled roads in the district are: (1) The Grand Trunk Road, which enters it from Kama! a few miles south of the Cantonment and runs nearly north as far as Ambala; from

This point it runs north-west, and passes a few miles further on into the Patiala territory. The principal bridges are those of the Markanda and the Ghaggar. Bridges over the Umla and Tangri are under construction. Its total length within the district is 13 miles. (2) The Ambala and Kalka Road |(for Simla). This leaves the Grand Trunk Road 4 miles above the Ambala Cantonment, and runs nearly due to Kalka, at the foot of the hills: distance 39 miles. The north ford, 20 miles from Ambala; Ghaggar crossed by a streams are bridged. The construction of bridge over Ghaggar is at last being taken in hand. (3) The Sirhind-Rupar Road via Kurali, a distance of 31 miles. (4) The Kurali-Chandigarh Road via Kharar and Manimajra, 24 miles. (5) The Barara-nahanRoad via Sadhaura and Kala Amb. This road is metalled up to .Kala Amb, a distance of 24 miles, where it enters Nahan State territory. (6) Stretches of metalled roads radiating from Jagadhri to Buria, to Chhachhrauli, to Radaur (Karnal District) via Jagadhri Station and Damla, and to Saharanpur vi-d Jagadhri Station, and Kalanaur and the Jamna Road bridge. (7) The banks of the Sirhind and Western Jamna Canals can be used by motorists from Rupar to Doraha and from Buria to Tajawala also south of Buria to the district boundary. The following table shows the principal roads of the district together with the halting places on them and the convenience for travellers and troops to be found at each: —

# CHAPTER. II, D.

Communications.

		1	<u></u>
Route	Halting place	Distance in miles	Remarks
Grand Trunk Road	Ambala Cantonment		All Facilities
Ambala-Kalka Kasauli	Ambala Cantonment		As above
	Lalru (Patiala State)	13	Encamping ground
	Mubarkpur(Ghaggar)	9	Ditto and PWD Rest-house
	Chandigarh	11	Encamping-ground ; Public Works Department rest house
	Kalka		Encamping ground Civil rest house; railway station refreshment and waiting rooms
	Kasauli	9 by bridle path,22 by metalled raod via Dharmpur	Dak Bungalow hotels, all facilities

# CHAP. II.—ECONOMIC.

CHAPTER II,
D.
Communications.

Route.	Halting place.	•-a •1	, REMAKES.
Sirhind-Rupar	Morinda	16	Encamping-ground; District Board bungalow.
	Kurali	5	Encamping-ground; Civil rest-house.
	Rupar	10	Canal rest-house; encamping-ground.
Kurali-Chandigarh.	Kharar	7	Encamping-ground; District Board rest- house. There is an encamping ground at Rurki 7 miles from Kharar.
	Manimajra	12	Private seet-house belonging to Rana Basant Singh, Rais and jagirdar, Mani- majra.
	Chandigarh	5	As above.
Barara-Nahan	Barara		Sarai.
	Sadhaura	18	District Board rest-house.
	Kala Amb	7	sarai
Jagadhri	Jagadhri		Encamping ground; Civil, rest-house.
	Chhachhrauli	5	Kalsia State rest-house
	Dadular	8	Canal rest-house
	Tajawala	i3	Ditto,
	Kalesar	3	Forest rest-house.

There are also rest-houses at—*Rupar*: (1) Bharatgarh (District Board), (2) Kamalpur, Raipur (Canal). *Kharar*-: Manauli (Manauli estate), Mirzapur (District Board). *Ambala*: Naggal (District Board), Mulana (Police). *Narain-garh*: Morni (Kotaha estate), Naraingarh (Civil). *Jagadhri*: Bilaspur (Police), Abdullapur (Canal).

There are also district unmetalled roads from Ambala City to Pehowa which runs for 13 miles within this district: Jagadhri *via* Khizrabad to Kalesar 22 miles; Khizrabad *via* Bilaspur, Sadhaura to Naraingarh 30 miles; Naraingarh to Manimajra, 29 miles; Ambala to Sadhaura 23 miles; Ambala to Kharar, 27 miles.

# CHAPTER III.

# ADMINISTRATION.

# SECTION A.—ADMINISTRATION AND DIVISIONS.

The district is under the general control and supervision of the Commissioner of the Ambala Division. Besides the Deputy Commissioner there is a Sub-Divisional Officer, usually Justice, an Assistant Commissioner, in charge of the Rupar Sub-Division, which comprises the Rupar and Kharar tahsils There are five tahsils with headquarters at Ambala, Jagadhri, Naraingarh, Kharar and Rupar. A Naib-Tahsildar holds charge of the Kalka sub-tahsil under the Tahsildar of Kharar.

CHAPTER. III, B.

Criminal and Civil Justice

## SECTION B.—CRIMINAL AND CIVIL JUSTICE.

The criminal judicial work of the district is supervised by the District and Sessions Judge of the Ambala Sessions Division. The official staff of Magistrates consists of the District Magistrate, the Senior Sub-Judge, a General Assistant (1st Class Magistrate) and the Sub-Divisional Officer, Rupar (all of whom have also powers under section 30, Criminal Procedure Code). Besides there are 1 Junior Sub-Judge, 2 Extra Assistant Commissioners with 1st class powers, 2 Cantonment Magistrates with 1st class powers, 5 Tahsildars with 2nd class powers, 5 Naib-Tahsildars with 3rd class powers, one Naib-Tahsilders with 2nd class powers, and occasionally an Assistant Cantonment Magistrate with 3rd class powers.

The following gentlemen exercise criminal jurisdiction as Honorary Magistrates in certain parts of the .district: —

Names of gentlemen exercising  Judicial powers.		Powers	Jurisdiction
1.	Khan Bahadur Sayad Bashir Hussain	M I Class	Kharar Tahsil
2.	Sardar Bhahadur Sardar Jawahar Singh	2 <sup>nd</sup> Class	Jagadhari tahsil
3.	Sardar Jiwan Singh C.I.E.	Ditto	Shahzadpur, 51 agir villages
4.	Sardar Bahadur Sardar Bhagwant Singh	Ditto	Kharar, Ambala, and Naraingarh tahsils Ramgarh, Naraingarh
5.	Mian Anrodh Singh	Ditto	Manimajra, tahsil Kharar
6.	Rana Basant Singh		
7.	Rai Sahib Lala Ganga Ram	Ditto	Ambala Tahsil

### CHAP. III.- - ADMINISTRATION

Revenue Adminstration

Criminal Justice.

The following- tribes have been registered under the Criminal Revenue Tribes Act, 1919. Their place of residence and number are given against each: —

	1		2
	Serial No	. Name of tribes	and the number of males registered.
1	_	Sansis	268
2		Biloch	20
3		Baddun	1
4		Bhangali	84
5		Dhujas	171
6		Ghardilas	57
7		Kachbands	99
8		' Nat	5
9		Other Sansis (Kikan)	1

Civil Justice.

The civil judicial work is supervised by the District Judge of Ambala, who is the principal judicial officer in the district. He has five Subordinate Judges under him. The latter are stationed one each at Ambala, Jagadbri and Rupar. The Honorary Magistrates also exercise civil powers.

# SECTION C.—REVENUE ADMINISTRATION.

### (1) SETTLEMENTS.

By the Revised Settlement of 1882-1887 the assessment of the Ambala district was raised 14^ per cent, by Messrs. Kensington and Douie to Rs. 11,44,000 with an incidence varying from Re. 1-5-5 per acre in Ambala tahsil to Re. 1-14-11 in Rupar tahsil. In the time of Akbar the incidence bad averaged Re. 1-8-0 for the tract. The then new.

demand was estimated to absorb 88 per cent, of half-nett assets. During the period of Settlement it was found -necessary to remit us. 51,725 only of the demand—Ambala Nation tahsil accounting for Rs. 30,884. In spite of the comparative ease with which the demand was paid, Government hesitated in 1904 and again in 1909 to revise the assessment, and finally settlement operations were commenced in October 1915 when an enhancement of 25 per cent., was forecasted.

The current settlement was carried out by Mr. White head and his two assistants Messrs. Cowan and Beazley between 1915—1920.

Since last settlement population has decreased by 22 per cent.

Ploughs showed a decrease of 11 per cent, though cattle had increased.

Cultivated area had decreased slightly owing to action of torrents. There was, however, .no shortage of man-power for cultivation owing to the small area of the holdings. The position of the agriculturist had improved *vis a vis* the moneylender, and the letting and sale value of land had risen markedly. The chief ground of enhancement was, however, the increased value of the produce. Finally, an enhancement of 28 per cent, for a term of 30 years was taken.

The following table shows the new assessments actually imposed and compares them with the estimated value of true half-nett assets and the computed value of the gross produce:—

Tahsil	and		pesodu		nn 4 on umn 4 on		INCEDENCE PER ACRE OF NEW ASSESSMENT ON	
	Expiring demand	True half-nett assets.	Assessment imposed	Percent column 4 on column 3	Percent column 4 on value of total produce.	Increase percent column 4 on column 2	Cultivated Area	Matured Area
	Rs.	Rs.	Rs.				Rs. A.P	Rs. A.P.
Rupar	2,31,796	5,77,000	2,94,732	51	12.5	27	275	256
Kharar	2,55,836	7,27,000	3,39,544	46	12.25	32	239	229
Ambala	2,34,140	5,68,600	2,91,396	51	10.5	24	11110	1132
Naraingarh	1,80,955	4,27,300	2,24,335	52	10.75	24	1117	1121
Jagadhari	2,36,841	5,89,400	3,04,750	52	11	28	1 141	1 1 5 3
Total	11,39,577	28,89,300	14.54.757	50.3	11.25	28	1 15 10	2 0 1
Morni	7,970		8,803			10	1 12 6	196
Total District	11,47,547		14,63,560			28	1 15 10	2 0 0

# CHAPTER III C.

Revenue Administration

Criminal Justice.

The deferred demand was Rs. 29,244 on account of protective leases and progressive assessments—387 villages being affected—Rs. 25,650 was deferred for 5 years and Rs. 1,235 for 10 years on the latter account.

For assessment purposes each' tahsil was sub-divided into assessment circles and the demand sanctioned for each .circle was distributed over villages. The following table shows the assessment circles per tahsil with the revenue demand for each circle: —

Tahsil.	Assessment Circle.	Number of villages Per circle.	Demand per circle.
Ambala			Rs.
	Ambala Circle	306	2,91,396
Jagadhri	Kandi Banpar Southern Jamna Khadar Northern Jamna Khadar Som Khadar ,,,	41 200 60 32 54	16,19? 1,83,845 48,200 17,940 38,270
	Total	387	3,04,450
Naraingarh	Seoti Ghar Morni	203 109 14	1,78,325 46,010 8,803
	Total	326	2,33,138
Kharar	Seoti, I Seoti, II. Dakar Charsa Gbar Neli Pahar	121 130 50 13 51 27 4	1,35,705 1,00.075 28,430 16,855 33,861 24,113 505
	Total	396	3,39,544
Rupar	Bet Dhaia Gbar Bet Gbar Total	144 171 23 48 386	76,052 1,88,470 11,460 18,750 494,732
TOTAL		1,801	14,63,260

### (2) VILLAGE COMMUNITIES AND TENURES.

# CHAPTER III C

The Ambala district contains 1,801 villages in 5 tahsils,

Revenue Administration

and their tenures may be classed as follows: —

Name of tahsils	Zamind	ari	Pattidari				
	khalis	v Bilijmal	– Mukammal	Gair mukammal	Bhaichara	Government	Total
Ambala		2	1	5	295	1	306
Kharar	10	5	2	8	368	3	396
Rupar	1	18	2	13	352		386
Jagadhari	18	14	2	325	27	1	387
Naraingarh Total	20	4	1	8	293		326
	49	43	8	359	1387	5	1801

Zamindari Khalis villages are those owned by a single proprietor, and zamindari bilijmal are those held un-partitioned by several owners.

Pattidari mukammal are those in which each owner's holding is in accordance with his ancestral share. In Pattidari Ghair-mukammal villages holdings no longer correspond with ancestral shares, but such shares are maintained in shamilat or common land.

In Bhaiachara villages possession is the sole measure of each owner's right.

Though the various types of villages are determined by the way in which the village was originally founded, the tendency is for the tenure to become bhaiachara.

# (3) ADMINISTRATION.

The Head of the Revenue administration is the Deputy Commissioner acting in his capacity of Collector. For

# CHAP. III -ADMINISTRATION.

## CHAPTER, III.C

Revenue Administration.

Revenue work he has usually two gazetted officers as assistants: —

(1) for the Rupar Sub-Division, which includes the tahsils of Rupar and Kharar, the Sub-Divisional Officer of Rupar; (2) for) the remaining tahsils of the district, the Revenue Extra Assistant Commissioner with headquarters at Ambala.

In each of the 5 tahsils there are one Tahsildar and one Naib-Tahsildar except that in the Kharar tahsil there is a 2nd Naib Tahsildar with headquarters at Kalka. The Revenue Extra Assistant Commissioner is responsible for the supervision and maintenance of Revenue Record work and has under him at headquarters a District Kanungo with two Assistant Kanungos.

The following table shows the classes and numbers of Revenue officials working under each Tahsildar: —

Tahsil.	Field kanugos	Patwaris.	Assistant patwaris.
Ambala	5	73	5
Kharar	5	87	5
Kupar	5	83	5
Jagadhri	4	67	5
Naringarh	4	66	5
Total	23	876	25

The above official machinery is assisted in Revenue administration by the zaildars and sufedposhes in their respective circles and by lambardars in their respective villages. Their remunerations and duties are determined under the Land Revenue rules and their distribution in the district is as follows: —

Tahsil.		Zaildars.	Safedposbes.	Lambardar.	
Ambala	•••		14	14	807
Kharar			16	16	949
Rupar			13	/3	789
Jagadhri			15	15	833
Naringarh	•••		13	13	802
	Total	•••	71	71	4,180
				,	

### CHAP. III.—ADMINISTBATION.

# 109 Chapter, III.C

Revenue Administration.

(4) INSTALMENTS OF LAND REVENUE DEMAND.

Land Revenue demand is payable as follows: —

Kharif instalment ... 2nd—25th January

Rabi instalment ... 10th June—10th July except in the Morni Hill tract where dates fixed are generally

15 days later than the rest of the District.

# (5) DI-ALLUVION RULES.

Owing to the passage of two rivers and numerous hill torrents through the district dialluvion rules play a considerable part in revenue administration. These will be found in Appendix III of the Final Report of the 2nd Revised Settlement of, Ambala District, 1915—1920.

# (6) SUSPENSIONS AND REMISSIONS OF LAND REVENUE DEMANDS.

Generally the agriculture of the district may be regarded as secure except in the worst seasons, and danger rates have been fixed for certain villages only in the Ambala tahsil, where the rainfall is comparatively light and the soil especially stiff,—vide paragraph 75, Pinal Report, 1915—20.

For the district generally no special scheme for suspension and remission of demand was prepared for the current settlement. The Settlement Officer emphasised that the proper use of crop returns was the key to successful revenue management, and that suspensions should be granted freely in poor years. He considered that such suspensions should rarely become remissions because tracts which suffer most from draught are those which have the largest surplus in good years.

# (7) REVENUE ASSIGNMENTS.

Reference is invited to the summary on the subject contained in Mr. "Whitehead's Pinal Settlement Report of the Ambala district and paragraphs 100—127 of the Punjab Land Administration Manual.

Pour classes of jagirs have been recognised—

- (1) Major jagirdars,
- (2) Pattidari jagirdars.
- (3) Zaildars or subordinate feudatories of the major jagirdars.
- (4) War jagirdars.
- (1) The major jagirdars including: nearly all the leading Sardars of the district are entitled to the revenue of fairly large groups of villages.
- (2) Pattidari jagirdars are the descendants of jagirdars who were given the status of 1809 ' and share the jagir m

110

## CHAP. III- ADMINISTRATION.

CHAPTER 111,C. Revenue Administration

pattis, all collaterals inheriting from sharers dying without issue provided they can trace common descent from an ancestor living in 1809.

(3) Zaildari jagirdars have the status of 1847. They are not independent jagirdars but hold under big sardars, who claim the right to succeed to >shares without heirs.

War jagirdars are those whose reward for war services take the form of an exemption from Land Revenue or a charge on Land Revenue.

Jagir work is dealt with by a special jagir staff with a separate file for each jagir direct by the Deputy Commissioner through Tahsildars.

The amount of khalsa and gross assigned revenue (including commutation) by the final new demand is shown in the following statement. Assigned revenue amounts to 43 per cent, of the total: —

	T&hsfl.	Jagir.	Khalsa.	Total.
		Rs.	Rs,	Rs.
Rupar		1,00,552	1,94,180	2,94,732
Kharar		. 1,61969	1,77,575	3,39,544
Ambala		1,09,057	1,82,339	2,91,396'
Naraingarh		9'1,260	1,28.075	2,24,335
Morni		8,803		8,%03
Jagadbri				8,04,750
		1,48,552	1,56,198	14.62.560
	Total			14,63,560
		6,25,195	8,:; 8,367	

No dispute of any importance regarding the jagir status has arisen during the last thirty years except the case of the Afghans of Aurangabad, Jagadhri tahsil, who Were regarded as muafidars at the last Settlement. On their representation it was held that their chaharmi rights were in the nature of a jagir and they were given the status of 1852.

The total sum including commutation now distributed among the different classes of jagirdars is as follows: —

Major jagirdar	 	3,22,319
Pattidari jagirdars	 •••	2,85,749
Zaildari jagrrdai'S	 	17,125

	ıgir	VILLAGE IN WHICH HELD.			TOTA BEI	ies.	
Tahsil	total pattidari jagir revanue.	Whole.	Part.	Total.	Families.	Shares.	Number of patties
Rupar Kharar Ambala Naraingarh Jagadhri	Rs 33,810 54,954 97,804 32,919 66,262	16 31 48 12 85	31 103 103 72 162	47 134 151 85 247	148 460 213 143 202	405 1,871 814 532 871	8 26 21 27 29
Total	2,85,749	193	471	664	1,166	4,493	111

following table shows by tahsils the detailed figures of pattidari jagirs:—

The number of sharers hasdecreased since Settlement from 4,582 to 4,493, and this is to be accounted for by heavy mortality. Petty jagirdars who own no lands find it difficult to get married particularly as they have to import

their wives from their original homes in the Manjha.

The following table shows the pattidari families and shares classified according to the value of their shares as now ascertained : —

Value of shares.	two annas to Rs.1	two annas to Rs.1	Four annas to	Rs. 1 to Rs.5	Rs. 5 to Rs.10	Rs.10 to Rs.25	Rs.25 to Rs.50	Rs.50 to Rs.100	Rs. 100 to Rs.500	Over Rs. 500	Total.
Familie	9	5	41	7	132	124	137	196	384	131	1,166
Shares	40	45	303	283	1,105	991	595	525	506	100	4,493

Nearly 400 sharers draw amounts of one rupee and less.

### SECTION B.—MISCELLANEOUS REVENUE.

There has been a radical change in the excise administration. of province, All local arrangements for the supply of country liquor were abolished in 1898 when the Ambala Central Distillery and the Tahsil Depots were closed. Five licensed distilleries now supply the whole province. They are at Solon, Sujanpur, Amritsar, Rawalpindi and Karnal.

Excise revenue has risen enormously. In 1919-20 the country liquor shops, of which there are 41 in number, were auctioned for a total fee of Rs. 1, 04, 040. The Excise Department has been overhauled and the new scheme provides for a more effective check on illicit distillation. There is a Sub-Inspector over each tahsil and an Inspector at head, quarters. Their vigilance, police co-operation and decrease in opportunity to commit crime have diminished illicit distillation but Jat villages are not free from suspicion still.

cultivation prohibited and Poppy has been entirely opium is the only variety of which sale is permitted now. There are 49 opium shops in the district which were sold last year for Rs. 73,560.

Charas is imported from the warehouses at Hoshiarpur Rawalpindi. There are 30 shops for vend of bhang and charas in the district and were sold last year for Rs. 33,920.

Income-tax as assessed in the last five years has been:—

<u>1915-16.</u>	<u>1910-17.</u>	<u>1917-18</u>	<u>1918-19.</u>	<u>1019-20</u>
Rs.	$Rs_s$	Rs.	Rs.	Rs
62,663	82,815	95,002	1,65,376	1,54,375

Stamps.

Profits during the war were abnormal hence the steady rise in this tax.

Receipts from stamps for the last three years were as follows: —

	Court-fee Act	.Stamps Jet.	Total.
	Rs.	Rs.	Rs.
1917-18	 1,45,230	53,407	1,98,637
1918-19	 1,34,852	66,145	2,00,997
1919-20	 1,55,020	84,656	2,39,676

Litigation decreased during the war and is only gradually regaining its old level.

## SECTION E.—LOCAL AND MUNCIPAL GOVERNMENT.

The District Board consists of 30 elected, 5 nominated and 11 ex-offjicio members. The ex-ofiicio members are the Deputy Commissioner, who is also the President, the Revenue Assistant, the Sub-Divisional Officer, Rupar, the Civil Surgeon, the Superintendent, Police, the District Inspector of Schools and Tahsildar.

Income-tex.

CHAP. III.C.

government.

Excise.

Local and municipal

The District Board.

The district is divided into 80 electoral circles and the. *Qualifications* &f electors are:—

"Every male person of not les' than. 21Years of age who pays in the district Rs. 2-9-8 per annum or upwards as local rate, or who is a lumbardar, is qualified to vote for the election in the circle of which he is a resident." The members are gradually interesting: themselves in the activities of the Board and no more yawn at meeting's as idle spectators. The right of electing- members for the Punjab Legislative Council which was accorded to the District Boards by the Minto-Morley Reform Scheme has made membership a much esteemed office. Vacancies are very keenly contested now.

Among the manifold activities of the Board education is conspicuous. The Board maintains 6 Vernacular Upper Middle Schools, 5 Lower Vernacular Middle Schools, 164 Primary Schools for boys and 11 Primary Schools for girls. Ten new Primary Schools are started every year. A large number of stipends are awarded to successful scholars, and a considerable amount of granted aid is given to institutions controlled by religious and local bodies. The total gross expenditure on education amounted to its. 84,831 in 1918-19.

The Board maintains three dispensaries at Kharar, Mani majra and Naraingarh. Besides it contributes one-half of the cost of maintenance of the municipal dispensaries at Ambala, Jagadhri, Rupar and Sadhaura. The female dispensary run by the American Mission at Ambala. City is also helped by the Board. A staff of vaccinators is maintained for rural areas.

The length of metalled reads maintained by the Board is 94-31 miles and of unmetalled roads 280-25 miles. Four civil and two district board rest-houses and four sarais are maintained by the Board. The Lowis Pavillion, so-called after Major (afterwards Lieutenant-Colonel) R. M. Lowis, some time Deputy Commissioner, Ambala, has also been transferred to the District Board. It was originally constructed for the Low is Club from funds raised by public subscription. It consists of suite of rooms close to the Kutchery building and is used by the Board now for meetings, Agricultural. Exhibitions and various other purposes. The sarai at Barara built similarly by subscription and also called after Major (afterwards Lieu-tenant-Colonel) Lowis has been transferred to the Board. One station, garder. at Ambala City (the Company Bagh) and another at Jagadhri are also maintained by the Board. Bunds for the protection of villages from hill torrents have been constructed in ten different villages only or partially at the Boards expense. The growth of reeds and grass on these bunds brings in a small income. The bazar at Mustafabad and some streets in Naraingarh were paved by the Board partially at its own expense. The Board has now in hand the construction of the Ambala-Naraingarh metalled read, which is estimated to cost Rs. 1, 70,000.

CHAPTER, I11.C

**Local and Municipal Government.** 

The District Board.

### CHAP. III.—ADMINISTRATION.

CHAPTER III, E. Local and Municipal Government .

The District Board.

Arboriculture is a source of considerable income to the Board for which it earns about Rs. 18,000 per annum. Shisham, and babul trees flourish in the road avenues. The Board maintains a staff of about 100 malis for developing roadside plantation. The District Board purchases ten bulls annually from the Hissar Cattle Farm and supplies them to villages which contribute part of the price. There are sixty of these now in the district. The Board contributes towards the maintenance of five veterinary dispensaries, one at the headquarters of each tahsil. To improve the breed of horses and mules six Arab pony stallions and five Hissar donkey stallions are also maintained. Horse and cattle fairs are held at Ambala and Morinda under the management of the Board, and prizes are awarded for the best horses and cattle shown.

The Board undertakes to make conservancy, water-supply etc., arrangements at three of the biggest fairs in the district, *viz.*, Gopal Mochan fair, near Bilaspur, the Shah Kumais fair in Sadhaura and the Mansa Devi fair in Manimajra. To meet expenses incurred it levies small fees from shopkeepers. In the rainy season the Board employs a staff of *Kahars* for two or three months to assist people in crossing the streams when they are in flood. There are six ferries on the Sutlej (namely, Awankot, Sarai, Rupar, Miani, Mukkowal, Chahlan) controlled by the District Board. They earn about Rs. 2,700 a year. The Board also controls the registration of marriages and re-marriages through Inspectors and registration clerks working under the supervision of Tahsildars. A small fee is levied for these entries. There are 20 cattle pounds under the Board's control.

The main source of income to the Board is the local-rate, which is levied at the rate of 20 pies per rupee of revenue. The total income of the Board amounts to about 3. lakhs. The Ambala District Board invested Rs. 70,900 in the War Funds during the Great War.

There are five municipalities in the district, namely, Ambala City, Jagadhri, Buria, Sadhaura and Rupar. They are all of the second class. The table appended herewith shows their income and expenditure for the last three years. The income is derived mainly from octroi duties. The Ambala City Municipality alone makes arrangements for supplying drinking water though at considerable expense and inconvenience owing to the unreliability of the wells. Full details of Water-supply scheme are given under the description of Ambala town. The Buria and Jagadhri Municipalities have non-official Presidents. The Deputy Commissioner is the President of the Ambala Municipality, the Sub-Divisional Officer, Rupar, that of the Rupar Municipality, and the Tahsildar, Naraingarh, is the President of the Sadhaura Municipality. The Ambala Municipal Committee consists of twelve members, 'Jagadhri, Rupar and Sadhaura Committees of nine members

Municipalities.

each, and the Buria Committee of seven members. The latter are all nominated. Ambala, Rupar and Sadhaura have one nominated member each and Jagadhri three.

CHAPTER III, F

Public works.

		INCOME.		EXPENDUTURE.		
Name of	1916-17.	1917-18.	1918-19.	1916-17.	1917-18.	1918-19.
Ambala City	Rs. 1,74,593	Rs. 90,027	Rs. 1,08,227	Rs. 86,470	Rs. 1,83,732	Rs. 94,740
Jagadhri	35,663	38,754	41,559	38,900	37,073	37,300
Rupar	36,379	35,105	47,866	66,385	32,841	60,937
Sadhaura	12,973	13,242	13,461	11,438	13,978	26,733
Buria	5,961	6,097	6,158	6,069	6,367	5,614
Kalka	23,774	14,299	13,060	10,371	51,473	13,618
Kharar	5,432	5,849	6,870	3,520	4,973	

# SECTION F. - PUBLIC WORKS.

There are notified area committees at Kalka and Kharar. The following is the statement of income and expenditure:here are two canals which pass through the district, the Sirhind Canal and the Western Jamna Canal. The Sirhind Canal as far as Ambala is concerned is administered by Executive Engineer, Head Works Division, the Rupar. There are two Sub-Divisional Officers under him with headquarters at Rupar and Rampur (Patiala State) near Doraha Station, North-Western Railway. Rupar was created a division in 1915. The Superintending Engineer, Sirhind Canal, has his headquarters at Ambala Cantonment.

The Western Jamna Canal in this district is administered by the Executive Engineer, Dadupur. It was a sub-division till 1918 when it was raised to the status of a division. There are two sub-divisions with headquarters at Tajewala and Dadupur.

The roads and buildings in the district are under the control of the Executive Engineer, Provincial Division, 'Ambala with headquarters at Ambala Cantonment. A Sub-Divisional Officer with headquarters at Ambala holds immediate charge. The Grand Trunk Road which passes through the district and important provincial buildings are maintained by the Pubic *Works* Department, and the other roads and buildings have *been* entrusted for maintenance to the District Board which is responsible for all petty and annual repairs.

- T

## CHAP. III ADMINISTRATION.

APTER. III,G.

ice and jails.

The East Indian Railway and the North-Western Railway both traverse the district. Both the Railways have administrative officers at Ambala Cantonment. The Locomotive Superintendent, Kalka-Simla Railway, is stationed at Kalka.

The buildings and roads in Ambala and Kasauli Cantonments are administered by Officers of the Military Department.

### SECTION G.—POLICE AND JAILS.

The regular police force of the district consists of 786 men of all ranks. The Superintendent who controls this force has usually one Assistant and one or two Deputies under him. The Assistant Superintendent or one of the Deputies remains at headquarters. Another Deputy holds charge of the Sub-Division. There are four Inspectors, two of whom, are Europeans, the Cantonment Inspector and the Reserve Inspector. The fourth is stationed at headquarters as Court Inspector. Of the 27 Sub-Inspectors sanctioned for the district 18 are post ed to police stations and nine are employed on clerical duties.

Ambala is not a criminal district. Trafficing in women is the chief crime. A large number of women abducted from the hills are purchased and married by Jats. The following statement giving the figures for the last four years would indicate the nature and volume of the serious crime in the district: —

	Murders.	Dacoities.	Robberies.	Offences under sec- tions 363- 368, I. P.C
1915	 17	4	8	35
1916	 14	2	10	21
1917	 11	3	12	26
1918	 12	2	12	21

At the time of the demobilization after the Great War a number of sepoys formed themselves into gangs of dacoits and waylaid passengers in the suburbs of Ambala Cantonment. Two of these gangs were arrested, and there have been no more dacoities in that locality.

The Rajput villages of the Mulana parganah in Ambala and some Rajput and Gujar villages in Naraingarh, especially parganah Kotaha, are addicted to cattle stealing. Some of the Jat villages of Rupar and Kharar have a bad name for crimes of violence generally originating sin disputes about land and women, and Sadhaura in Naraingarh is a well-known centre for professional forgers.

CHAPTER. III,G.

Police and jails.

The people of the district are not addicted to much serious. crime on the whole, but from a police point of view Ambala is a heavy district, from its large size and irregular formation; from the large number of separate not readily accessible at all seasons of the year; police thanas, many of them and from the way in which, it is surrounded on all sides and intersected with Native States. Cattle stealing in the south, of the district can hardly be kept within reasonable bounds without free use of the security sections of the Criminal Procedure Code. The people are apt to look on it in the light of a gentlemanly employment more than a crime, and even a village headman gains rather than loses influence by conniving at theft, if indeed he does not actually participate. It is very common for these cases to be settled summarily by the people themselves. The owner of the cattle makes enquiries, finds out where they have gone, and enters into terms with the thief paying a sum of money as ransom (bunga) for the return of his property. The police then hear little or nothing about the case unless one or other of the parties fails to act up to his engagement. If both parties keep their word honorably the incident ends leaving bad blood. The matter is treated as a game and the without loser consoles himself with' the hope that he will some day have a chance of retaliating.

The following is a list of the thanas and out-posts in the district: —

*Tahsil Ambala*.—Ambala City, Ambala Sadar, Ambala Cantonment and Mulana.

Tahsil Kharar.—Kharar, Chandigarh, Mubarikpur, Kalka and Kasauli.

Tahsil Rupar.—Rupar and Morinda.

*Tahsil Naraingarh.*—Naraingarh, Sadhaura, Raipur and Road-post Patwi.

Tahsil Jagddhri.—Bilaspur, Jagadhri and Chhappar.

District Jail at headquarters has accommodation for 985 male and 29 female prisoners. The jail was temporarily reduced to the status of a sub-jail on the 1st March 1918 on account of the serious and growing deficiency of water. Convicts of only six months' sentence and under are at present detained here, while others are transferred to the Central Jail at Lahore and the District Jail at Ludhiana. The strength of the jail guard, as at present constituted, consists of a jailor, an assistant jailor, a head warder, and 17 warders. All manufactures ceased from the 1st March 1918, on which date the jail was converted to a sub-jail. Convicts are now employed on preparing articles for the use of prisoners alone.

The contemplated project of establishing a Central Jail at Ambala was probably abandoned because of the insufficient supply of water.

## CHAP. III ADMINISTRATION.

## SECTION H.—ARMY.

# CHAPTER. III,H Army Garrison

The district contains two Cantonments, Ambala and Kasauli. The garrison forms the Ambala Brigade, further particulars of which will be found in Chapter IV.

# Recruiting

Before the War departmental recruiting was carried out by Class Recruiting Officers. Under this system if a Sikh of Ambala wished to enlist he had to go to Jullundur; other castes would probably have to go to Delhi. In either case considerable enthusiasm would be necessary.

Most of the recruiting however was done regimentally. It is estimated that there were about 2,800 Ambala men in the army when war broke out. Most of these came from the Rupar and Kharar tahsils.

In 1917 the territorial system of recruiting was adopted. A Divisional Recruiting Officer was established at Delhi, and an Assistant Recruiting Officer was appointed to enlist men in the Ambala, Karnal and Saharanpur Districts; a Naib-Tahsildar was appointed to assist the Recruitomg Officer in the Ambala district. This system was not altogether successful, and in August 1917 a British Officer was appointed as Assistant Recruiting Officer for the Ambala district, with powers to enlist on the spot. This officer made weekly visits to the principal towns of the district.

Meetings were Held and regimental depots were formed to encourage recruits, and a system was started by which recruits after a short period of training were sent back on recruiting duty before being despatched to their regiment. By these means the recruiting of the district was greatly increased, and extended to castes who had hitherto taken no part.

In 1918 a quota of 9,000 was fixed by Government to be provided by the district in the year starting on April 1st.

On the basis of this figure quotas were arranged for each tahsil by giving a proportion of the men of fighting age to be enlisted from each village.

The proportions finally adopted. Were:—

Rupar and Kharar			1in 6
Ambala	•••		1 in 8
Naraingarh and Jagadhi	ri	•••	1in 10
All towns			1in 20

The quotas required were not, however, announced till August and October 1918 and the system coming to a close with the armistice did not have a long trial.

The recruiting efforts of the war resulted in enlisting about 7,400 men from the district. Of these about two-thirds came from the main land-owning tribes, the Sikh' Jats and Sainis heading the list.

CHAPTER III.I.

Education.

Persian schools are not much in vogue; they are only found in the qasadhs, or large They are generally set up in his own house by some individual who wants to teach his children, and employs a teacher on two or three rupees a month; others, who wish to have their educated, too, their boys, and give the teacher sons send from according their two to eight annas month, to means. The a income of the teacher is thus made Rs. 8 or his. 10 month. up to а Boys school at from 5 to 6, some late 10; they read come to as as eight 12 13. Many then or nine years, some as long as or get paying employment of kind, and discard their books. The some parents are the of lenient, and do not insist upon attention the children; some cannot pay the teacher, and the boys are withdrawn. The teachers are men of unfinished They are not examined revious to their appointment, and are many of them ignorant of education. everything but how to read and write. The teacher reads lesson, which the children repeat after him, some few repeat from generally memory. Thev have a repetition day once а week. Thurs day, the forenoon. In the afternoon of that day-they learn poetry, and in the evening cap verses. In some schools one of the boys is employed as an assistant to the master, and hears, every day, the repetition of the previous day's lesson. The course of reading is very low; works on ethics and morals are not read. They are taught to read and write in all the schools, and in some they are taught to cypher. The first attempts at writing tree upon a chalked board, with a pen made from the surpat grass. Then they come to paper doubled twice; a finished penman writes on a thin piece of paper, only supported by his hands. Absence is punished by admonition, pulling the ears, and. caning. If a boy does not come, another is always sent to bring him; every boy is numbered when he comes into school, and when they are dismissed are sent away in the order they came, the first with one pat on the hand, the second with two, and so boy who comes into school, and who is called a phadi, gets the most pats, and these a trifle harder than the rest. Inattention and stupidity are punished as above, and by refusal, of the indulgence of holidays. Boys are expelled for theft and any other serious misconduct. Tutors are respected and looked up to, and the appointment is one much sought after. Fridays are holi days, as are the Akhiri Char Shamba, the last Wednesday of the month Rajab, and other feast days and (teohars) festivals. On the occasion of their festivals the children give small presents of three or four pice to their tutors, calling it *Idi*. Nothing of artisanship is taught by any respectable schoolmaster.

"The *chatsals*, or Hindi schools, are generally held at the house of the *padha* teacher, if not at the chaupal, or other public place. These schools are principally attended by Banias, and the attention of the pupils is confined to accounts. The first thing taught is the pahara, multiplication table. Each table is called a *kotha*, from its similarity to their roof. The master receives one anna from the pupil for each table he learns, up to 10 times. These tables do not stop at 12, as ours do, but they go on to 100 times. After the first ten tables have been mastered, the master gets paid four annas for every additional ten tables taught. Boys generally learn up to forty or fifty times of each table; a few, however, learn up to one hundred. When the multiplication table is learnt, which it generally is in four or five months, the masters get one rupee four annas in advance, and in the month of Bhddon, they visit each house, and are paid four annas in coin, and get cloth worth eight annas from each house. visiting is called *chauk chakara*. They also receive 1 ½ sers of grain from each pupil on Sunday, which day is a holiday. The rudiments of writing are taught on the ground; letters are formed in the dust, with a blunted reed; when the pupils have learnt how to from the letters, a board is given to them, and the tutors then receive a present

of from one rupee to one rupee four annas. When they have com- pelted their education in writing, a present of one or two rupees, or a cow or clothes, are given. Children go at five or six rupees or age. There is no previous examination. They take about two-and-a-haif years to finish the course. The teacher says the lesson, and the cleverest repeat after him. Sometimes the bov says the lesion is called maharani. the others repeat after him. This The. firnt which they they are taught is to praise God, do by repeating writing the words onamassi dhan,' a corruption of the three words. ' Obeisance to God and the ' Auj nama Sidhun,' which mean Punishments are of the same description as in the Persian schools. Boys are expelled in the same way, and for the same reasons; and the tutors are respected and looked up to.

"Pathshala, Sanskrit Schools.—Boys' generally come to these at six or seven years of age, and read 10 years; some less than this; sometimes a Pandit teaches young Brahmans of from 15 to 20 years of age. These latter live by begging in the villages, and give. The teacher the benefit of their services. These learners are called Biddhyaratis They have many holidays—about eight a month—on the days of change of the moon. Chaudas is repetition day. Nothing but Sanskrit is taught.

"Maktabs *for learning Arabic.*—Zamindars who wish that their children should have a finished education send them to the *Muazzina*. At the mosque. These men generally know some portion of the Quran by heart. They teach the youth what they know, though very often neither of them understands the meaning of it. The person who recollects the whole Quran is entitled to the distinguishing name of Hafiz-but it is very often given to those who 'recollect very little. The instruction is not confined to boys; grown men sometimes come to learn it, and little girls. The teachers are paid by cooked food, grain, or clothes. Repetition is generally on Thursdays; sometimes on Mondays and Thursdays. Fridays and other feast days are holidays. Punishments, &c, as above.

"There are only two places where Gurmukhi is taught. The learners give according to their ability. Their education is completed in two or three years."

The distribution of scholars by religion and the occupations of their fathers, as it stood in 1882-83, is shown below: —

CHAPTER. III, L

Education.

Detail.	Boys.	Girls.
Europeans and Eurasians		
Native Christens	17	
Native Christens	3,094	17
Hindus	1,828	42
	397	1
Mussalmans	4	
Sikhs		
Others		
Children of agriculturists	2,960	37
" " non agriculturists	3,180	23

## 122 CHAP. III. -ADMINI STR ATION.

CHAPTER. III, I.

Education.

The distribution of Scholars by religion

The old system is obsolete and has been replaced by well organized schools maintained by Government, by local bodies and private enterprise. The two Inspectors of the division with their Assistants and one District Inspector with his Assistants constitute the controlling and supervising agency. There is one Government High School at Ambala City. The District Board maintains 170 Vernacular Middle and Primary Schools and the municipal bodies and local committees maintain 17 Upper and Lower Middle Schools. As regards private bodies the Arya Samaj maintains 6 schools, local Hindu Societies 22, the Singh Sabha 5, the Islamic Societies 14 and the Christian Missions 3. Besides these the Arya Samaj runs 6 schools for the Chamars and other depressed classes and the Dev Samaj 3 schools of a similar character. All these are boys' schools. For girls there are thirty schools in the district, 13 run by the local bodies, 6 by Christian Missions and the rest by private enterprise.

1- The following statement shows the number of boys of each religion attending school in 1890 and 1919: —

	1890.		1919.	
	Males.	Females.	Males.	Females.
Non-Brahman Hindus Sikhs		30 15	5,986 2,324	609 53
Jains	520 141		137	38
Mussalmans	1,778	95	4,184	363
Christians	139	116	79	158
Other religions (depressed			504	5
Brahmans	V		1,915	123

Number and kinds of school.

- 2. (1) *High Schools*.—In the district there are 10 High Schools for boys with an average attendance of 2,814. They are:—
- (1) Government High School, Ambala- City.
- (ii) Anglo-Sanskrit High School, Ambala City.
- (i i i) Khalsa High School, Ambala City.
- (iv) Mission High School, Ambala City.,
- (v) Muslim High School, Ambala City.
- (vi) Banarsi Das High School, Ambala Cantonment.

123

(vi) Hindu-Muhammadan High School, Ambala Cantonment

CHAPTER.Ш,I

Education.

Number and kiads

of School.

- (viii) Municipal Board High School, Jagadhri.
- (ix) Muncipal Board High School, Rupar.
  - (a) London Baptist Mission High School, Kharar.
- No. (i) is managed by Government, Nos. (viii) and (ix) by municipal committees, No. (vi) by Rai Sahib Lala Banarsi Das and the rest by religious and private bodies.
- (2) Middle Schools.—These have average attendance of 1,782 boys Anglo-Vernacular, (b) and are of two types, (a) Anglo-Vernacular Middle Vernacular. At present there are 4 Schools, viz., (1) Coronation Middle School, Kalka Notified Area, (2) Muslim School, Sadhaura, (3) King George School, Kasauli. (4) Khalsa School. Chamkaur. No. managed by a public body, Nos. 2 and 4 by religious bodies and No. 3 by a local committee. In addition to these there are 13 Anglo-Vernacular Schools up to the 5th Lower Middle standard. There are 7 Vernacular Middle Schools at Mulana, Bilaspur, Naraingarh, Kharar, Manimajra, Morinda and They District Board Schools except which is a Municipal Board School. Besides these, there are at present 5 Lower Middle Schools up to the 6th. Class but their number will soon be raised to about 25.
- (3) *Primary Schools.*—These are 162 distributed as follows over the different taljsils:—

(a) Ambala	 •••	 37
(6) Jagadhri	 	 23
(c) Naraingarh	 	 26
(d) Kharar	 •••	 45
(e) Rupar	 	 31

Total ... 162

The average attendance at these schools last year was 9,531. To several of these well graded Mahajani classes are attached. The language taught in most of the schools is Urdu, but in some Hindi is taught as a second vernacular and in others Hindi is the medium.

- (4) *Industrial Schools.*—These are only two with an average attendance of 95 boys. Both are maintained by Municipal Boards, one at Ambala City and the other at Rupar. They are up to the 5th Class and teach carpentry and drawing.
- (5) Low-caste Schools.—These are 9 in number with an average attendance of 276 boys. They are maintained by the Arya and the Dev Samajes. They teach the 3 R's with Hindi as the medium of instruction.

124 [PUNJAB GAZETTEER:

## CHAP. III.—ADMINISTRATION.

## CHAPTER III, I.

### **Education.**

Number and Kinds of schools.

- (G) *Indigenous Schools.*—These are ten in numbers and teach Hindi and Sanskrit only.
- (7) Elementary Branch Schools.—Forty-four in number, maintained by the High and Middle Schools chiefly as feeders. The Christian Missions also maintain them where a school of a higher standard is not possible.

The Girls' Schools are all Primary Schools, excepting the two Mission Schools in Ambala City.

The following is a comparison with the condition in 1888: —

1888: —				
Kind of School,		Nı	ımber in	Number in
			1888	1920
High			2	10
Anglo-Vernaeular	Middle		5	4
Middle			11	12
Primary			89	162
Industrial				2
Low-caste				9
Indigenous				10
Elementary branch	•••			44
	Total		107	266
	Girls	' Schoo	ols.	
Anglo-Vernacular Mido	lle			2
	SECTIO	NAL SC	CHOOLS.	
	В	oys' Sc	hools.	
High	_		1	6
Anglo-Vernacular Mide	ile		1	15

	Doys Sc.	noois.	
High		1	6
Anglo-Vernacular Middle		1	15
Primary		24	63
	Girls School	ls.	
Anglo-Vernacular Middle			1
Vernacular Middle			1
Primary,			15

History of some of the institution

The Mission High School at Ambala City is the premier institution in the district. It was started in 1839 by the American Presbyterian Mission and had a building of its own erected in 18541 The Municipal Board School at Ambala City was converted into a Government School in 1905. The Anglo-Sanskrit High School was started in 1897 by public

subscription. The Khalsa High School started later the Muslim High School came into existence in 1913. A11 these private schools receive grants-in-aid from the Government. There are two High Schools in Ambala Cantonment. History of some The Hindu-Muhammadan High School was started in 1892 and was managed by a body of Hindus and Muhammadans till 1913 when it was made over to the control of the Cantonment Committee. Rai Bahadur Lala Banarsi Das, banker and millowner, Ambala Cantonment, runs a High School mainly at his own expense. He has recently announced the generous intention of raising it to the status of a The Municipal Board, Rupar, maintains a High School with a grantin-aid from the Government. The London Baptist Mission School at Kharar was started in 1892 and raised to the status of a High School in 1913. special features are an Agricultural and a Tailoring Class and a Co-operative Society for the purchase of books, stationery, etc., for the boys. The Municipal Board, Jagadhri, also maintains a High School with a grant-in-aid from the Government and the District Board. The Kalka Notified Area Committee maintain an Anglo-Vernacular Middle School with help from Government and the East Indian and Kalka-Simla Railway Boards. The Khalsa School, Chamkaur, is managed by a local committee with is some aid from the Chief Khalsa Diwan. The Muslim School, Sadhaura, is maintained by a local Anjuman. It was started in 1915 and receives a grant-in-aid from A Primary School is maintained at Sanawar. It was started by Government. public subscription and receives a grant-in-aid from the Government.

The American Presbyterian Mission maintains a Girls\* School at Ambala City and the Baptist Mission one at Kharar. Rai Bahadur Panna Lai, Rais, runs a *Pathshala* at his own expense in Ambala City. There are Mission Schools for girls at Buria and Jagadhri.

There is the Lawrence Royal Military School at Sanawar. 'It was founded by Sir Henry Lawrence, after whom, it is called, and is exclusively for the benefit of the children of British soldiers; it is maintained by the Government of India. The children number 500—250 boys and 250 girls. The present Principal, the Rev. G. D. Barne, M.A., has organised the school on the house system. The staff is ample and well qualified.

#### SECTION J.—MEDICAL.

There are three charitable hospitals maintained by the District Board in the district; the Municipal Towns of Ambala, 'Jagadhrij Rupar and Sadhaura, each maintain a charitable hospital in their town. The Notified Area of Kalka also maintains a charitable hospital.

CHAPTER II, J.

### Medical

History of some\of the institutions

#### CHAPTER III J.

#### Medical

One dispensary maintained by the Irrigation Department at Dadupur-; also affords charitable medical relief to out-Medical patients. Although, there are no Government or Local Fund Medical institutions devoted to the relief of women and children only, there are several such maintained by other agencies.

Thus in the city of Ambala an out-door dispensary is maintained for women and children by the charity of a private donor, and in Ambala City and Jagadhri Towns hospitals for women and children are maintained by Missionary Agency.

At Kharar some medical work is done by the Baptist "Mission" The Police, Railway and Canal Dispensaries do not call for remark, as they are for the sole use of the departments concerned.

The total expenditure on all Local Fund Medical Institu~ tions for the whole year 1918 was Rs. 36,042.

During that year 141,741 out-door patients and 2,555 indoor patients were treated.

Vaccination is compulsory in Ambala City, Jagadhri Town and Rupar Town.

The district is not more subject to the visitation of epidemic disease than neighbouring districts and is not severely affected by malaria, and there was hardly any plague during 1918; although influenza prevailed as an epidemic in that year there were many districts which suffered much worse.

The Ambala Leper Asylum

This Asylum was founded in 1856. It was built and at .Cantonments, but later aided largely by Government and the Mission to Lepers in India and the Far East. It is situated north-east of the city and north of the Grand Trunk Road. ,The buildings have been enlarged so as to provide accommodation for about eighty patients, although the average attendance is only about fifty, and a small chapel open on all sides was built by the Leper Mission. The objects of the Asylum are not only segregation of poor lepers and the alleviation of their physical sufferings, but their moral and spiritual improvement as well. There is hope that an actual cure for leprosy has been found. During the past year special treatment has been given to 32 lepers by the lady doctor in charge of the Zenana Mission Hospital under the supervision of Sir Leonard Rogers, and in the case of those who have continued to receive injections there is improvement due to both special 'diet and medical treatment. 'An Indian Compounded with special training attends to the medical treatment of the inmates under the honorary supervision of the above named lady .doctor, while another Indian living in the -Asylum compound

looks after the general needs of the inmates under the supervision of a resident missionary. The Civil Surgeon of the is station has general supervision of the Asylum.

CHAPTER III, K.

Under the new scheme the Punjab Government has assumed practically the entire responsibility for the institution and makes a grant of 8 per adult leper per month, the American Presbyterian Mission furnishing free the services of the lady doctor and the Missionary Superintendent.

Miscellaneous

With Government Funds under the supervision of Sir Leonard Rogers the latest treatment for leprosy was begun in March 1919. Of the 32 lepers who began the treatment only 6 persisted, and at the end of a year all G showed some benefit due, *no* doubt, partly to the drug, sodium morrhuate, and partly to a good diet. At present about 26 are under the special treatment. A good Hindu Compounder has been engaged who was given a special training in the treatment of leprosy. He not only gives the hypodermic injections but sees that each patient gets his special diet.

The treatment is supervised by the lady physician in charge of the Philadelphia Hospital (the Zenana Mission Hospital) and great hopes are entertained.that a permanent cure will be effected in time.

# SECTION K.—MISCELLANEOUS.

The Great War broke out on August 4, 1914. At that War work in the time there were only 2,851 men of this district in the Army Ambala District. Of these all but a very small number came from the Rupar and Kharar tahsilis. The assistance of the civil authorities was definitely invoked in 1916 when the District Officers were called upon to furnish 1,500 camel sarwans and 2,000 muleteers for an emergency in Mesopotamia. The Ambala contribution was meagre as 5 sarwans and 22 muleteers enlisted.

War work in the Ambala District

The class system of recruiting which obtained before the War did not answer the purpose. The territorial system was therefore adopted from January 1917. A Divisional Recruiting Officer was appointed to enlist recruits of all classes obtained in the area for which he. was appointed. In August 1917 Captain H. K. Trevaskis, I.C.S., was appointed Assistant Recruiting Officer with powers to enlist on the spot. He arranged weekly visits to Kharar, Chhachhrauli (or Jagadhri) and Sadhaura\* A Special Recruiting Medical Officer was also appointed. These facilities helped recruiting much in areas with a previous tradition. But something more was required to nurse recruits from the new classes. The system of regimental depots was devised. The depots of 1/18th at Abdullapur and of the 36th Sikhs at Chhachhrauli for Sikhs and Hindu Jats proved continuously successful. New recruits made far the best recruiters. They were given a short training and out on recruiting duty before dispatch to their regiments.

CHAPTER II, K.

## Miscellaneous

War work of the district

Following on the announcement that Government expected From the district a quota of 9,000 in the year beginning with April 1st 1918 quotas were fixed for each tahsil and eventually for each town and inhabited village. Owing to various causes there was great delay in working out the quotas and the system did not have a long trial. Recruiting, however, was in full swing when the influenza and the Armistice put an end to it. As many as 7,299 recruits had been enlisted by that time.

About two-thirds of these were provided by the main landowning classes of the district. Sikh Jats did best and the -•\ Sainis came next to them. The Mali's and Hindu Gujars were the worst.

The contributions of the district to the "War Funds were liberal. Fourteen lakhs were invested in the First "War Loan which was announced in 1917. The purchase of cash certificates was .stimulated in villages and about 8 lakhs out of 14 are believed to have been raised in this manner. The Second War Loan was announced in May 1918. The instructions were to obtain no investments from the classes which could enlist in the Army. Investments in the form of cash certificates were discouraged. In spite of these measures the total investments of the Ambala district in the Second "War Loan amounted to Rs. 7,35,556.

Rupees 70,000 were subscribed to the Imperial Indian Relief Fund in the early days of the War and Rs. 12,347 later on in the Punjab Aero plane Fund. Rs. 14,620 were collected to provide articles required by the War Hospitals in Cantonments. Rupees 4,164 were collected towards the Ambala Ladies War Fund, out of which Rs. 1,500 were remitted to Lady O'Dwyer's Comforts Fund and the balance put into the Imperial Relief Fund. Rupees L300 were collected for the Prince of Wales Fund and Rs. 46.745 were received for 'Our Day.'

For details of conspicuous war work done and honors awarded therefore the reader is referred to the printed Ambala District War Record.

Two hundred and nine licenses were issued during the year 1919 for the protection -Arms Licenses of crops and 809 for the purposes of sport or protection of life and property. Of the latter 76 are military licenses held free of charge. Fifty-three holders are exempted from the obligation of obtaining licenses.

Court of Wards.

There are six estates under the Court of Wards. A' brief account of these follows:

Manudli.—It was first taken, under superintendence on 7<sup>th</sup> September 1909 on account of the minority of Sardar Umrao Singh. It was released on 15th November 1918 on the ward's attaining majority, but was re-notified on the same day on account of the ward's incapability to manage his own affairs. In 1909 the estate was indebted to the extent of

Rs. 50,000. The income of the estate amounted to Rs. 92,857 including a jagir of Rs 48,381. The debt has been cleared off and the estate is prosperous. It invested Rs. 75,000 in the War Loans and purchased 19 squares of land in Lyallpur Court of Wards and Montgomery. Rupees 1,74,500 have been advanced to other estates. Sardar Umrao Singh has recently been appointed Assistant Manager to give him some experience.

Kotaha.—The estate came under the Court of Wards on the 1st February 1911 on account of the incapability "and indebtedness of Mir Muhammad Jafar Ali Khan. A detailed account of the family is given elsewhere. The income of the estate amounts to Rs. 37,065 including a jagir of Rs. 12,109. Rupees 23,000 per annum are contributed to the main estate at Bulandshahr towards liquidating debt.

Ripur — The estate was taken up on 19th June 1906 on' account of the incapability of the Rais Rao Balder Singh. Debts amounted to Rs. 1,13,002, out of which Rs. 46,500 remain to be paid off. The annual income of the estate is Rs. 19,180 including a jagir of Rs. 4,154.

Mdnakmdjra.—The estate came under superintendence on '29th February 1912 on account of the minority of the Rais S. Jogindar Singh. The liabilities which amounted to Rs. 6,070 have been cleared off. The annual income of the estate amounts to Rs. 14,416 including a jagir of Rs. 9,982.

*Kandhola.*—The estate was taken up on 6th May 1902 on account of the minority of the Rais S. Bhagwan Singh. The estate had to pay debts amounting to Rs. 13,730. These have been liquidated. The annual income of the estate amounts to Rs. 9,905 including a jagir of Rs. 7,237.

The Deputy Commissioner acts as Registrar and each Tahsildar is a joint sub-registrar for his tahsil. There are also departmental sub-registrars at Ambala City, Jagadhri, Naraingarh and Rupar and honorary sub-registrars at Kharar and Ramgarh. The Cantonment Magistrates of Ambala and Kasauli are also sub-registrars within their respective jurisdictions.

CHAPTER II, K

Miscellaneous

Court of wards

## CHAPTER IV.

# PLACES OF INTEREST

CHAPTER IV
Places of Interest

Ambala

Ambala is situated in the open plain between the Ghaggar, and Tangri Naddis, in a north latitude 30° 21' and east longitude 76° 52' and had a total population, including the City and Cantonment, of 80,131 at the time of the 1911 Census. It was founded during the 14th century and the founder is supposed to he one Amba Raiput, from whom it derives its name, It seams more likely, however, that the name is a corruption of "Ambala," or the mango-village, judging from the number of mango groves that exist in its immediate neighbourhood. The town rose to no importance either in "Imperial or Sikh times. In 1809, when the Cis-Sutlej States came under British protection, the estate of Ambala was held by Day a Kaur, widow of Sardar Gurbakhsh Singh, who had died in 1783. The town had been originally conquered by one Sangat Singh, but was treacherously wrested from him by Gurbakhsh Singh, whom he had entrusted with its guardianship. Dava Kaur was temporarily ejected by Ranjit Singh in 1908, but was restored by General Ochterlony. On her death, which occurred in 1823, the state lapsed to the British Government, and the town was fixed upon as the residence of the Political Agent for the Cis-Sutlej States. In 1843 the present cantonment was established, and in 1849 Ambala became the headquarters of a district and division under the newly formed Punjab Administration.

The City

The City itself is unwalled, and consists of two portions known as the old and new town. The latter has sprung up since the location of the cantonments, and consists of a main street,, straight and about 30 feet wide, which was laid out by Sir George Clarke when Political Agent. In the old town the streets are as usual narrow. dark and tortuous. The principal streets are paved with Kankar, and drained by open side drains. The water-supply has always given trouble. The present supply ^is derived from Handesra on the Tangri .Naddi eight miles from the City. The water is pumped from wells, at Handesra to a reservoir in the City. This supply was opened in 1896. From the first the yield was less than was anticipated, and it has since steadily fallen. As a result the present supply is quite inadequate. Experiments for increasing the supply have been made by laying a horizontal strainer tube under the bed of the Tangri. The results have beer, favourable, and a subsidiary pumping station is to be installed. A drainage system was completed in 1905, under which two sewage farms were constructed outside the City, where the sewage is pumped from tanks on to the fields by oil engines

131

The Municipal Committee consists of 12 elected, 3 ex- *Officio* and 2 nominated members, presided over by the Deputy commissioner.

CHAPTER IV

Places of interest

The City

There has been a considerable increase in schools of recent years. There are now in Ambala City 5 High Schools, 8 Indigenous Schools, Municipal Girls School, and 1 Municipal Industrial School. Ambala is well situated from a commercial point of view. There is a considerable trade in grain; cotton goods, darris and glass are the principal manufactures. Steam-roller Flour Mills were recently erected by Lala Balmukand. Besides a large Civil Hospital there is Behari Lai's Lady Hardinge Female Hospital, a female hospital managed by the American Mission, a Jail Dispensary, a Police Hospital, and a Leper Asylum. The Courts of the Deputy Commissioner and Magistrates are situated near the Railway station; about half a mile to the south's his west of the City, together with the District Offices, Treasury and District Board Office. the south-east of the City lie the Civil Lines, the District Judge's Court, the Police barracks and the jail.

The Cantonment lies four miles to the south-east of the The Cantonments City, and covers an area of 9,930-17 acres. It dates from 1843. It is said that after the abandonment of the Karnal -^ Cantonment in 1841 on account of the prevalence of malaria, the troops were marching to a place near Sirhind which had been selected as the site for the new Cantonment. A halt of two days was made at Ambala and the health of the troops so improved that halt was prolonged, with the result that the malaria altogether disappeared. In consequence of it his it was decided to make the new Cantonment at Ambala.

The Cantonment

The Ambala Brigade, which was previously part of the Lahore Division, rose during the war to the status of an independent brigade under a Major-General. This arrangement ceased after the war and the brigade now comes under, the 16th Division, and is commanded by a Lieutenant-Colonel with a brigade staff. The normal post-war garrison used to consist of—I

1 Battery, Royal Horse Artillery.;

1 Battery, Royal Field Artillery.

1 Ammunition Column.

1 Infantry Brigade Headquarters.

Battalion. British Infantry.

1 Squadron, Royal Air Force.

1 Indian Cavalry Depot.

1 Battalion, Indian Infantry or Pioneers.

3 Mule Corps.

1

The Brigade Headquarters and half the British Infantry go to the hills for the hot weather.

The staff includes a Deputy 'Assistant Director of Supply CHAPTER IV. Places of interest

The Cantonment and Transport and an Assistant Commanding- Royal Engineer, while there is a Garrison Engineer in charge of, buildings and public works of the station. The-Medical Department, including the station hospital which contains 220 beds, is under the control of an Assistant Director of Medical Services. There is a Military Grass Form, which, together with the Indian Cavalry Grass farm, covers a total area of 2,479 acres. There is also a Military Dairy Farm to the west of the Cantonment covering an area of 334 acres, with about 450 cows and buffaloes. The dairy is fitted with the latest machinery and appliances, and has its own electric plant. The Garrison Church is considered one of the finest in the province, and will seat more than 1,000 persons. The Sirhind Club, in the middle of the station, was founded in 1891 and has at present 250 members. There are a number of European shops in the Cantonment, and several good hotels. Near the British Infantry barracks is one of Miss Sande's Soldiers<sup>j</sup> Homes where the men can get good food at reasonable prices, and wholesome recreation. The home is managed on excellent lines, and the efforts of Miss Shepard, the Superintendent, for the welfare of the soldiers are much, appreciated by the men of the Garrison.

> The Cantonment water-supply previous to 1908 was de rived entirely from wells at Kayra on the banks of the Tangri Naddi, about five miles north-east of station. the This supply was installed about fifty years ago. In 1908 a piped supply Bibval, was opened from also on the banks of the Tangri, of Cantonments, the two miles east at cost of about seven lakhs. The latter is now the only supply used for drinking Kayra supply being used only for watering purposes, the mals. roads and gardens. The Kayra supply depends which repair, masonry duct is in constant need of and only; the works reaches portion of the water pumped from its destination. The two sources combined scarcely suffice to supply needs of the Cantonment. as the water level at Bibyal is sinking! the piped supply is precarious.

Rupar

Rupar is situation. on the Sutlej, 45 miles north of Ambala, and has a population of 6,935 (1911). The town is one of considerable antiquity and was formerly known as Rup Nagar. The following legend is told as to its early history. At the time of the early Muhammadan invasions of India a Raja called Rokeshar ruled here, who founded the town and •called it after his son Rup Sen. This Raja was daily supplied with milk by Mussammat Masto, a Gujari of some neighbouring village. One day a fakir called Roshanwali met Masto with the milk and wished to buy it, offering twice the ordinary price. Masto agreed, but the fakir only dipped his finger in' the milk, which then went on to the Raja. Rokeshar on tasting the milk perceived that it had been polluted, and on

hearing the truth from Masto, sent for Roshanwali and had his finger cut off. The fakir in revenge went to his nephew Khalid, ruler of Multan, and asked for help against the Raja of Rupar. Khalid was about to get married, and the date Rupar. for the wedding was fixed. He agreed, however, to cut off his head to him represent the marriage. send his body with Roshanwali to Rupar. This was done, and the expedition was also accompanied by the Princes of Bokhara and Syria. A fierce battle took place. Rokeshar was defeated and became a convert to Islam. Two of his sons refused to accept Islam and went away to the hills. A third son became 'Muhammadan and his descendants are the Sen Rajputs of Rupar. Masto is said to have been turned into stone in consequence of sarcastic remarks about the headless body of Khalid, and a structure identified with her memory still stands in Rupar. Roshanwali is said to have been buried in the Khera Mohalla at Rupar, and Shah Khalid in a village near by called after him. Two big fairs are held in the month of Jeth at Shah Khalid's grave. At the foot of the mound on which his tomb stands there is a deep well with a stone inscription shewing a date of the time of Shah Jahan.

In later years Rupar formed part of the dominions of the Sikh Chief Hari Singh, and in 1792 came to his son Charat Singh. T His estates were confiscated in 1846 in consequence of the part taken by the family in the Sikh War of 1845. It-was at Rupar also that the celebrated conference took place in 1831 between the Governor-General, Lord William Bentick, and the Maharaja Ranjit Singh.

is the headquarters of a sub-division of Ambala the district, and is the site of the headworks of the Sirhind Canal. The Commissioner of the sub-divi Assistant in civil charge and Executive Engineer the Canal Department sion. an of are stationed here. The public buildings are the Assistant  $^{\rm J}$ S the Munsif Court, Commissioner's Court and the tahsil, thana also Municipal office. There is Civil Dispensary and bungalows Veterinary Hospital. The European and canal offices .situated in headworks There are separately the area. are also two inspection bungalows controlled by the Canal while The Department, a third is under construction. munici pal committee consists of nine members, six of whom are elected. There are three Government aided schools, two aided by the municipality. one unaided Anglo-Arya Middle School. and The chief articles oftrade are. Country cloth, silk, locks and iron work, susi, shoes and clay models. There are two corn mills, one of which is also used for ginning cotton.

During the construction of the canal there was a railway between Rupar and Doraha, and the total population of the town in 1875 and 1881 was over 10,000. In 1882 the canal was opened and the railway was taken up in 1884-85. After that the population sank again to about its present level.

CHAPTER IV

Places of interest

Rupar

## CHAP. IV.—PLACES OF INTEREST.

CHAPTER IV.
Places of Interest.
Ruper

Rupar is connected by metalled roads both with Sirhind, on the North-Western Railway, and with Chandigarh, on the East Indian Railway. There is a mail tonga service with Sirhind, and a private motor service has been attempted, but owing to the torrents the permanence of the latter is doubtful. The canal is navigable and is used for the conveyance of passengers and freights between Rupar and Doraha. It is probable that the carrying out of the hydro-electric project near Kiratpur will have considerable effect upon Rupar, and a permanent branch of the North-Western Railway running through the town is proposed. It is also expected that one of the main transmission lines from the power station to Patiala State will pass through Rupar, making available a large supply of ' power at a cheap rate. This will almost inevitably lead to a demand for factory sites in this locality, and Rupar is likely to became an important industrial centre.

These two villages in the neighbourhood of Rupar are of interest in connection with the following Sikh legends about Guru Gobind Singh: —

Kotla Nihang and Chamkaur.

Anandpur in the Hoshiarpur District was the seat of Guru Gobind Singh's power. He was the tenth Guru in the line which began with Guru Nanak. He converted the Sikhs from a tribe of religious devotees into a nation of warriors. His power and influence increased immensely and rapidly, and he became a terror to the neighbouring hill Rajas, who were Staunch Hindus. They made a league with Aurangzeb to annihilate him and laid siege to Anandpur. The Guru Sahib unable to stand the siege and expecting no quarter from his enemies fled from the place. He was pursued but made 'good his escape, He crossed the Sirsa stream and the Sutlej and gallantly fighting his foes. came to Rupar, but the Hindus there refused to give him refuge. He then went to Kotla Nihang, which is close to Rupar, and asked to be shown some (secluded place for sojourn. The Pathans to whom the request was made jestingly pointed to a lime-kiln as the only fit place for him to stay in. Guru Sahib led his horse straight to the kiln, and on his approach the fire miraculously went out. The Khans, hearing of his portent, came and took the Guru Sahib to their house. Here however his pursuers overtook him. Khans were terrified and were about to betray him -when the Guru Sahib remonstrated with them. They listened to him and did not reveal his The Guru Sahib made them certain gifts and left for Chamkaur whereabouts. the next day, unknown to his pursuers.

An enthusiast rediscovered this kiln about the year 1913, but sceptics say that it really dates from the construction of the Sirhind Canal.

A Gurdwara has been built at the place since 1914.

After his flight from Kotla the Guru Sahib came to Chamkaur. The Baja of this place, Bidhi Chand by pjaces of Interest used previously to visit the Guru Sahib at Anandpur and frequently entreated to be ordered to render him some service. Kotla Nihang and Remembering the Raja's words the Guru Sahib on reaching Chamkaur. Chamkaur sent for him. The place where Guru Sahib halted ,was the Raja's garden. A Gurdwara has been built there, now called Dam Dama Sahib, from the Guru's having taken rest there. The Baja came to see the Guru, but met his request for protection very coldly. He said he had only one house in his possession which was occupied by his zenana. The Guru Sahib with his forty followers and two sons there-upon went and forcibly opened the gates of the fortress. It is also said that the Guru Sahib touched the Raja on the back and the latter became stupified and followed him spellbound to the Whether by physical or by spiritual force the Guru Sahib succeeded in fortress. establishing himself in a portion of the fortress. That portion is Gurdwara, now 'dedicated to the Guru Sahib; it is called the Tilak Asthan from the story that the Guru Sahib on his flight from the place marked Sant Singh, a follower, with the Tilak and made him his successor. It is said that the Guru's pursuers, 22 lakhs in number, came up and laid siege to the fortress. The siege lasted for some time, and eventually the Guru Sahib sent his two sons to fight the enemy. Both died heroically, and of the forty Sikhs only three survived. The place where the two sons and the thirty-seven Sikhs died is the site of the biggest Gurdwara in Chamkaur, called the Katlgarh .or Shahid Garh. It is of a mixed style of architecture and is mounted with a dome and minarets in the fashion of Islamic places of worship. The tradition is that it is an imitation of the Guru Sahib's own Samadhi at Haziir Sahib in Hyderabad. It is said that Gurdial Singh, an ancestor of the Singpur family of Jagirdars, visited the Hazir Sahib and was told in a dream to render his devotions at Chamkaur Sahib instead of coming to Haziir Sahib. He brought the design from there, and his son completed the building and constructed the minarets.

The Guru Sahib fled from Chamkaur with only two followers, leaving Sant Singh disguised in his own dress. A Mazhabi Sikh, Jiwan Singh by name, was left in command at' Chamkaur. A fourth Gurdwara called the Shahid Burji is dedicated to him. It is visited by Mazhabi Sikhs only.

Two big fairs are held in Chamkaur, one in the month *Poh* to commemorate the massacre of the two sons, the other on the occasion of the Dosehra. Both are largely attended by pilgrims from far and near.

This is a small hamlet situated in the Siwaliks about 10 miles east of Rupar. It has in it the ruins of an ancient city. 'A number of stone images were discovered *in* a field some forty years ago and are considered to be about 700 years' old.

**CHAPTER IV** 

Places of interest

Kotla Nihang and Chamkaur

Bardar

**CHAPTER IV** The images are of Durga and other minor Hindu deities. This indicates the existence of a Places of Interest temple at that spot. Possibly; the city was submerged in some sudden convulsion or earthquake which prevented the people from saving even the images of their gods.

Bardar

The local tradition is that the place was once ruled by a Rajput Raia of the Dahia tribe. Α force of in vaders of the Ghorewah section of the Raiput tribes came the their outside the from south. They pitched tents village asking and word the Raia for dahi. The Raia took sent to this demand for dahi as an insult. He sent out pitcherfuls of dung overspread with a small quantity of dahi. The strangers who were prepared for a conflict took up the gauntlet, and a battle ensued, ending in the complete victory of the Ghorewah invaders. From that day the loss of this place has become a bye-word among the Dahia Rajputs, and they say, on hearing of the birth of a child in their tribe " what if a child is born. He won't recover Bardar."

There is a small temple here built to the goddess Mansa Devi. It was once largely visited by the Labanas residing near Manimajra. But they *h* longer worship the goddess.

The village is now *owered* by Jats and Grujars. When they came to settle here the place was entirely uninhabited. The Jats are of the Mundi tribe and originally came from near Ludhiana. Coins of the age of Akbar and Muhammad Shah are found now and then, and images have been frequently unearthed, some of which have been deposited in a *Shivala* at Rupar. They are said to be of a Budhistic design.

Siswan

Siswan is situated at the entrance to the Siwaliks on the old Kurali-Simla road. This road was at one time the main entrance to the hills, and in Sikh times Siswan was of considerable importance as a market for opium, charas, wool and other hill products. It also traded with the hills in grain brought from the plains. Its commercial business extended all over the province, and the inhabitants still remember grain carts coming from places as far away as Bhatinda. This prosperity ceased with the construction of the Kalka-Simla Road and the introduction of Government control over opium and charas. The place is now going to ruins and the banias are fast deserting it.

There is a small temple here to Bhairon, gate-keeper of Shivji. It is visited by local Mahajans only, and there is no fair of any importance. There is no tradition as to how the temple came to be built here, but the Siwaliks abound with' monuments to Shivji and his attendants.

Gold is collected in the torrent here, but not in any appreciable quantity.

137 CHA P. IV.—PLACES *OF* INTEREST.

CHAPTER IV. Places of Interest Manimajra Manimijira is situated on the Chandigarh-Rupar Road. 23 miles due north of Ambala. Nothing is known of its history before the Sikh period, though there is a legend that it was founded by Mani Ram, jat, Dhillu, about 400 years ago. But after the death of Zain Khan, Governor of Sirhind, in 176-3 A.D., and the break up of the Imperial power, one Gharib Das a Sikh leader, seized upon 84 villages which his father had held as a revenue officer under the Empire. Manimajra became the capital of the new principality, which was further extended by the seizure of the fortress of Pinjaur. This, however, was afterwards wrested from Manimajra by the Patiala Raja. Gharib Das died in 1783, leaving two sons, Gopal Singh and Parkash Chand. The elder of these did excellent service in 1809, and again in the Gurkha campaign of 1814. He received at his own request, in lieu of other reward, the title of Raja. He died in 1560. The jagir, then worth Rs. 39,000 a year, finally lapsed to Government in 1875 on the death of the late Raja Bhagwan Singh without proper heirs; and the importance of the place has since rapidly declined.

There are various Sikh legends in connection with a Mussammat Raj Kaur, wife of, Ram Rai of the family of Sikh Gurus. Raj Kaur is said to have quarrelled with her husband and to have come to Manimajra from Garhwal Tiri. Gharib Das is said to have owed his power to the fact that his father Ganga. Rani helped Raj Kaur to prop up her house one rainy night, and so won the holy woman's blessing. Gopal Singh, however, son of Gharib Das, fell foul of Mussammat Raj Kaur at the time of building' the fort at Manimajra. Raj Kaur was building a temple at the same time, and the Baja took away her workmen for his fort. Raj Kaur was obliged to abandon her temple but retaliated by pronouncing a curse on all who's should erect a building higher than the present height of the temple. According to the legend it was this curse which caused the extinction of the RBaja's family, as Gopal Singh's fortress was made higher The curse is believed to be still effective, and has caused such' inthan the temple. convenience that the people of Manimajra recently collected a sum of Rs. 1,000 for the purpose of increasing the height of the temple, and so making it safe to build higher houses.

The shrine of Mansa Devi, situated a few miles to the north' of the town, is yearly a centre of attraction to large numbers of worshippers. The shrine formerly was in the Nahan territory.. On one occasion, however, the stream which supplied the pilgrims with water was cut off by some of the hill tribes, and great distress occasioned. At this crisis, Gurbakhsh Singh, Raja of Manimajra, most opportunely dreamed that the goddess appeared to him, and directed him to establish her shrine in his territory. He obeyed the call with alacrity, and was rewarded by the realization of considerable profit from the annual fair. As many as 40,000 people of whom perhaps.

CHAP. IV.—PLACES OF INTEREST.

**CHAPTER IV.** One-half are pilgrims from a distance, are computed to attend ^Pieces of Interest which Places of Interest takes place on the 8th *Chait and* four following days.

Manimajra

The local industries are the manufacture of various articles from bamboo, and cutting mill-stones, of which a large quantity are annually turned out. A small trade also is carried on with the hills in country produce, especially ginger and spices. Manimajra is the centre of the very unhealthy tract known as the Neli, which has been previously mentioned. The town is occupied by cultivators from a number of the worst villages of the tract, who are unable to live on the irlands owing to the deadly climate. A large proportion of these people are afflicted with malarial disease of a very bad type, and the town has in consequence acquired a bad name for sanitation. It is in a miserable, decayed condition, and in spite of the fine crops to be raised in parts of the Neli the strongest inducements will hardly tempt new cultivators to settle in the place.

Pan jaur

Panjaur is a small village in the Patiala territory, about 3 miles south of Kalka and six miles north of Chandigarh. It is famous for the beautiful Mughal Garden situated there.

The garden lies on the Ambala-Simla Road just outside the village *abadi*. It is said to have been planned by a certain Fidal Khan in the reign of the Mughal Emperor Jahangir. Akbar the Great had a long but unsuccessful war with the hill Raja of Bhowana who held sway over the country extending from Rajpura to Solon. The tradition is that the Emperor's siege of 12 years proved abortive. Possibly local patriotism has modified the tradition. We are told that Fidai Khan, the son of Jahangir's wet-nurse, came to settle in this *ilaka* and laid the foundation of the garden. The elaborate design however suggests rather a ruler or Viceroy of the Great Mughal than any mere settler at the mercy of a hostile Raja.

The garden, which is surrounded by a high wall, is about two furlongs in length by one in breadth, and is laid out on a slope running down to the Ghaggar torrent. Advantage is taken of this slope to provide a beautiful example of the terraced gardens of the Mughals. There are six terraces with an artificial stream running down the middle of each and falling in a cascade to the next level, while fountains throw the water. to an increasing height as the lower terraces are reached. The gateway, surmounted by a suite of rooms, gives access to the highest terrace from the Kalka road, and the eye is met by green lawns and bright flower beds, while in the centre the stream, flanked by avenues of tall palms, leads into the white Shish Mahal, a building standing at the far end of the terrace. The lower terraces are laid out on a similar plan; a two-storied building called the Bang Mahal stands at the end of the second terrace. This is used by the Raja as a rest-bouse on his visits to Panjaur. It overlooks the third terrace

AMBALA DISTRICT.]

CHAP. IV.—PLACES OF INTEREST.

139

CHAPTER IV. Places of Interest

Panjaur

at a considerable height and affords a beautiful view of all the lower levels. The fourth terrace contains a tank in the centre of which is a summer house surrounded by fountains.

Tradition ascribes Fidai Khan's flight from Panjaur, to a curious story. He requested the Raja to send his Harem to the garden for an interview with his wives. The Raja sent such of his female servants as had their throats swollen from goitre. The Khan's wives were terrified on hearing that, the climate bred such a disease. Fidai Khan deserted the place. The garden passed to the Raja of Bhiwana and from him to the Raja of Sirmur. The Patiala State bought the garden . and a considerable *ilaka* from Sirmur for Rs. 60,000.

Kalka is a small town situated on the banks of the Sukhna Nadi, just at the point where the torrent emerges from the hills. Its height above sea level is 2,270 feet and its population according to the 1911 census was 5,938.

With the adjoining village of Kurari the town forms an island of British territory surrounded by Patiala State. The area was acquired from the Darbar in 1846 and was included in the Simla district. The town of Kalka as it now stands did not then exist; a site was marked out for a bazar as soon as acquired, and the "tehzamini," a ground rent, which forms one of the main sources of income of the local committee, is a due levied in virtue of the proprietary rights of Government to this site.

In 1899 owing to the reorganisation of the cantonments in." the Simla hills under a Senior Cantonment Magistrate at Kasauli, Kalka, with Kasauli, was transferred from the Simla to the Ambala district.

The town is the terminus of the East Indian Railway (extended in 1891) and the starting point of the Kalka Simla Railway (opened in 1903). It is the most convenient railhead . for the Cantonment Sanitorium of Kasauli with which it is connected by a good bridle-track (9 miles); the cart road route being a good deal longer. The Ambala-Simla High road forms the main street of the town.

Thus situated, Kalka has grown considerably since its foundation and can boast a flourishing trade. The principal products of Simla and the surrounding hills—such as potatoes, ginger, pomegranate, walnuts, pears, apples and Banaksha (a native medicine)—find a sale in its markets, while in return large quantities of wheat, gram, pulses, salt, sugar, vegetable and charcoal are exported to Simla and the surrounding stations. There are many large merchants and commission agents in Kalka who ply a flourishing business and thrive exceedingly.

The proposed branch line of the North-Western Railway 'from Ludhiana is not likely to materialize, but Kalka will in all probability play an important part to the projected Sutlej Hydro-Electric Scheme that is being evolved at Kiratpur on the upper reaches of the river Sutlej.

Kalka

CHAPTER IV. Places of Interest

Kalka

The town is administered by a committee consisting of Places of Interest three of whom (including the President) are *ex-officio*. The Station Master has been vice-President since 1906, while the other two are respectively a prominent Hindu and Muhammadan citizen of Kalka, nominated by Government. Sanitation has lately been improved by the introduction of a good drainage scheme, but the town is very congested, and there is every indication that its area will have to be extended in the near future.

In 1908 Kalka was made the headquarters of a sub-tahsil in the Kharar tahsil of the Ambala district. The Primary School that was opened in the early nineties was raised to the status of an Anglo-Vernacular Middle School in 1914, and is now a very flourishing institution. There are also three dispensaries (two railway and one civil, in connection with which an amalgamation scheme is under consideration)> a Post Office, - Police Station and Civil Rest-House in the town.

A Grass Farm Department was opened in 1908, while a mule and pony corps are as a rule located here. In the hot weather there is a rest camp for troops marching to and from the hills.

Kasauli.

Kasauli is the southernmost of the cantonments in the Simla hills; it lies to the west of the Kalka-Simila Road, and looks out over the Siwaliks to the plains of the Ambala district. It is about nine miles by bridle-path from Kalka and is 6,000 The Cantonment covers an area of 676 acres, and its population feet above sea level. in 1911 was 2.612. It was formed in 1842 after a survey by Colonel Tapp, Political Agent of Subathu. It was this Colonel Tapp who gave its name, Tapp's nose, to the highest point in Kasauli (6,322 feet above sea level). The first troops to occupy the Cantonment-were the 13th Somerset Light Infantry on their return from Afghanistan in Land was granted free by the Rana of Baghat for the forming of the 1843 The church was begun in 1844, but was not completed till 1853. sanitorium. Kasauli had its share in the troubles of 1857, when the Gurkha guard decamped Rs. 26,000. The two most important institutions in Kasauli are the Pasteur Institute and the Research Institute. The Northern Command School of Signalling conducts its courses here; there is also a school of Physical Training for Indian Non-Commissioned Officers, a School of Instruction for British Soldier Clerks, and a Military Food Laboratory. The headquarters of the Ambala Brigade moves to Kasauli each year for the hot weather. The sanctioned normal garrison of British The water-supply is obtained from springs and is pumped to all parts troops is 690. of the station. The Cantonment was transferred from the Simla to the Ambala district in 1899.

Saniwar.

The Lawrence Royal Military School situated at Sana war, a mile or two to the east of Kasauli, was founded by Sir Henry;

### CHAP. IV.-PLACES OF INTEREST.

141

Lawrence, E.C.B., in 1847. It became a Government Institution after the Mutiny of 1857, and it was now affords accommodation for 500 children of both sexes. " The object of the institution is to provide for the orphan and children of soldiers serving" or having served in India an asylum from the debilitating effects of a tropical climate and the demoralizing influence of barrack life, wherein they may obtain the benefits of a bracing climate, a healthy moral atmosphere, and a plain, useful, and, above all, religious education, adapted to fit them for employment suited to their position in life; and with the Divine blessing to make them consistent Christians, and intelligent and useful members of society

Places of Interest Sanawar

CHAPTER IV.

The institution is now under the direct control of the Government of India in the Army Department, and the present Principal is the Rev. G. D. Barrn, O.B.E., M.A. The.Boys' School is under the direction of a headmaster and eight assistant masters with a staff of military instructors. The Girls' School is under a headmistress and nine assistant mistresses. There is also a Training College for European School Masters with twenty students in residence.

Sadbauua.

Sadhaura is a small town situated near the hills, 26 miles east of Ambala, on the Nakti or Sadhaurawal Naddi. The town is one of some antiquity, dating back to the time of Mahmud of Ghazni, but is now of no political importance. It is the scene of a yearly fair at the shrine of a Muhammadan saint named Shah Kumais. This fair takes place on the 10th of *Rabi-ul-Sdni* and four following days; the attendance is estimated at 20,000 persons. There is a thana here and a dispensary. The Municipal Committee consists of nine members, of whom six are elected. Coarse country cloth is manufactured to a considerable extent in the town, and it has a local trade in country produce. The town was once notorious as being the centre of a considerable industry in the manufacture of forged documents. Much of the crime of that class in the district and over a large extent of neighbouring country was believed to have been originated or abetted by residents of Sadhaura. This occupation appears to have declined of late years. There is a large colony of Say ads in the town and neighbouring villages.

The Jamkesar Tank.

The population, which in 1875 was over 11,000, had sunk by 1911 to 7,774. The Jamkesar Tank is in the village of Husaini near IS Naraingarh. Close to it are two temples, one dedicated to Ram Chandar, the hero of the Ramayana, the other to the god Shivaji. The tank is said to mark the spot where the Pandavas of the Mahabarata halted during their flight to the Himalayas. There is a tradition that the gates, of a great city called Karori once stood near this spot, and that Korwa and Bari and Chhit, Kori, in the Naraingarh tahsil, and Pilkhani in the Ambala Tahsil were all once part of the city. Indications of former habitations are sometimes unearthed in the

CHAPTER IV. Places of Interest

The Jamkesar Tank

Jagadhari

neighborhood. -The following tradition is told of the origin of the name Jamkesar. A rich bania, who wanted a wealthy husband for his daughter, sent a number of camels to Karori loaded with *kesar*, or saffron. This was to be sold to any one who could pay the price in coins of one mintage. A wealthy bania of Karori paid the price, as required, and threw all the saffron into the trough, from which the mud for the banks of the tank was being taken. Hence a rose the name Jamkesar. Others connect the name with Yam Ishwar, meaning God's angel of death

Jagadhri is situated 37 miles south-east of Ambala and three miles to the north of the North-Western Railway, and is the headquarters of a tahsil and thana. The municipality is represented by a 3rd class committee of nine members, of whom < six are elected. Jagadhri is a town of some importance. It had a population in 1911 of 12,045. It owes its importance to Rai Singh of Buria, who conquered it in the Sikh times, and encouraged the commercial and manufacturing classes to settle here. It was utterly destroyed by Nadir Shah, but was rebuilt in 1783 by the same Rai Singh. It lapsed to the British. Government in 1829, together with the territory of which it was the capital. The old name of the place was Gang'a Dhari, so called from a store of Ganges water enshrined in the place at its foundation.

The town imports copper and iron from the hills and from Calcutta and Bombay, and considerable manufactures are carried on in these metals. Vessels and tools of various descriptions are exported both, into the North.-Western Provinces and into the Punjab. Jagadhri has also a well-deserved reputation for brass-ware. Ornamental lamps and other forms of brass-ware are exceptionally well made. Borax, brought from tie hills, is here refined and exported to Bengal. Oxide of lead is also manufactured for use by goldsmiths, and in native medicines. "The town earned some notoriety in 1864 from the detection of a long established manufactory of spurious gold coins." The coins were made up to resemble the old Jaipur Mohar of the years 1808 to 1813. They contained rather more alloy than the genuine gold coins, so as to yield a profit of from 12 annas to Re. 1-4-0 on each, coin of a nominal value of Rs. 16. It was found that a regular business had been carried on for ten year, s by a number of persons in the manufacture of these coins. They were sold at Simla and Mussoorie, where gold coins were at the time in great demand owing to the number of servants and men employed on the Tibet road, who preferred gold for its portability, and owing also to the hoarding propensities of the hill Rajas. It was estimated that from 1,000 to 2,000 coins a month were being .turned out. They were manufactured principally from English; sovereigns, and the discovery was put forward prominently in 1864 as pointing to the necessity for a Government gold

Coinage. Murshidabad Mohars were imitated for use in the plains as well as Jaipur coins.

This temple is situated in the Jagadhri tahsil, about two miles north of the village of Kotgarh, where the sacred stream Saraswati issues from the Siwaliks. It is dedicated to the first God, Adhi Narain. The legend is that Brahma found favour, with Vishnu and was told to make any request he pleased. He prayed that Vishnu would continue to dwell in this sacred spot till Brahma had lived a hundred lives, so that he might please the God in every existence. There is also a temple to Shiva here, but it is not so much venerated as the Adhbadri temple. The place is much visited by pilgrims from the surrounding country, and there is a big fair here in the month *Baisdkh*.

Gopal Mochan near Bilaspur, an the Jagadhri tahsil, is Gopal Mochan, famous for a sacred tank of the same name. The legend is that the God Shivji' going to the rescue of Saraswati, who was being pursued by Brahma, struck off the latter's head. A lock of hair was left in Shivji's hand and his body was blackened, for a long time Shivji was unable to cleanse 'himself, till, resting one night in a cow shed, he overheard a conversation between a cow and her calf. The calf said that it was going to Mil its master, <sup>4</sup>^, Brahmin, to avoid being castrated. The cow tried to dissuade it from the sin, but the calf answered that it knew of a tank where it could cleanse itself from the sin of killing a Brahmin. Shivji followed the calf next day and saw it kill its master. The bodies of the cow and calf thereupon were blackened, until they clea, nse themselves by bathing in the Gopal Mochan. Shivji followed their example and Since then the waters of the Gopal Mochan have retained was likewise cleansed. their virtue, and are considered by many to be more efficacious than the waters of the Ganges at Hardwar.

Another sacred tank, the Bin Mochan, is situated close to the Gopal Mochan: a big fair is held in the village in the month of *Katak* 

Damla is on the Jagadhri-Thanesar Road, five miles from Damla\_ Abdullapur Railway Station. The place is now largely in ruins, but appears to have been a flourishing town at one time. The name is said to be an abbreviation of *Ddm Liya*, or bought with a price. The founder is said to have been Syed Hyder Shah, a saint who flourished about five hundred years ago. The legend says that this saint won the gratitude of a Gujar Chief of the neighbourhood by casting evil spirits out of his daughter. In recompense he only wished to be sold the jungle in which his hut was situated. The Chief agreed and the jungle was bought for a handful of coins. The saint happened to- be a friend of some Tarin Pathans from Sirhind, who often halted for the night near- his hut on their way to rHardwar to sell horses. After acquiring the jungle Syed Hyder Shah sent for the Tarins and settled them on the *spot*. TL

## CHAPTER IV.

Places of Interest

Jagadhari

The Adhbadri temple, Kotgarh

Gopal Mochan.

Damla.

Places of Interest Damla

became his devout disciples, and were rewarded with promises of future prosperity. CHAPTER IV. On the death of the saint, a shrine was built over his remains, but, according to his behest, no dome was erected. Later a dome was added, but in a short time it fell down. The Pathans prospered and multiplied. They built forts for themselves and became mercenary soldiers, selling' their services to the highest bidder. Eventually they fell foul of the Sikhs and were worsted, and from that day their fortunes have declined.

> The shrine of the Pir is still venerated, and an annual fair is held. The Pathans are now in poor circumstances. In the early settlements they were too proud to come and lay their claims before the British Settlement Officers, not realising that their swords had lost their market value. Their forts are now in ruins, and the materials are used to mend the roads and canal banks.

Buria

The town of Buria is situated near the west bank of the Jamna Canal, 3 miles to the north of the North-Western Railway. Buria is an ancient town, built in the time of the Emperor Humayun. It was taken by the Sikhs about 1760, and became the headquarters of considerable chiefship; one of those nine which were exempted from the reforms of 1849, and allowed to retain independent jurisdiction - for some time after the reduction of the other chiefs to the position of jagir-dars. Part of the estate has since lapsed, but the remainder is still held as jagir by Sardar Lachhman Singh, the present representative of the family. There is a handsome fort inside the town, the residence of the Sardar. The municipality is represented by committee consisting of (seven members appointed by the Deputy Commissioner, five of whom are non-officials. A considerable manufacture of country cloth is carried on here, but there is no trade of any consequence.

The population, which in 1881 was over 7,000, had sunk by 1911 to 4,272.

Hindu shrines

Outside most villages in the district there is a small square shrine, with minarets at each corner, sacred to Gugga Pir, the snake god. Gugga is venerated more particularly by the lower castes. The legend is that his mother could not conceive till she went to the Sadhus and obtained their benediction. this she conceived with Gugga, but was turned out of the house by her husband. her journey back to her parents' house the oxen drawing the cart were bitten by snakes. Gugga, still in the womb, told his mother to apply *neem* leaves to the bites. so and the oxen recovered. Gugga remained unborn till the thirteenth month, fearing the reproach of being born in the house of his mother's parents. Eventually by appearing to his father in dreams, he induced him to take back his mother. was then born in his father's house, and even from the cradle became famous as a snake killer. He later gained such power over snakes that

# CHAPTER IV.

Places of Interest

Hindu shrines

when the father of his betrothed refused to give him his daughter in marriage, he went to Basang, the king of the snakes, and threatened him and his house with extermination If his betrothed should not be brought to him. Tatig Nag, Basang's sister's son, thereupon consented to carry out Gugga's wishes. He went to Dhup Nagar in Bengal where Sirial, the Pir's betrothed, lived with her father. There he contrived to bite Sirial while she was bathing in a tank.

Sirial neither died nor recovered from the effects of the poison till Tatig Nag, in the shape of a Brahmin, agreed to cure, her on condition she should be married to Gugga. Her father agreed, and Sirial was cured. Her father then fixed the

seventh day for the marriage, so that Gugga should not be able to arrive in time. Gugga, however, arrived in an airship contrived by his Guru, and the wedding took place. Of the death it is said that he quarrelled with some cousins and killed s

them, and that when his mother uttered a curse upon him he disappeared underground. He reappeared to his wife in answer to her prayers, but upon being observed by his mother he again disappeared never to return.

There is a shrine to Sakhi Sarwar on a peak of the lower Siwaliks near Khizri, a few miles from the Jamna Canal head at Tajewala. The shrine is not unlike those of Gugga Pir in structure. Sakhi Sarwar was not a local saint, and little it known of him in the neighbourhood. It is said that a bania from this locality got into trouble while in Bagar in the Hissar district. He vowed to build a shrine to the Bagar Saint, Sakhi Sarwar, on the highest peak in his own neighbourhood if the saint would help him out of his troubles. The help was given and the shrine was built.

A fair is held here on every Thursday in the month of *Sawan*. The worshippers of Sakhi Sarwar are mostly of the lower castes, including even the criminal classes.

Mughal remains

The Mughal garden at Panjaur has already been described. There are the ruins of a Mughal palace called the Rang Mahal near Buria. It is said that the Emperor Jahangir used to halt here on his way to his favourite hunting ground at Kalesar. Buria itself is said to have been the birthplace of Birbal, one of Akbar's ministers. There is also a ruined fort in the possession of the Pathan jagirdars of Khizrabad, in the Jagadhri tahsil, which is said to be of Mughal origin. To the north and south of Ambala the old Badshahi Sarak from Delhi to Lahore can be traced by means of the kos minars. One of these is just outside Ambala City Station, and has been made a protected monument. There are also the foundations of a Mughal Serai at the village of Kot Kachhwa, a few miles south of Ambala Cantonments, with a large masonry tank. The tank is filled up with earth, and its excavation has been proposed as a famine work.